Public Scoping Report Appendix B Scoping Meeting Materials



Table of Contents

Scoping Meeting Agenda

Comment Card

Speaker's Card

Presentations

Overview – United States Department of the Interior, Bureau of Reclamation

Settling Parties – Natural Resources Defense Council and Friant Water Users Authority

Flood Management Coordination – State of California, Department of Water Resources

Poster Boards

Station 1 – Program & Process

Station 2 – Fish Restoration Goal

Station 3 – Water Management Goal

Station 4 – Flood Management

Station 5 – Reach-by-Reach Overview

Table of Contents This page left blank intetionally.



Welcome to the San Joaquin River Restoration Program Public Scoping Meetings!

Thank you for helping with first steps of the Program by attending today's Public Scoping Meeting. Always conducted at the beginning of the environmental review process, Scoping Meetings are held to assist the implementing agencies identify the scope of issues to be addressed and significant issues related to the Program. Scoping Meetings provide the opportunity for YOU to learn about the approaches being considered and provide insights on the environmental process and impacts. We want to hear your comments on impacts, alternatives and environmental issues. Please provide us with information on local conditions, issues, and concerns. Be sure to pick up a Comment Card and return it by Friday, September, 21, 2007.

Agenda

6:00-6:45pm: Overview Presentation

Presenters include Reclamation, Department of Water Resources, Friant Water Users Authority, and the Natural Resources Defense Council. The presentation will describe the purpose of the meeting, provide an overview of the Settlement and Program implementation, and explain the public involvement process.

6:45-8:00pm: "Open House"

Staffed by agency personnel and consultants, visit the various stations to discuss specific aspects of the Program. The following topics are highlighted at the stations:

<u>Station 1 – Program & Process.</u> Topics: Program goals, geographic overview, Program timeline, NEPA/CEQA process, organizational chart with roles and responsibilities, and environmental issues overview.

Station 2 – Fish Restoration Goal. Topics: Settlement provisions, restoration actions and options.

<u>Station 3 – Water Management Goal.</u> Topics: Settlement provisions, water management actions and options, restoration flow guidelines.

<u>Station 4 – Flood Management.</u> Topics: coordinated flood management planning, flood management actions and options.

<u>Station 5 – Reach-by-Reach Overview.</u> Displays: key features, maps and overlays of each reach.

<u>Comment Station.</u> Fill out Comment Cards in person and leave in the box provided. You may also mail, fax or email it back to us **by SEPTEMBER 21, 2007**. Where meeting locations support it, computers are provided for you to input your comments directly onto the Web site (www.restoresjr.com). Ask for help if you need it! (contact information provided on card and Website)


8:00-9:00pm: Public Comment Session

In addition to your written comments, if you wish to make a verbal comment, please fill out a Speaker's Card from the Welcome Table and hand it to the Facilitator. Speakers will be called in the order in which Speaker Cards are submitted with the exception of elected officials, who will be called first.

Once again, thank you for taking time to participate in a public scoping meeting for the San Joaquin River Restoration Program. **Visit our Web site, www.restoresjr.com, to stay informed.**We hope to see you at a future Program activity!

Scoping Meetings

Tulare	Fresno	Los Banos	Sacramento*
Tuesday, August 28	Wednesday, August 29	Thursday, August 30	Monday, September 10
6-9 p.m.	6-9 p.m.	6-9 p.m	1:30 - 4:30 p.m
International Agri-Center Banquet Hall 4450 S. Laspina Street Tulare, CA 93274	Piccadilly Inn, University Ballroom 4961 North Cedar Avenue Fresno, CA 93726	Merced Co. Fairgrounds Germino Room 403 F Street Los Banos, CA 93635	Library Galleria 828 I Street Sacramento, CA 95814 *Agenda will differ for Sacramento Meeting





PUBLIC SCOPING COMMENTS

for the San Joaquin River Restoration Program
Environmental Impact Statement/Environmental Impact Report

Please circle topic your comment relates to:	Written comments can be submitted at the scoping meetings, mailed to the Bureau of Reclamation (mailing address is on the back of this card), faxed 916-978-5114, emailed to mgidding@mp.usbr.gov or provided online at www.restoresjr.com	
Water	by close of business on Friday, September 21, 2007. Thank you.	
Fish	(Please print clearly)	
Property	Name	
Environmental Issues	Organization and Address	
Other		
	Phone () FAX () E-mail	
	Thone () TAX () L-mail	
Comment here:	Date	

All comments become part of the public record.







U.S. Department of the Interior Bureau of Reclamation Mid-Pacific Region 2800 Cottage Way, MP-140 Sacramento, CA 95825

Attn: Ms. Margaret Gidding


Please fold, staple, stamp, and mail



PUBLIC SCOPING SPEAKER CARD

San Joaquin River Restoration Program
Environmental Impact Statement/Environmental Impact Report

Please return Speaker Card to Registration Table.



Name (please provide pronunciation if needed)

Organization (if applicable)

Address

City/State/Zip

Phone Fax E-mail

Date Location

SAN JOAQUIN RIVER RESTORATION PROGRAM



www.restoresjr.com

PUBLIC SCOPING SPEAKER CARD


PLEASE PRINT LEGIBLY

San Joaquin River Restoration Program
Environmental Impact Statement/Environmental Impact Report

Please return Speaker Card to Registration Table.

Name (please provide pronunciation if needed)			
Organization (if applicable)			
Address			
City/State/Zip			
Phone	Fax	E-mail	
Date		Location	

PLEASE PRINT LEGIBLY





Public Scoping Meetings

August-September 2007



Agenda

- Welcome and Introductions
- Program Overview and History
 - Implementing Agencies: Jason Phillips, Reclamation
 - Settling Parties: Monty Schmidt, NRDC and Ron Jacobsma, Friant Water Users Authority
 - Flood Management Coordination: Paula Landis, DWR
- Open House
 - Visit Stations and Talk with the Program Team
- Public Comment Forum
 - Oral Comments



Purpose of Scoping

Gather public comments, insights and local information for the environmental document

Please provide written comments!



Purpose of Scoping Meeting

PUBLIC

Provide comments on:

- Options
- Alternatives
- Environmental issues
- Local conditions, issues and concerns

AGENCIES

Describe:

- Settlement and program implementation
- Alternatives
 development and
 environmental review
 process
- Public involvement process



Meeting Guidelines

Ensure Everyone's Participation

Structured to give everyone an opportunity to participate

Respect

- Listen carefully to other participants
- Place cell phones, pagers, etc., on vibrate or silent mode

Honor Time Limits

Please keep comments concise so everyone has an opportunity to speak

Identify Yourself

State your name and organization or community

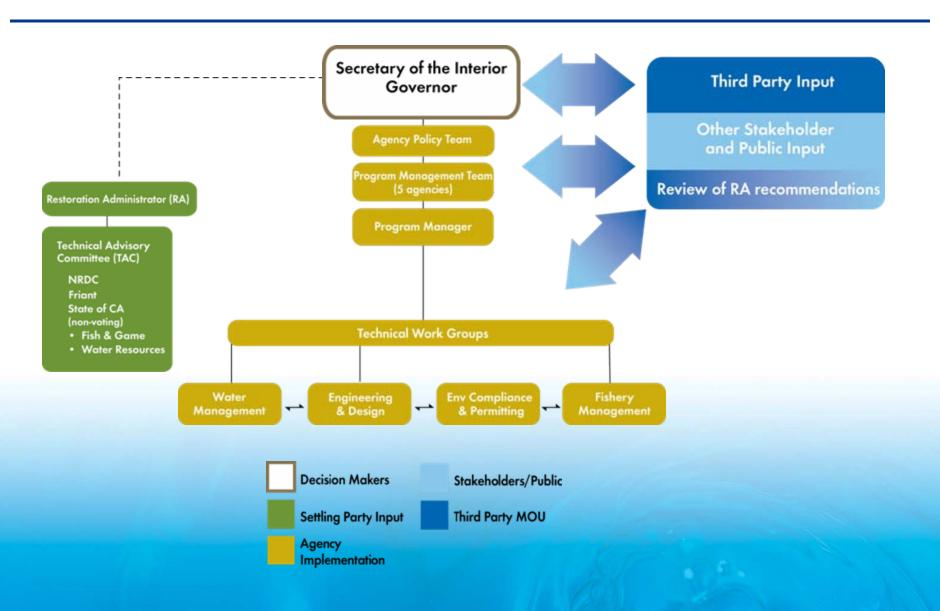


Settlement Implementation

1988	Lawsuit filed challenging the Bureau of Reclamation's renewal of the long-term water service contracts between the United States and the Central Valley Project, Friant Division contractors
1992	Congress directs Interior as part of CVPIA to develop comprehensive plan to restore the San Joaquin River
1998	Ninth Circuit Court of Appeals sends the issue of the applicability of Section 5937 of the California Fish and Game Code to the operation of Friant Dam to the District Court
1998-2003	Friant and NRDC engage in settlement negotiations
2003	First round of settlement discussions end. Plaintiffs filed seventh amended complaint
2004	Judge rules that Reclamation violated Section 5937 of the Fish and Game Code
2005-2006	Settlement discussions are reinitiated
2006	Settlement reached with two main goals: • Restoration Goal • Water Management Goal



Program Structure





Proposed Program Funding

Water User/Federal Funding	Lifetime	Annual
CVPIA Friant Surcharge		≈ \$8 M/year
Friant Capital Repayment		≈ \$9 M/year
CVPIA Restoration Funds		up to \$2 M/year
Federal Appropriation	up to \$250 M	
State Bonds (2006)		
Proposition 84	\$100 M	
Proposition 1e	\$100 M	



Program Implementation Process

PROGRAM MILESTONES

2007

- Complete Final Program Management Plan
- Publish Notice of Intent and Notice of Preparation
- Appoint Restoration Administrator
- Hold Public Scoping Meetings and Issue Public Scoping Report
- Issue Draft Alternatives Report

2008

- Develop Draft Program Environmental Documents
- Issue Stage 1 Program Alternatives Report

2009

 Complete Program Environmental Impact Statement/Environmental Impact Report (PEIS/R)

STAGE 1

Stage 1 focuses on program-level planning and environmental review. It will include the identification of significant data needs that will be completed in Stage 2.

Stage 2 will include: the start of implementation of high priority river salmon; and projects to meet water management goal.

STAGE 2

interim restoration flows; detailed site-specific environmental review: improvements: reintroduction of

STAGE 3

During Stage 3, the full restoration flows will be initiated along with a long-term monitoring program to measure the performance of implementation.

2009

Initiate Interim Restoration Flows

2012

Reintroduce Salmon

2013

Complete Phase 1 River Channel Improvements

2014

- Initiate Full Restoration Flows

2016

- Complete Phase 2 River Channel Improvements

Complete All Improvements



Program Document

Program Environmental Impact Statement/ Environmental Impact Report (PEIS/R)

- Evaluate a range of alternatives to achieve Settlement goals
- Analyze and identify program-wide impacts
- Provide basis for site-specific environmental documents
- Support decision-making
- Focus on system-wide impacts beyond the Program Area

Environmental Compliance for Site-Specific Projects(As Needed)

- Developed before implementing actions
- Focus on site-specific impacts
- In tandem with or subsequent to the PEIS/R
- Using information and decisions developed in the PEIS/R
- Additional public involvement activities and comment periods



Public Comments

- The implementing agencies want to hear your comments:
 - What environmental issues and impacts should be evaluated in the environmental review?
 - What local knowledge or information can you provide to assist in the environmental review?
 - What options and alternatives should be considered and evaluated?
 - Fish Restoration (physical changes, flows, etc.)
 - Water Management (water recovery, recirculation, etc.)
 - Flood Management (protection of land uses and natural resources)
 - Other Options?
 - When and how would you like to be informed about and involved in the Program?



Commenting Process

WHEN:

Comments due by Friday, September 21, 2007

HOW:

Comment today at the Scoping Meeting

Comment online: www.restoreSJR.com

Mail comments: Margaret Gidding

Bureau of Reclamation Mid-Pacific Region

2800 Cottage Way, MP-140

Sacramento, CA 95825

Fax comments: (916) 978-5114

Karen Dulik, Senior Environmental Scientist

California Department of Water Resources

San Joaquin District 3374 E. Shields Ave. Fresno, California 93726

WHAT HAPPENS TO COMMENTS?

Comments will be compiled and addressed in a Scoping Document, provided to interested parties and placed on the Program's website www.restoresjr.com



Stations and Commenting

Station 1: Program & Process

Program, goals, process, timeline, environmental issues, and more

Station 4: Flood Management

Coordination between state flood management program and SJRRP

Station 5: Reach-by-Reach Considerations

Key features depicted in each reach, provide your local knowledge

Station 2: Fish Restoration

Fish reintroduction provisions in the Settlement, new flows, and restoration actions

Station 3: Water Management

Water management provisions in the Settlement, actions, and options

Comment Station:

Provide comments on options/alternatives, environmental issues/impacts, local information, and planning process and public involvement



Ground Rules for Oral Comments


- Any person wishing to make a comment will have an opportunity to do so (3 minutes per person)
- If you'd like to comment, please fill out a speaker's card and hand it to the facilitator
- Please limit comments to matters relating to the San Joaquin River Restoration program
- All comments will be considered equally and recorded by a note-taker.
- Please do not interrupt other people
- Please introduce yourself and tell us your organization, if applicable, before making a comment



For More Information

www.restoresjr.com

Learn more about the SJRRP
Sign up to receive more information
Provide comments



San Joaquin River Restoration Program Public Scoping Meetings

Monty Schmitt

Ron Jacobsma

San Joaquin River Project Manager

General Manager

Natural Resources Defense Council

Friant Water Users Authority

Settlement Agreement

CONFIDENTIAL SETTLEMENT DOCUMENT — DRAFT OF June 8, 2006

- Restoration Goal
- Water Management Goal
- Timeline
- Funding
- Legislation

HAMILTON CANDEE, CAL. BAR NO. 111376 JARED W. HUFFMAN, CAL. BAR NO. 148669 KATHERINE S. POOLE, CAL. BAR NO. 195010 MICHAEL E. WALL, CAL. BAR NO. 170238 NATURAL RESOURCES DEFENSE COUNCIL 111 Sutter Street, 20th Floor San Francisco, California 94104 Telephone: (415) 777-0220 Attorneys for Plaintiffs NRDC, et al. 11 SHEPPARD, MULLIN, RICHTER & HAMPTON LLP A Limited Liability Partnership Including Professional Corporations PHILIP F. ATKINS-PATTENSON, CAL. BAR NO. 94901 Four Embarcadero Center, 17th Floor San Francisco, California 94111-4106 13 14 17 Telephone: (415) 434-9100 Facsimile: (415) 434-3947 Attorneys for Plaintiffs 18 19 20 21 22 23 24 25 26 27 28 29 [Names of Additional Counsel Appear On Signature Page] Confidential Settlement Document Mark of 06-8-06 Draft UNITED STATES DISTRICT COURT 30 EASTERN DISTRICT OF CALIFORNIA 31 32 33 34) CIV NO. S-88-1658-_KK/GGH NATURAL RESOURCES DEFENSE 35 COUNCIL, et al., 36 STIPULATION OF SETTLEMENT 37 38 Plaintiffs, 39 40 41 42 KIRK RODGERS, as Regional Director of the UNITED STATES BUREAU OF RECLAMATION, et al., 45 46 47 Defendants.

The Restoration Goal

Reintroduce Salmon

- Spring and fall run chinook salmon
- Establish naturally reproducing and self- sustaining populations

Restore flows

- From Friant Dam to the confluence of the Merced River
- Obligation to protect flows all the way to the Delta

Channel improvements

- Flow conveyance
- Fish passage and habitat





Restoration Actions

- 1. Gravel pits in Reach 1
- 2. Bifurcation Structure
- 3. Increase Reach 2B Capacity
- 4. Mendota Pool Bypass Channel
- 5. Arroyo Canal Fish Screen
- 6. Sack Dam Fish Passage
- 7. Reach 4b Flow Strategy
- 8. Sand Slough Control Structure
- 9. Mud & Salt Slough Barriers
- 10. Additional Improvements



Benefits of Settlement

- Ends litigation and begins restoration
- Enables a cooperative partnership
 - Five Agencies
 - Funding
- Other Benefits
 - Educational opportunities
 - Recreational opportunities
 - Water quality
 - Flood control
 - Habitat / National Wildlife Refuges







Friant Division Service Area and Contractors

Service Area

Merced Co Madera Co <u>Fresno Co</u> Tulare Co Kern Co

Ag Water Contractors

Ivanhoe I.D.

Kern-Tulare W.D.

Lewis Creek W.D.

Lindsay-Strathmore I.D.

Lower Tule River I.D.

Lindmore I.D.

Madera I.D.

Pixley I.D.

City of Fresno

City of Orange

City of Lindsay

Madera County

Fresno Co. WWD #18

Orange Cove I.D.

Alpaugh I.D.

Arvin-Edison W.S.D.

Atwell Island W.D.

Chowchilla W.D.

Delano-Earlimart I.D.

2010110 2011111011

Exeter I.D.

Fresno I.D.

Garfield W.D.

Hills Valley I.D.

International W.D.

Porterville I.D.

Rag Gulch W.D. M&I Contractors

Cove

Saucelito I.D.

Shafter-Wasco I.D.

Southern San Joaquin M.U.D.

Stone Corral I.D.

Tea Pot Dome W.D.

Tama Dalla I D

Terra Bella I.D.

Tulare I.D.

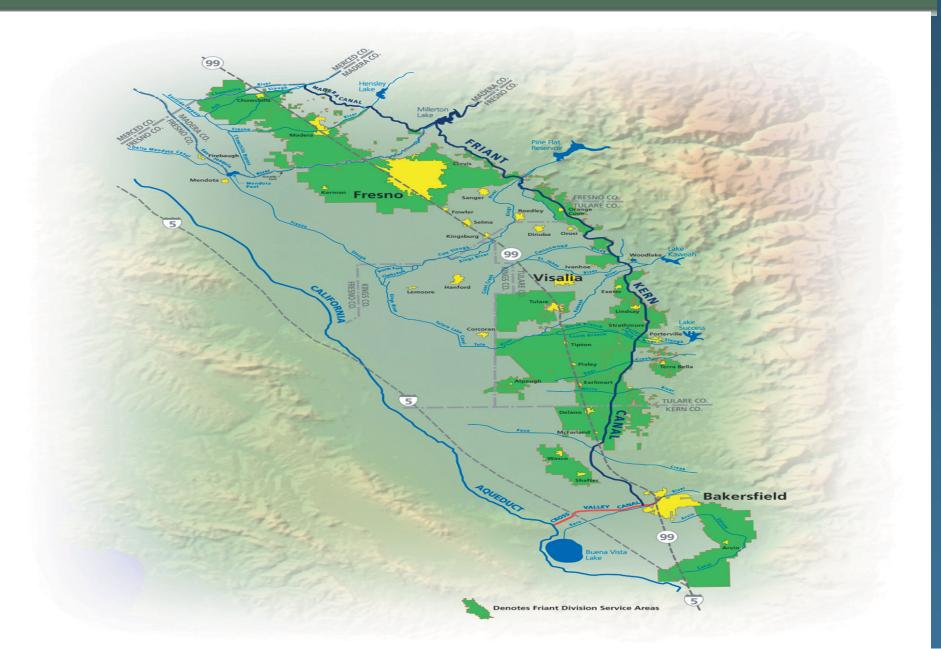


Water Management Goal Equal Goal of the Settlement

The Secretary is required to:

- Develop and implement a plan for recirculation, recapture, reuse, exchange or transfer of Restoration Flows to mitigate impacts to Friant Districts; and
- Implement a Recovered Water Account that will make wet year water available at reduced prices

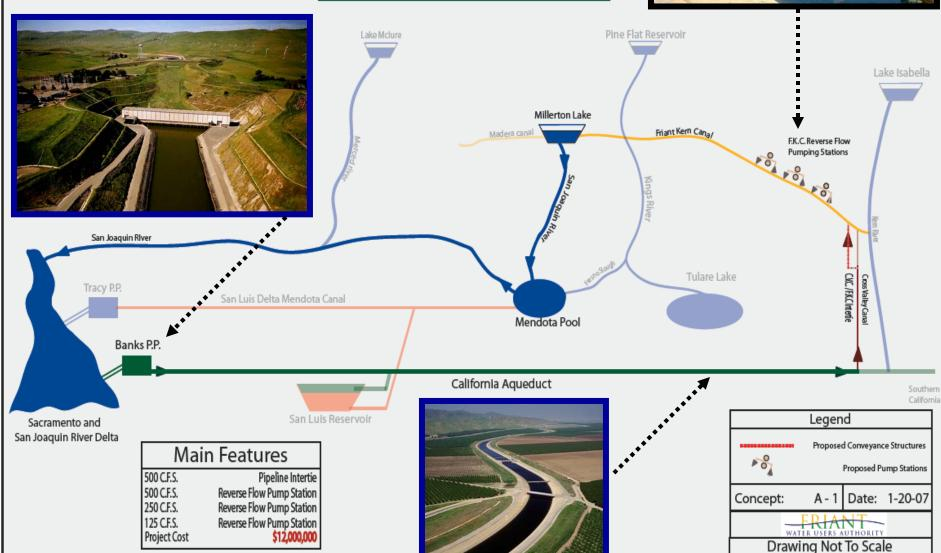
Friant Division Service Area



Friant Division

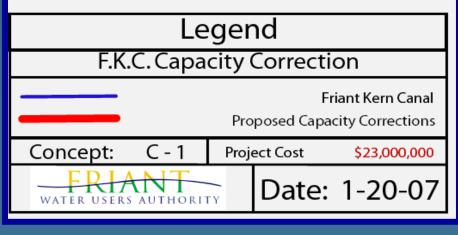
Delta Recirculation concept Via Cross Valley Canal Intertie











For More Information

Monty Schmitt

Natural Resources Defense Council

111 Sutter St., 20th Floor San Francisco, CA 94104 (415) 875-6100

Email: mschmitt@nrdc.org


Ron Jacobsma

Friant Water Authority

854 N. Harvard Ave Lindsay, CA 93247

(559) 562-6305

Email: rjacobsma@friantwater.org



San Joaquin River Restoration Program and Flood Management Coordination

PEIS/EIR Public Scoping Meetings
August/September 2007
Paula J. Landis, PE
Chief, San Joaquin District
California Department of Water Resources



SJRRP Flood Management Areas

