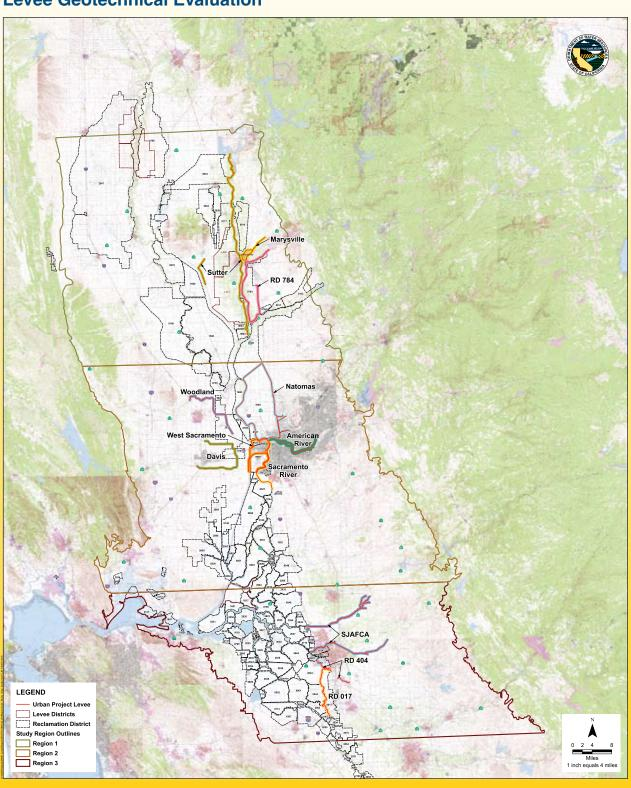



Flood Management

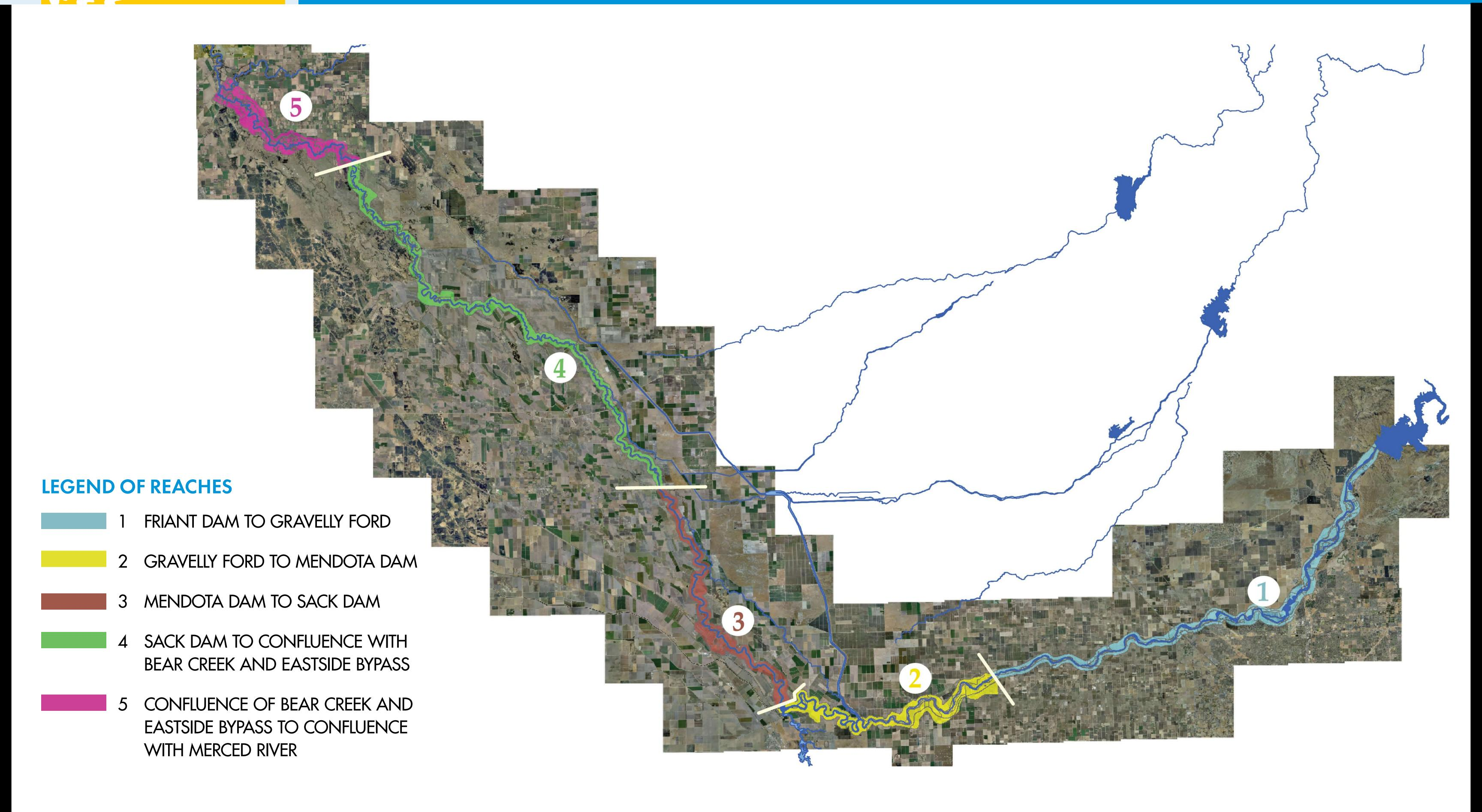
California Department of Water Resources Levee Geotechnical Evaluation





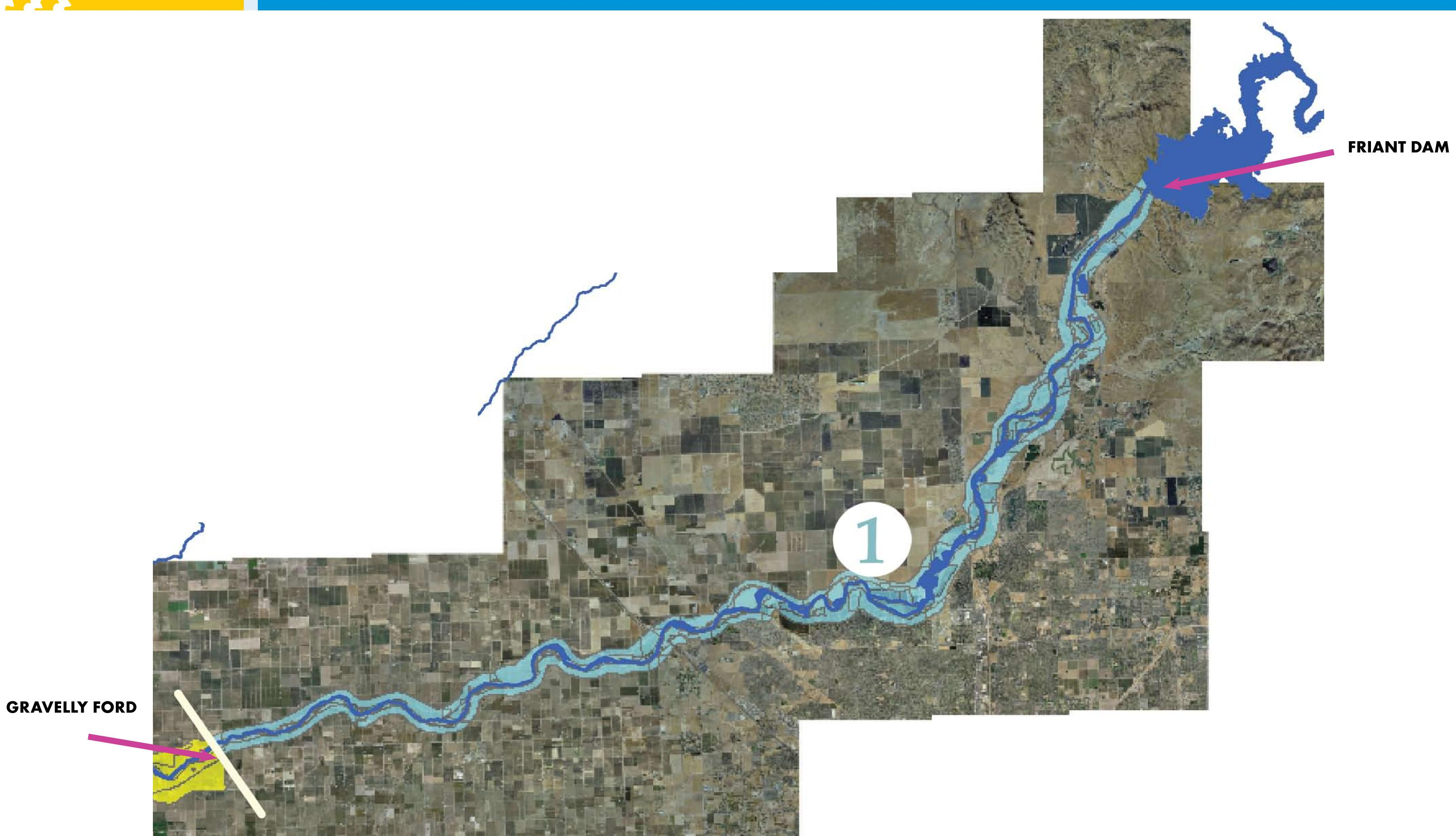


San Joaquin Program Area





Reach 1: Friant Dam to Gravelly Ford

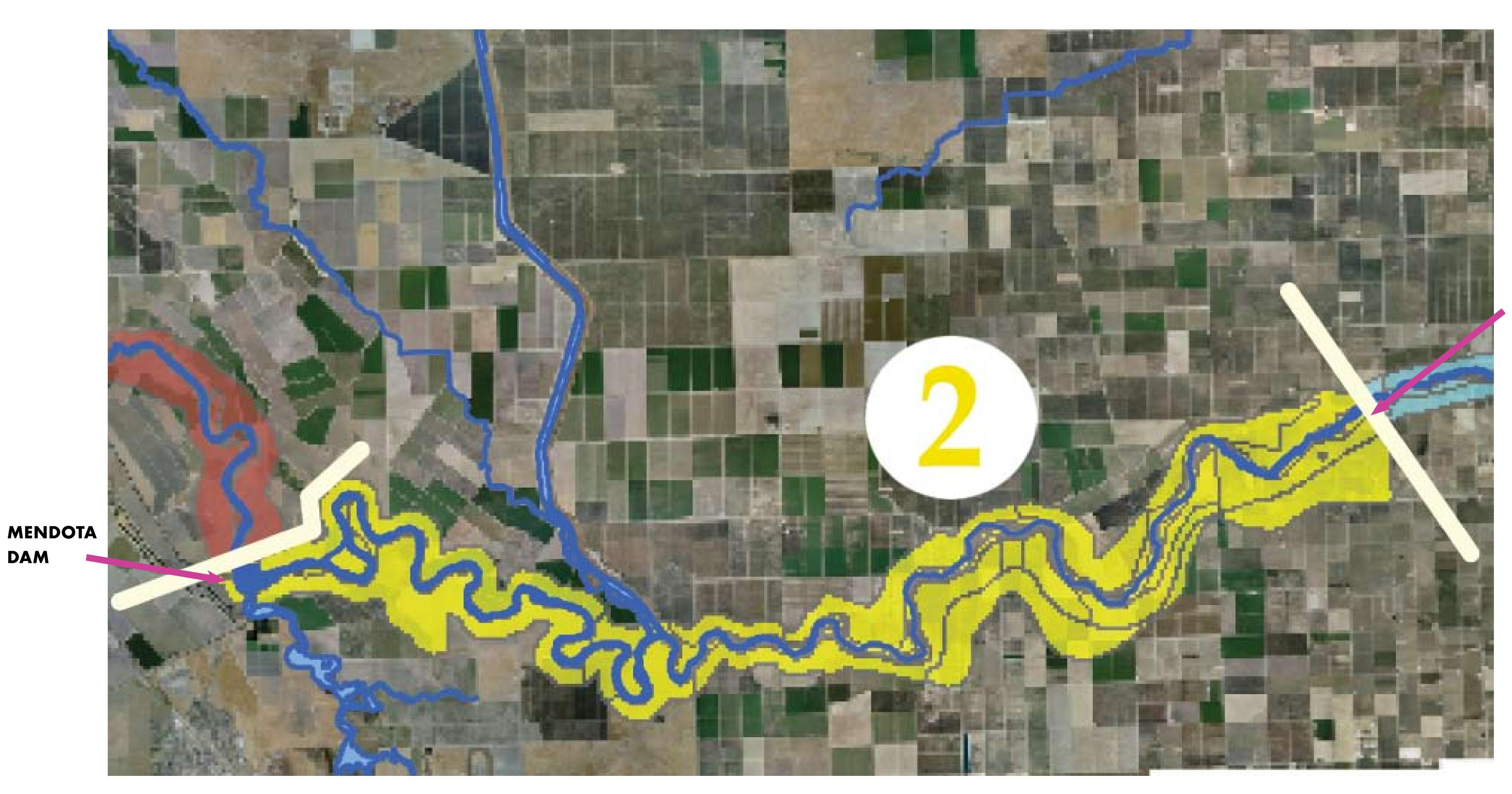




DAM

STATION 5

Reach 2: Gravelly Ford to Mendota Dam

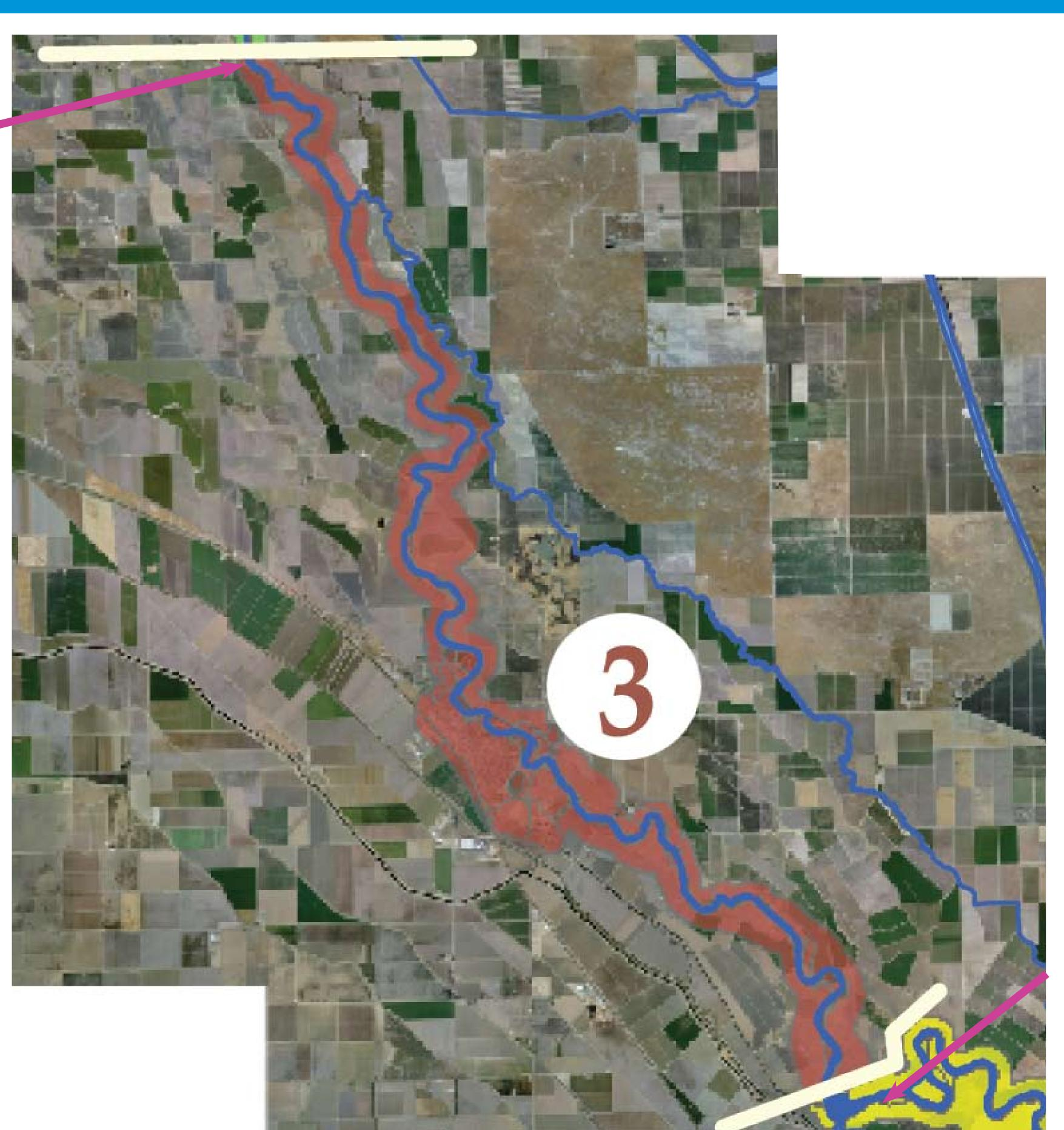


GRAVELLY FORD



Reach 3: Mendota Dam to Sack Dam

SACK DAM

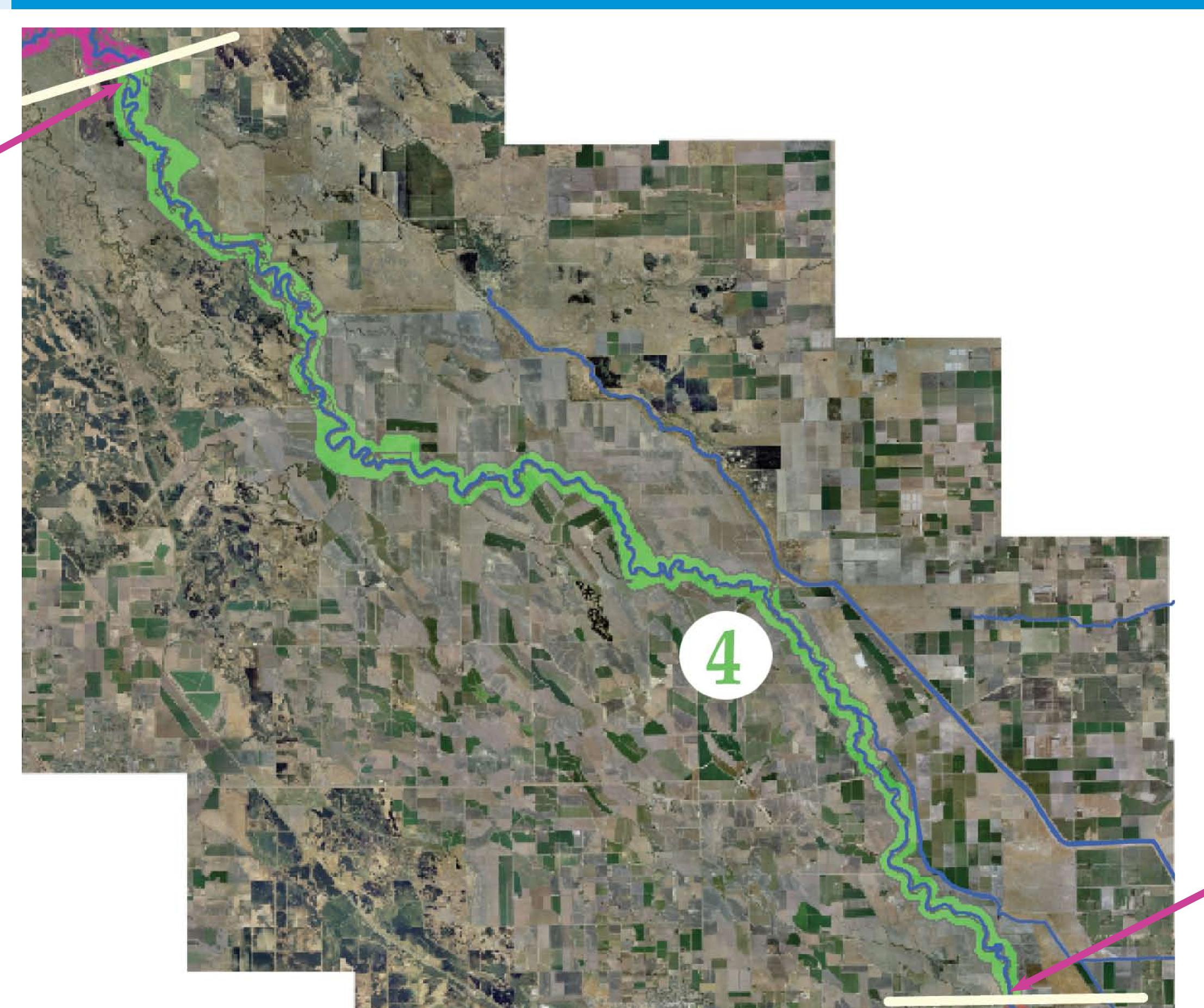


MENDOTA DAM



Reach 4: Sack Dam to Confluence with Bear Creek and Eastside Bypass

CONFLUENCE WITH BEAR
CREEK AND EASTSIDE BYPASS

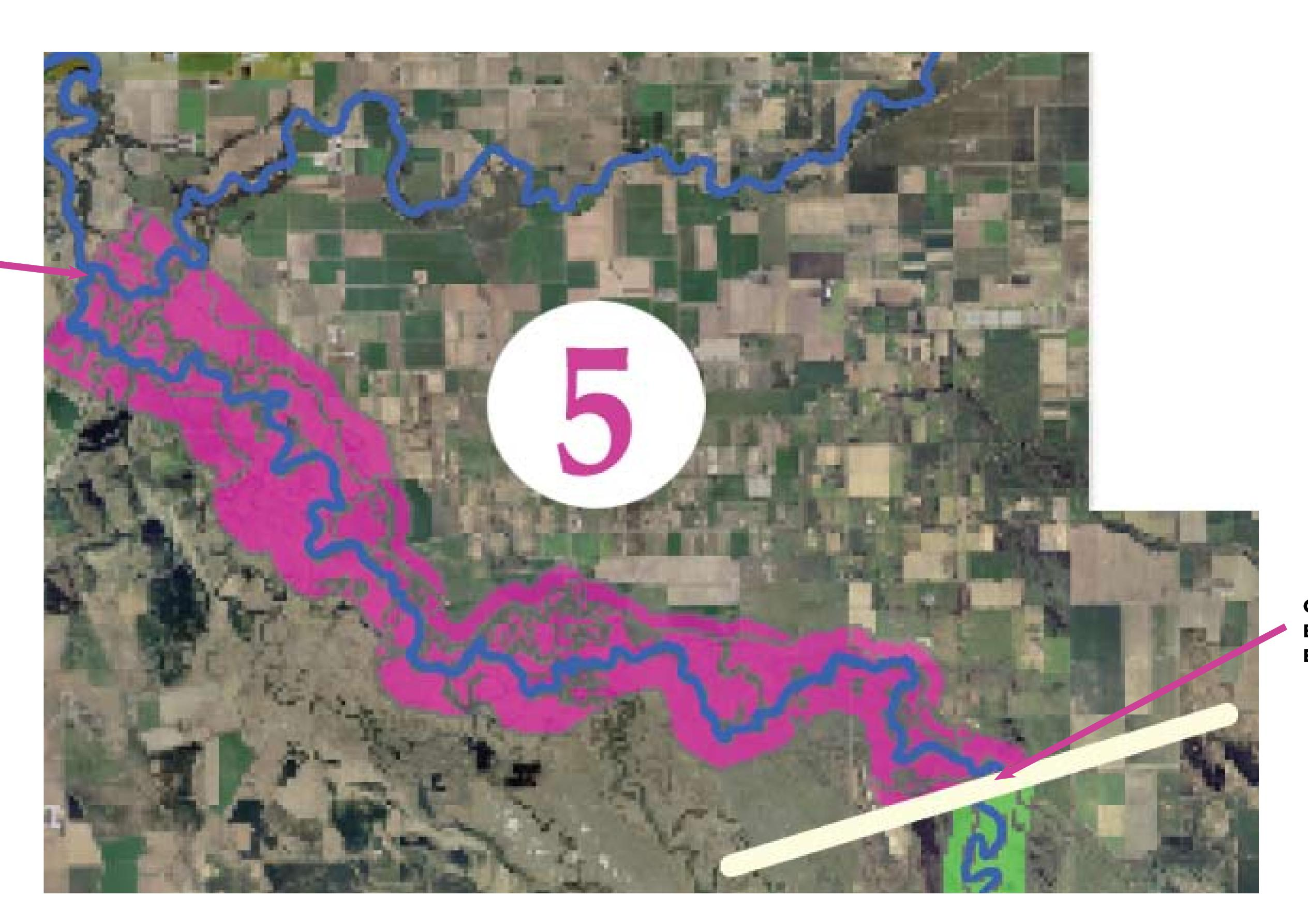


SACK DAM



Reach 5: Confluence of Bear Creek and Eastside Bypass to Confluence with Merced

CONFLUENCE WITH MERCED



CONFLUENCE OF BEAR CREEK AND EASTSIDE BYPASS