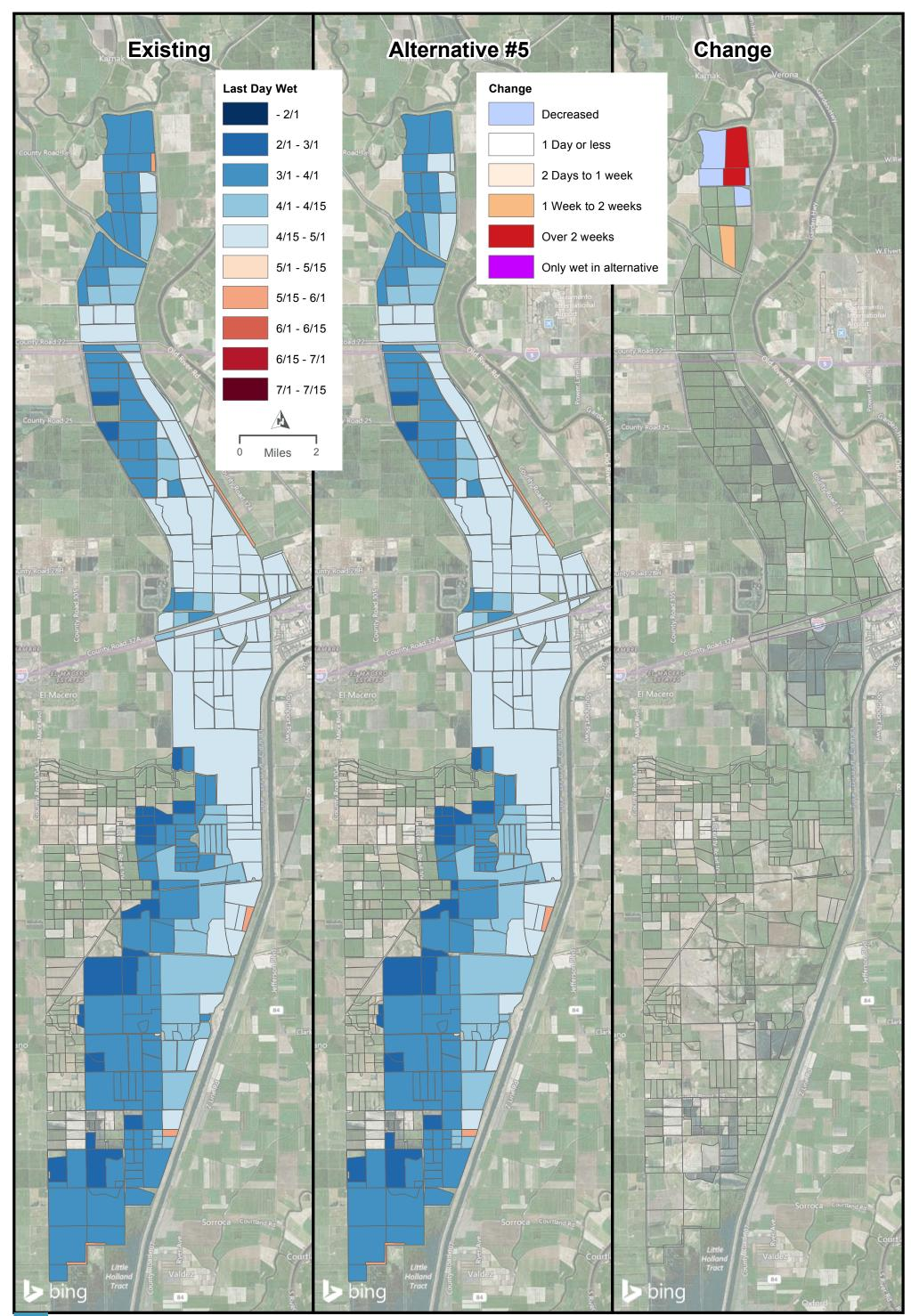


LAST DAY WET (LDW) FOR ALTERNATIVE #5 1998

FIGURE 75



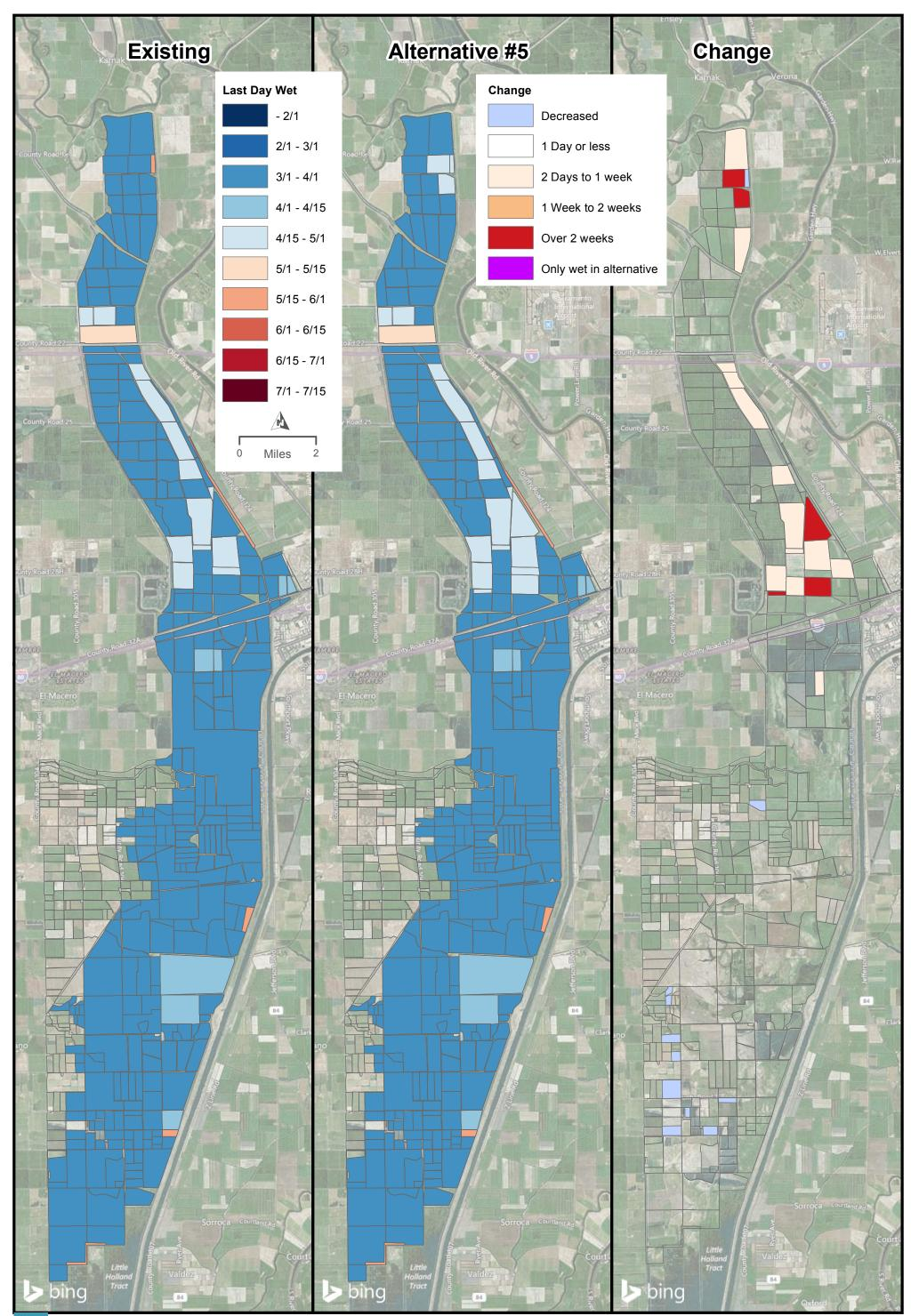




LAST DAY WET (LDW) FOR ALTERNATIVE #5 1999

FIGURE 76

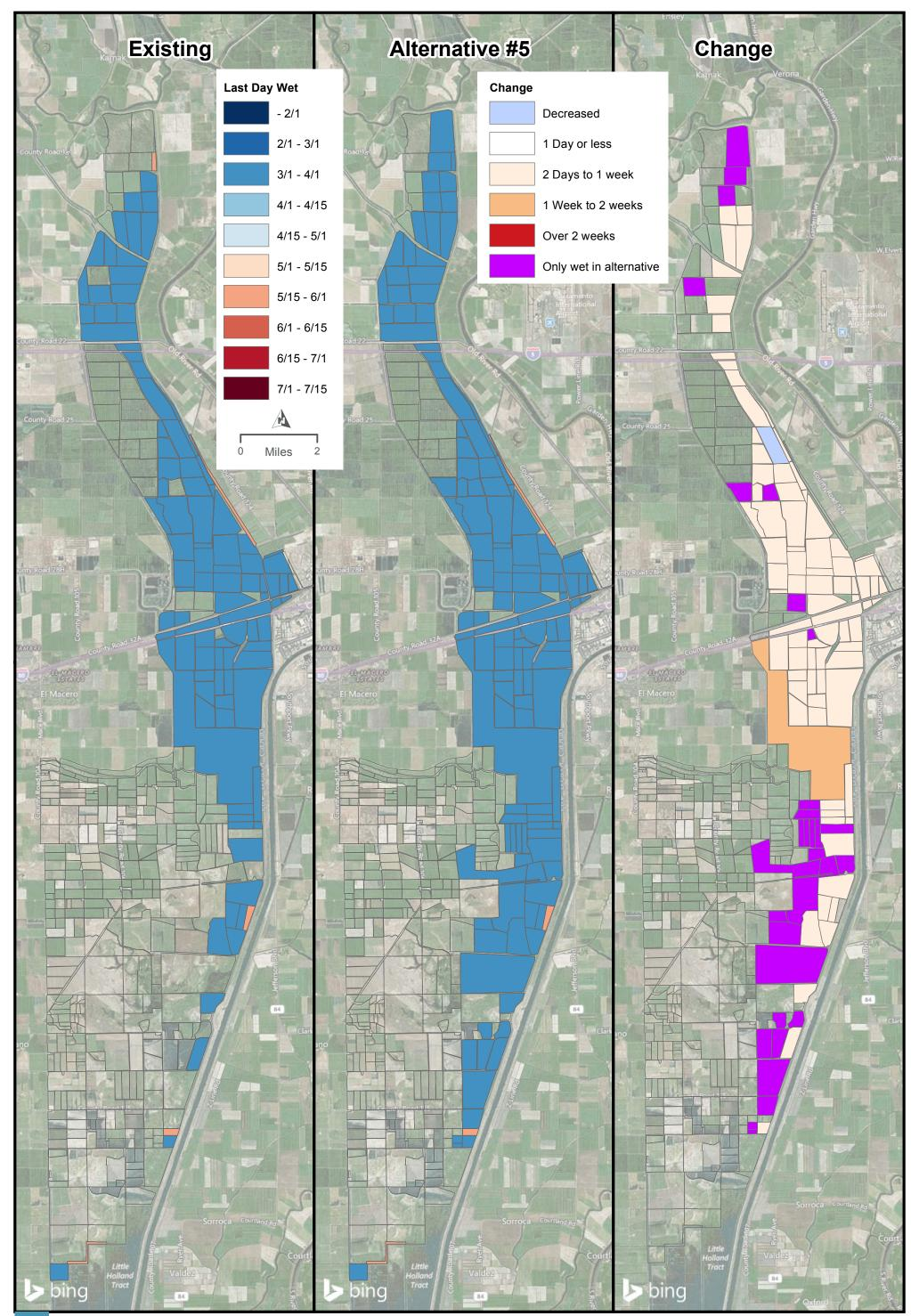




LAST DAY WET (LDW) FOR ALTERNATIVE #5 2000

FIGURE 77

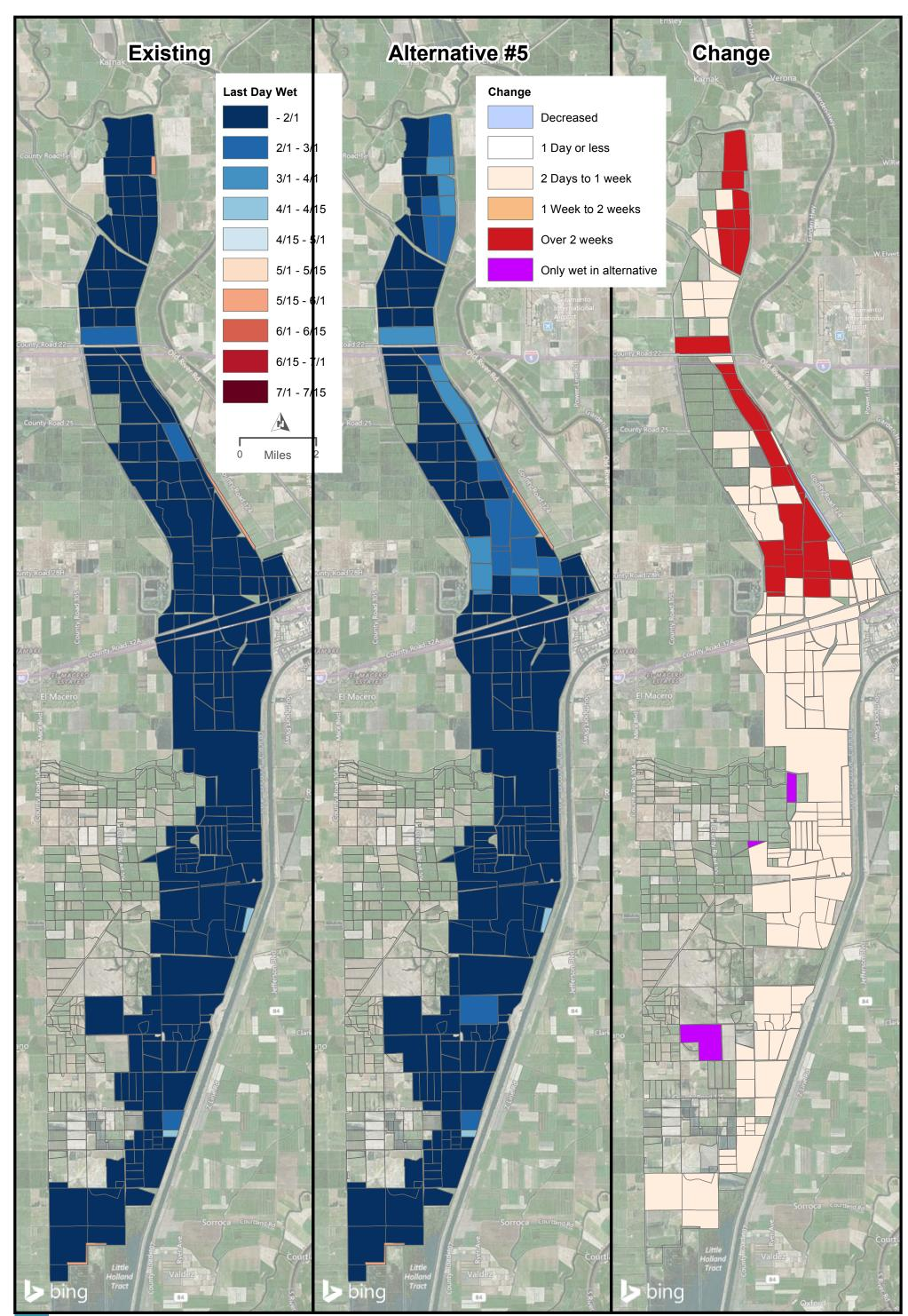




LAST DAY WET (LDW) FOR ALTERNATIVE #5 2001

FIGURE 78

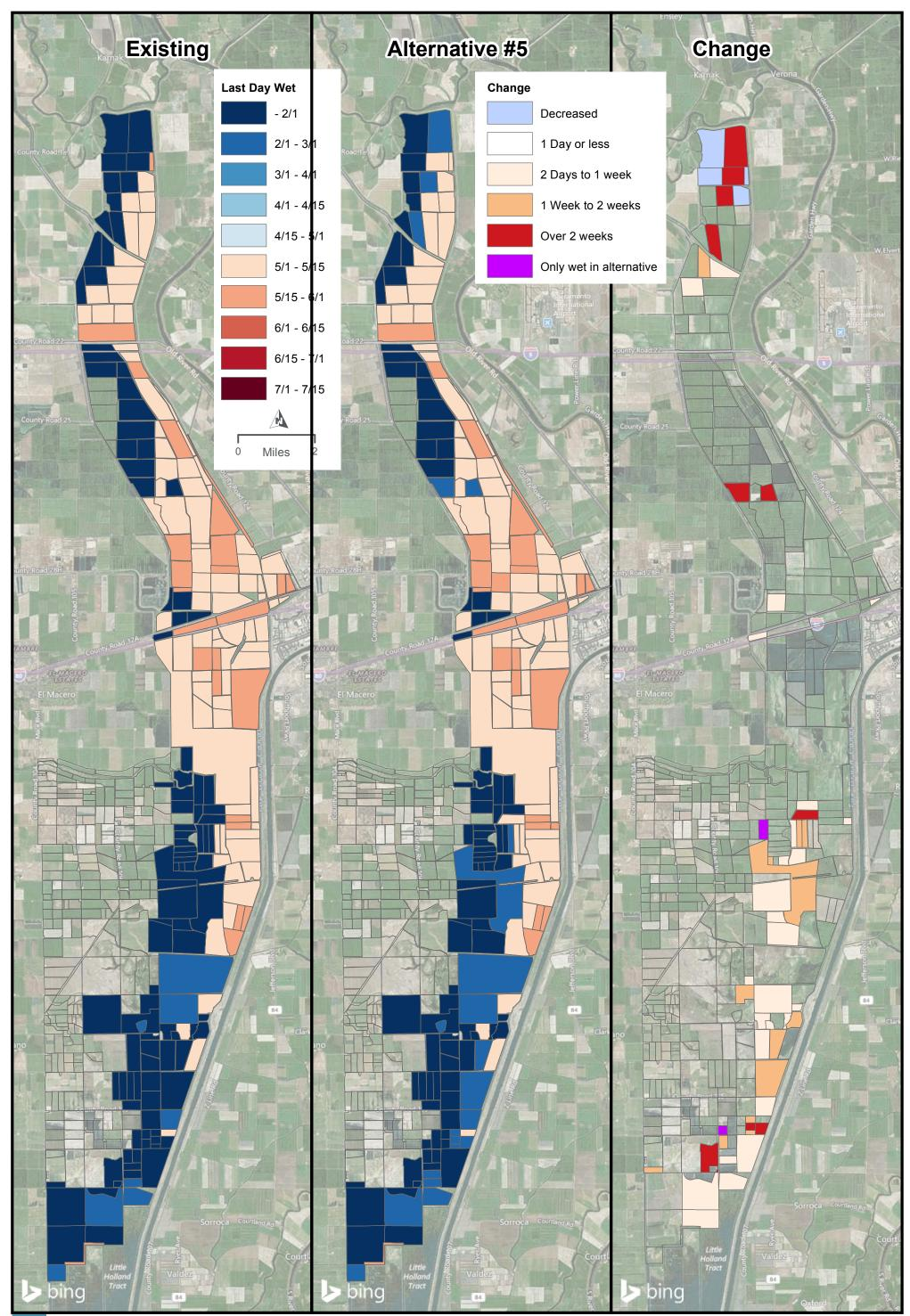




LAST DAY WET (LDW) FOR ALTERNATIVE #5 2002

FIGURE 79

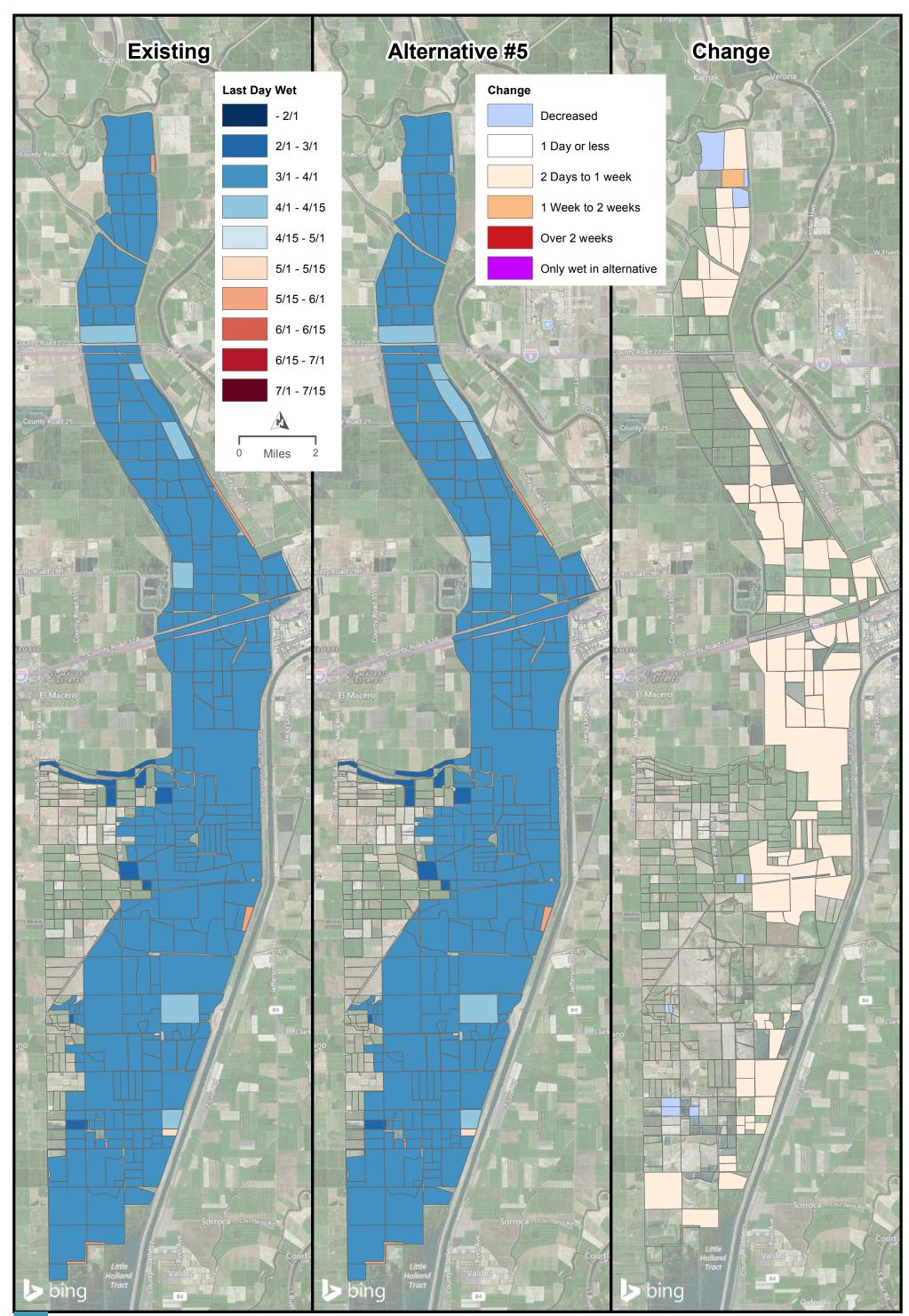




LAST DAY WET (LDW) FOR ALTERNATIVE #5 2003

FIGURE 80

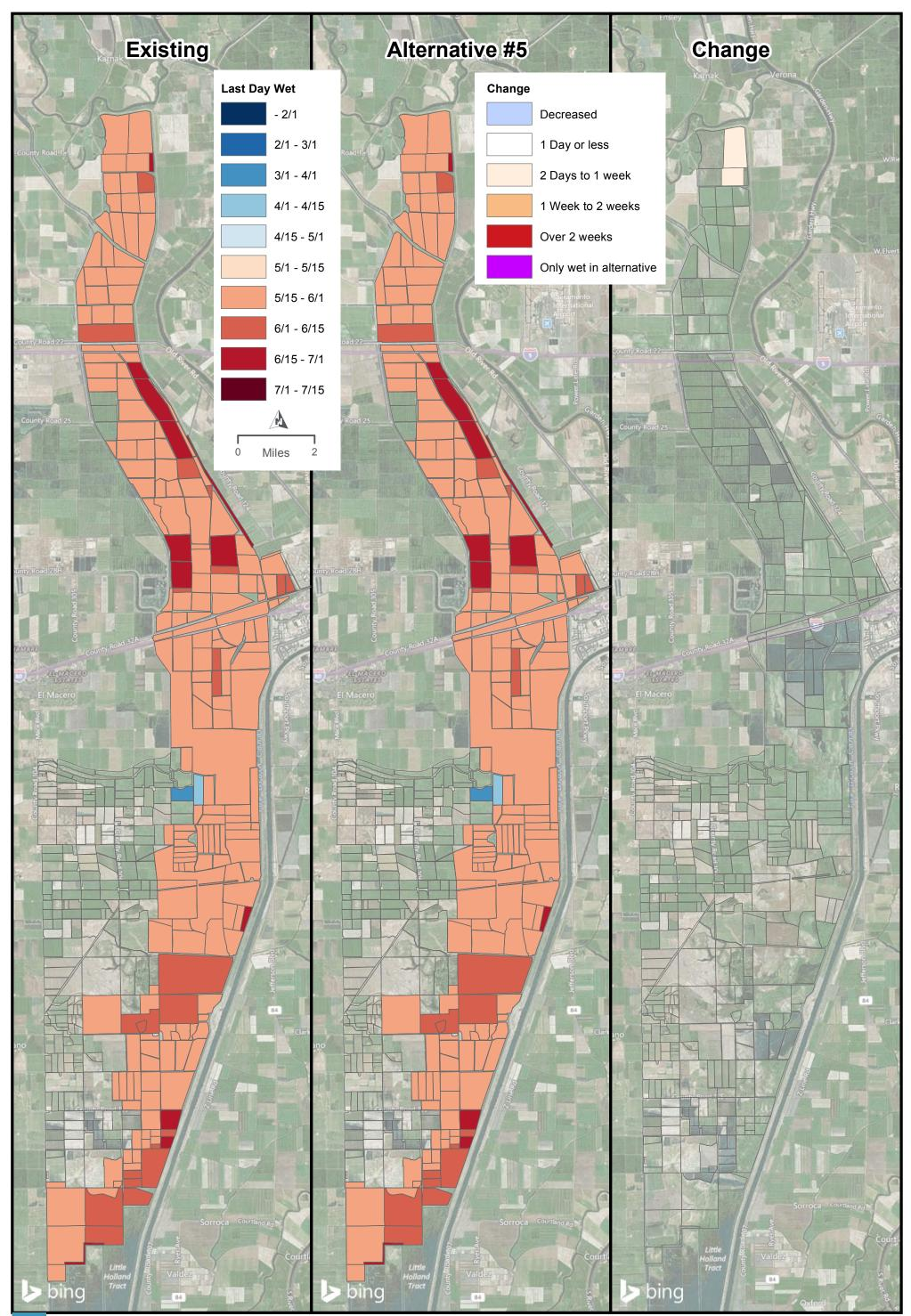




LAST DAY WET (LDW) FOR ALTERNATIVE #5 2004

FIGURE 81

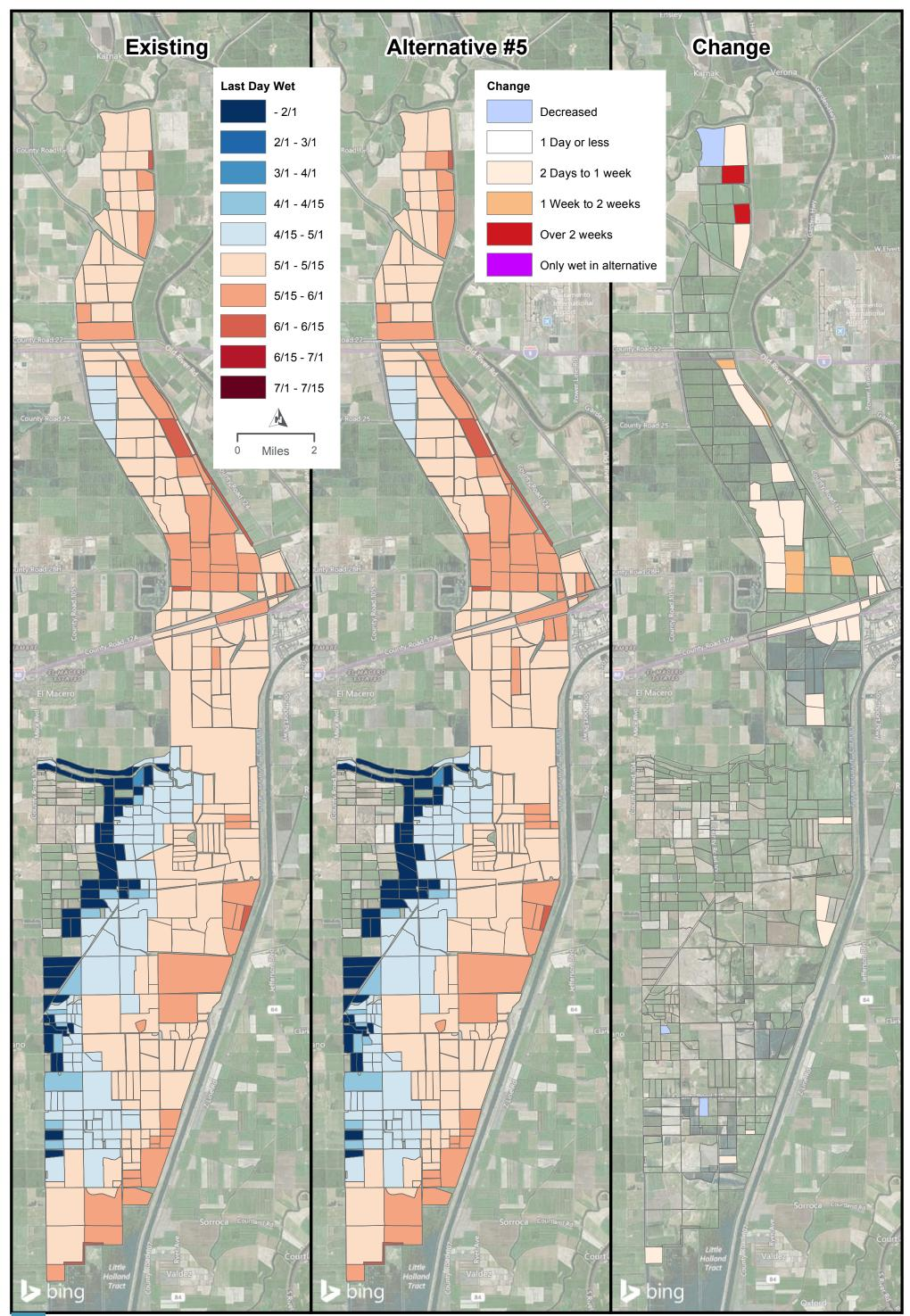




LAST DAY WET (LDW) FOR ALTERNATIVE #5 2005

FIGURE 82

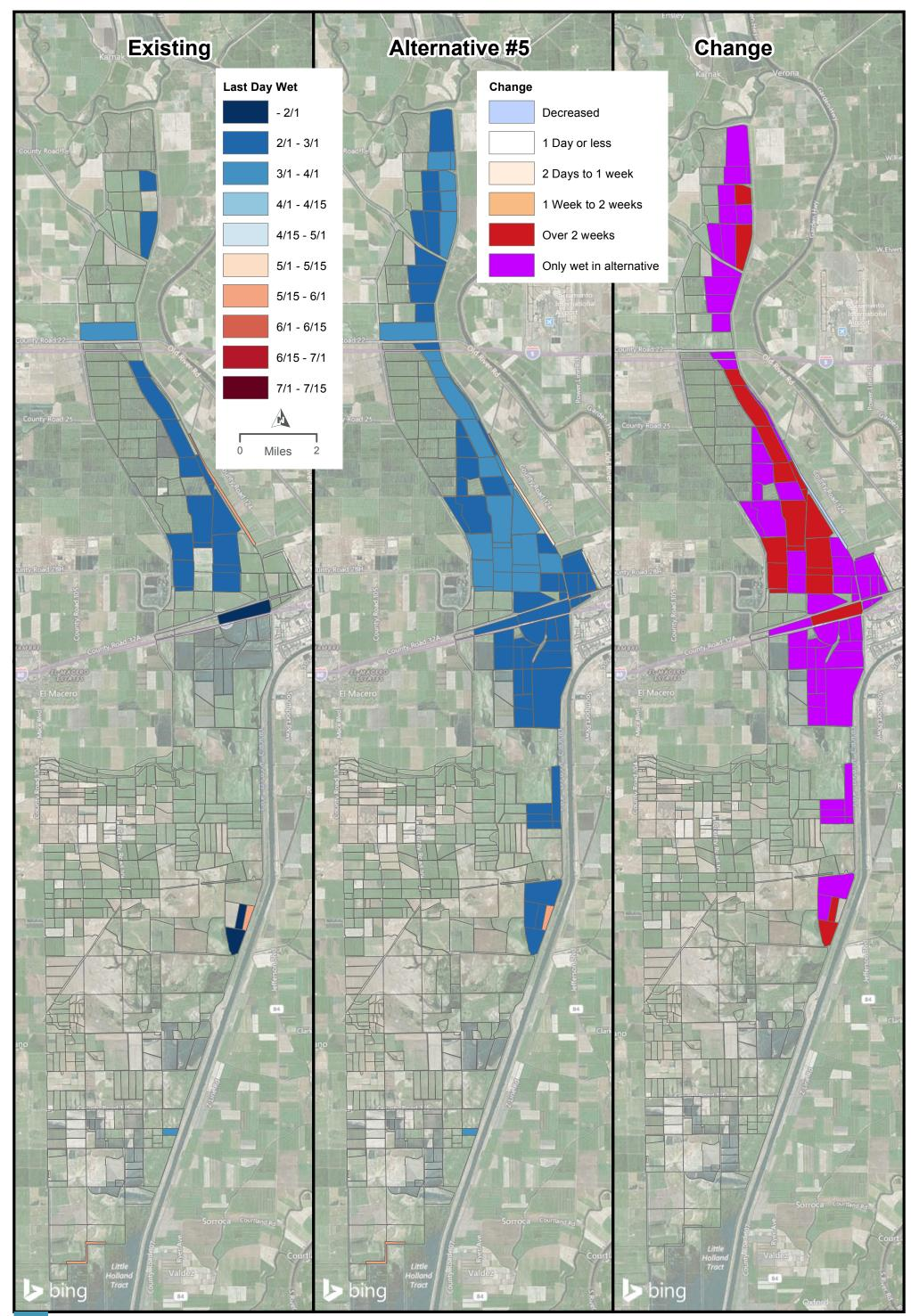




LAST DAY WET (LDW) FOR ALTERNATIVE #5 2006

FIGURE 83

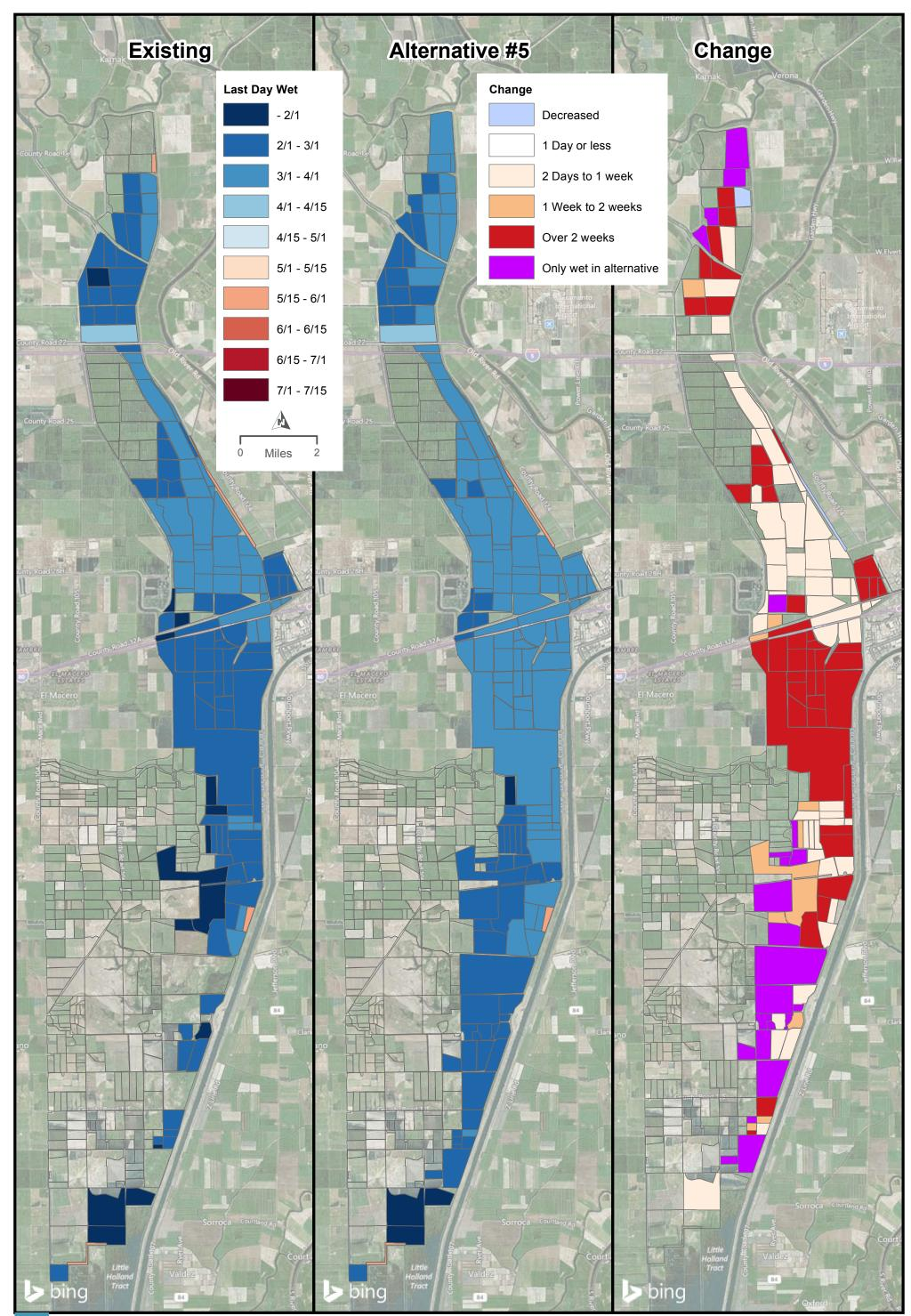




LAST DAY WET (LDW) FOR ALTERNATIVE #5 2007

FIGURE 84

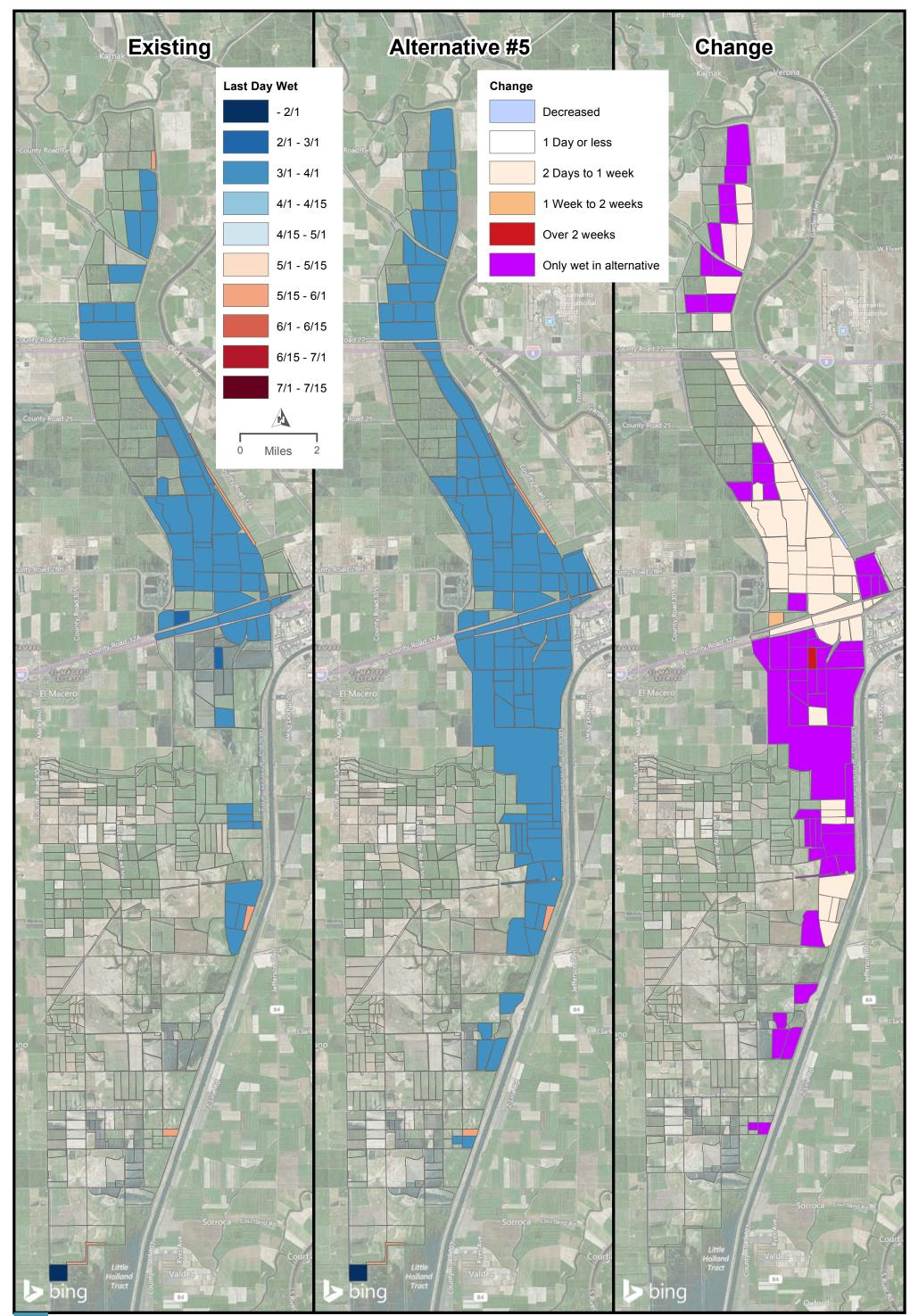




LAST DAY WET (LDW) FOR ALTERNATIVE #5 2008

FIGURE 85

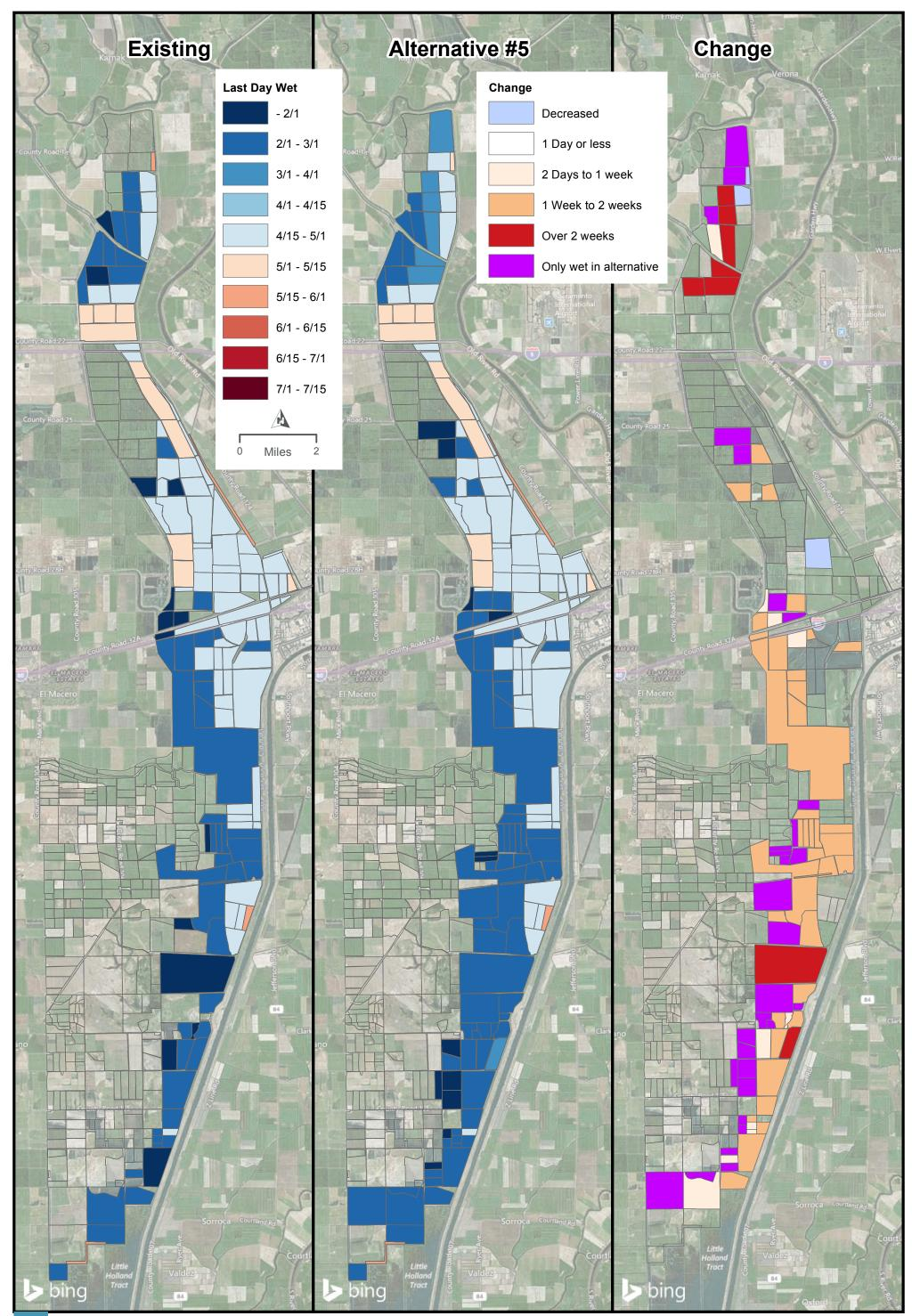




LAST DAY WET (LDW) FOR ALTERNATIVE #5 2009

FIGURE 86

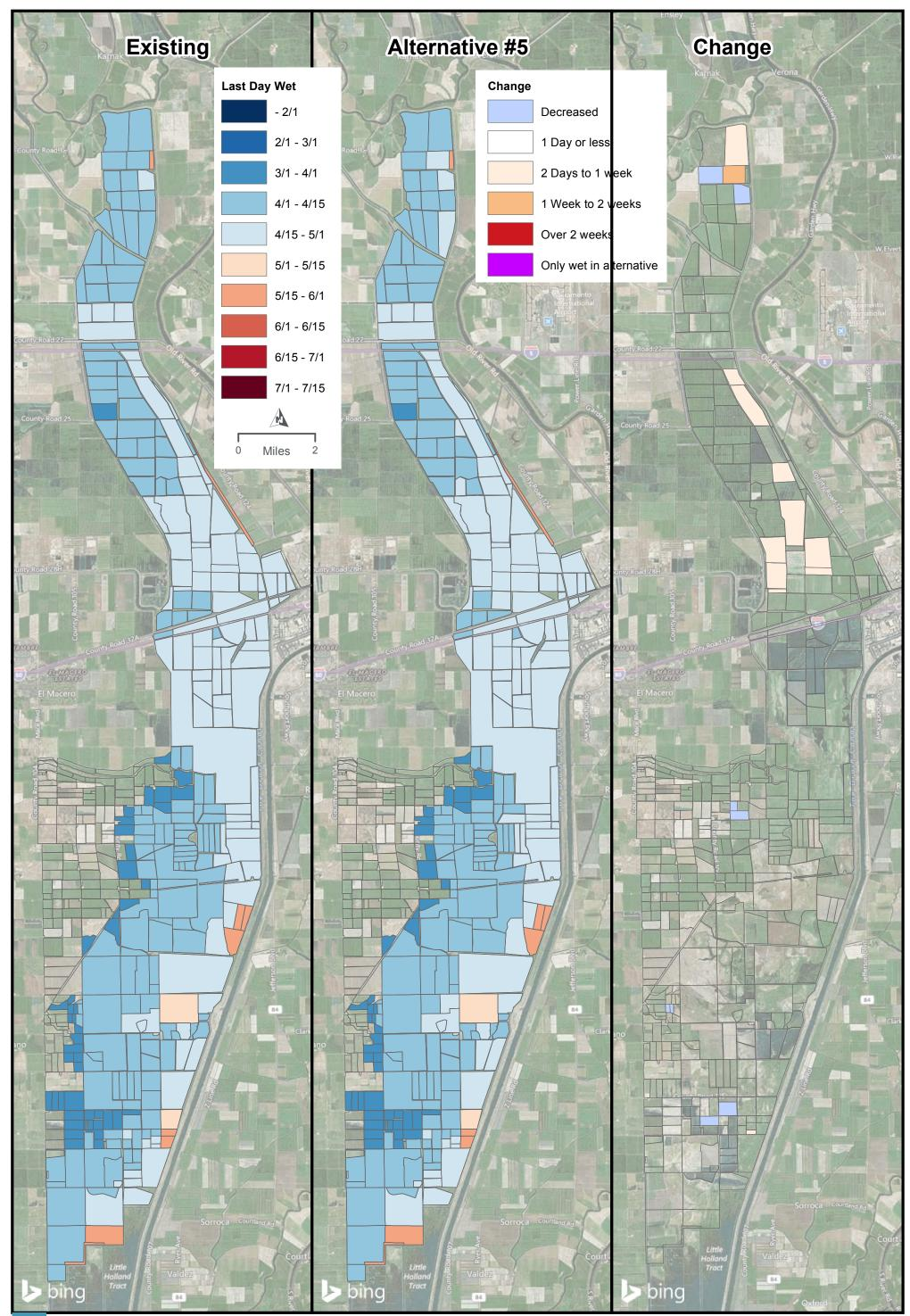




LAST DAY WET (LDW) FOR ALTERNATIVE #5 2010

FIGURE 87

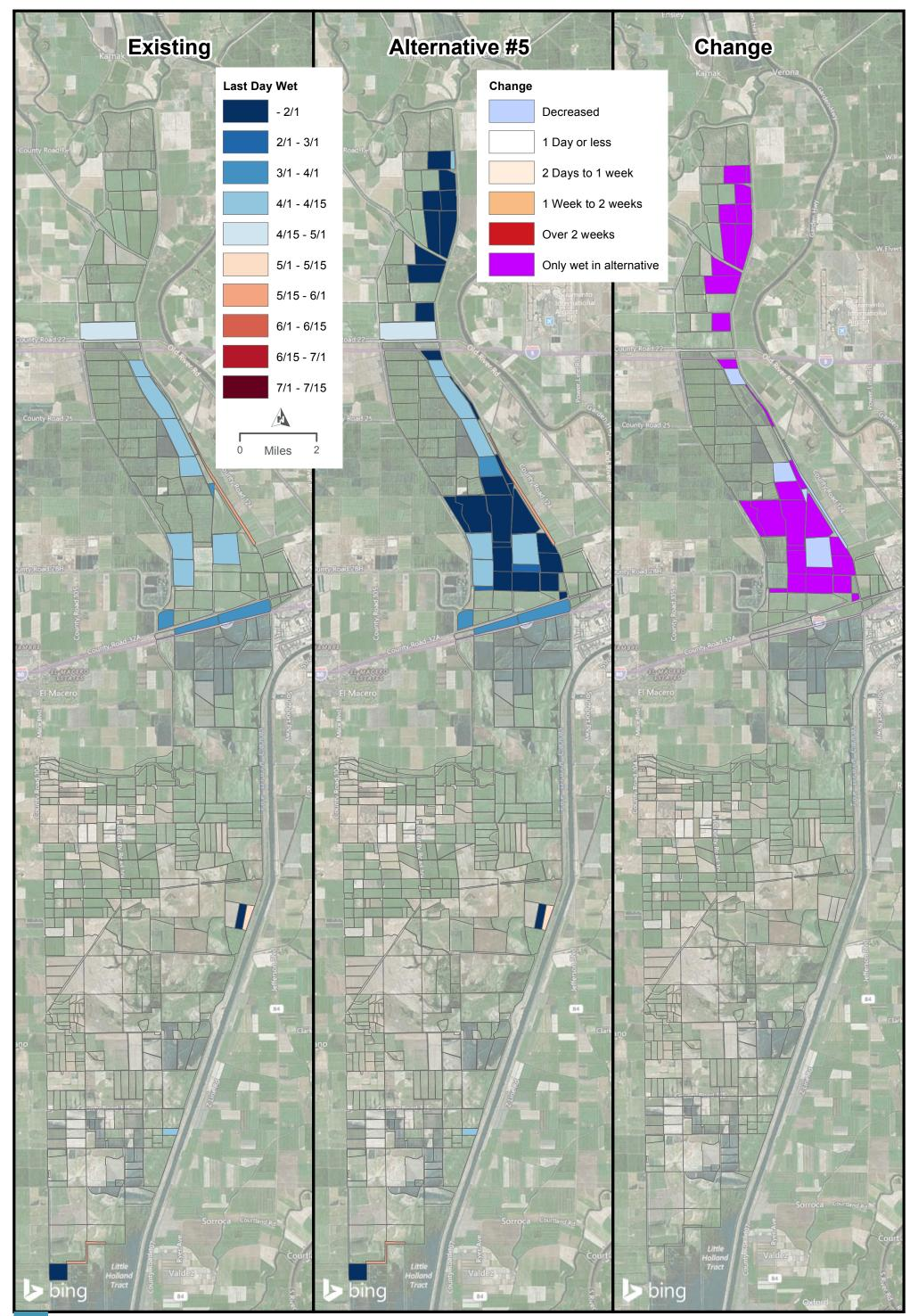




LAST DAY WET (LDW) FOR ALTERNATIVE #5 2011

FIGURE 88

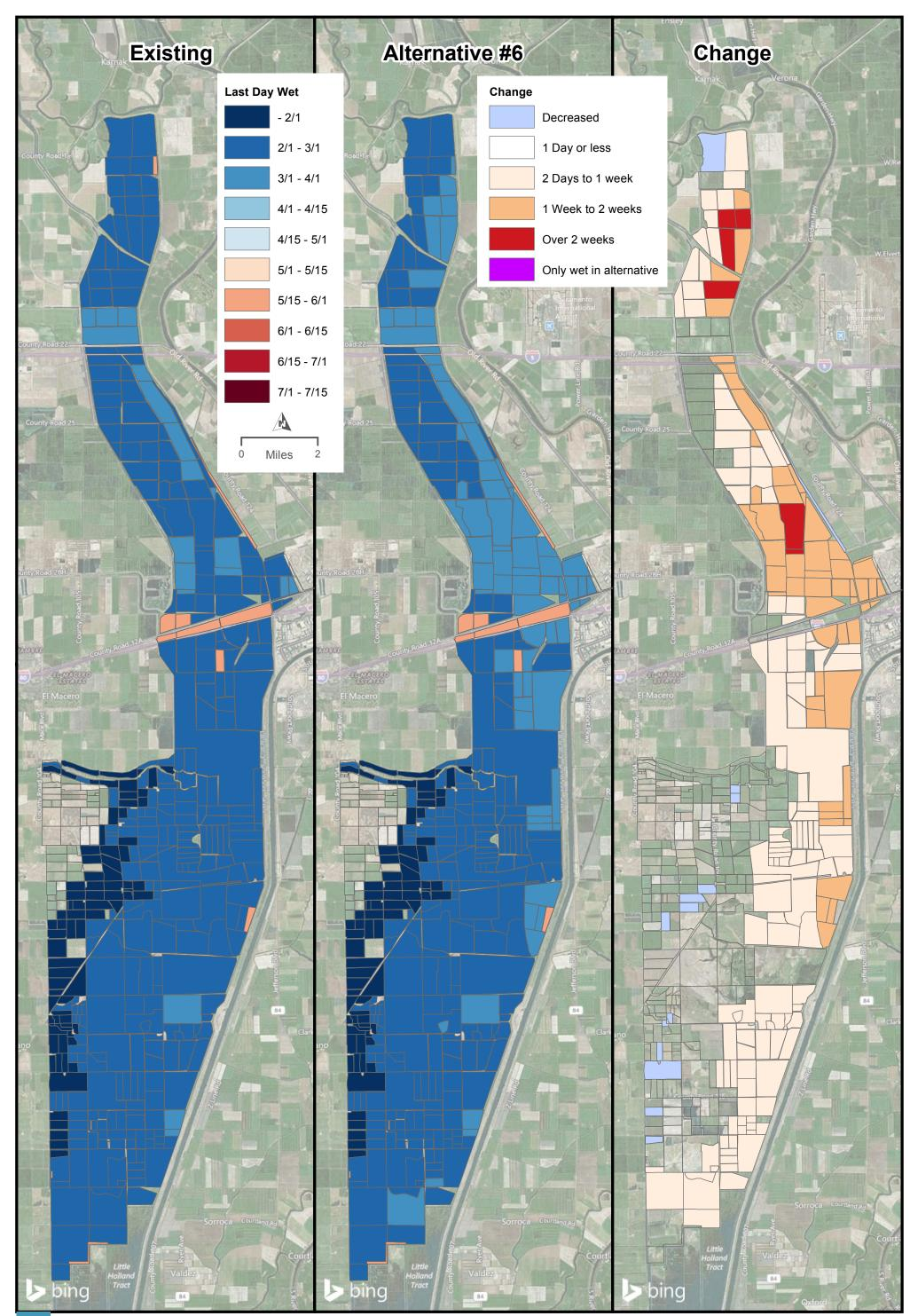




LAST DAY WET (LDW) FOR ALTERNATIVE #5 2012

FIGURE 89

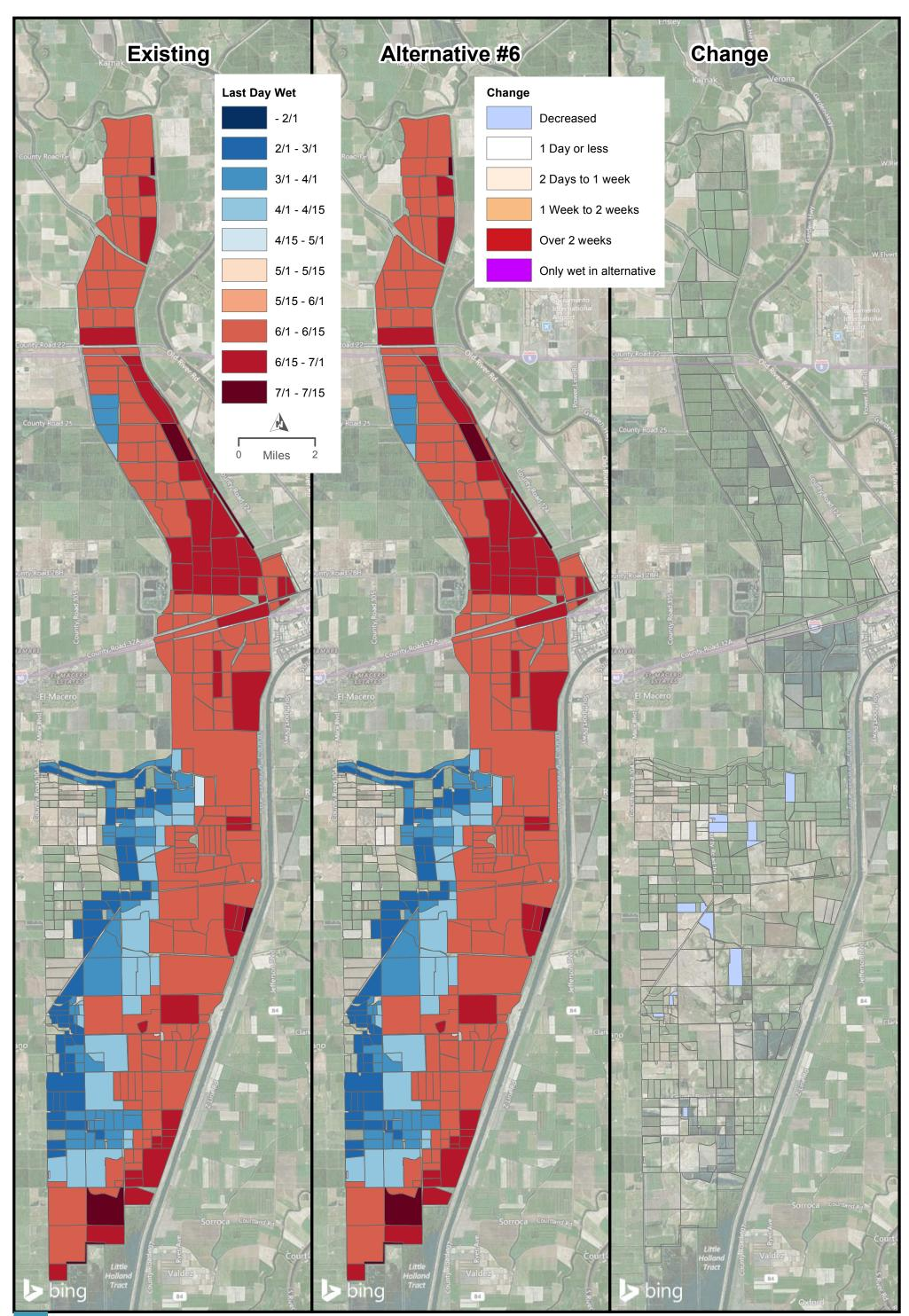




LAST DAY WET (LDW) FOR ALTERNATIVE #6 1997

FIGURE 90

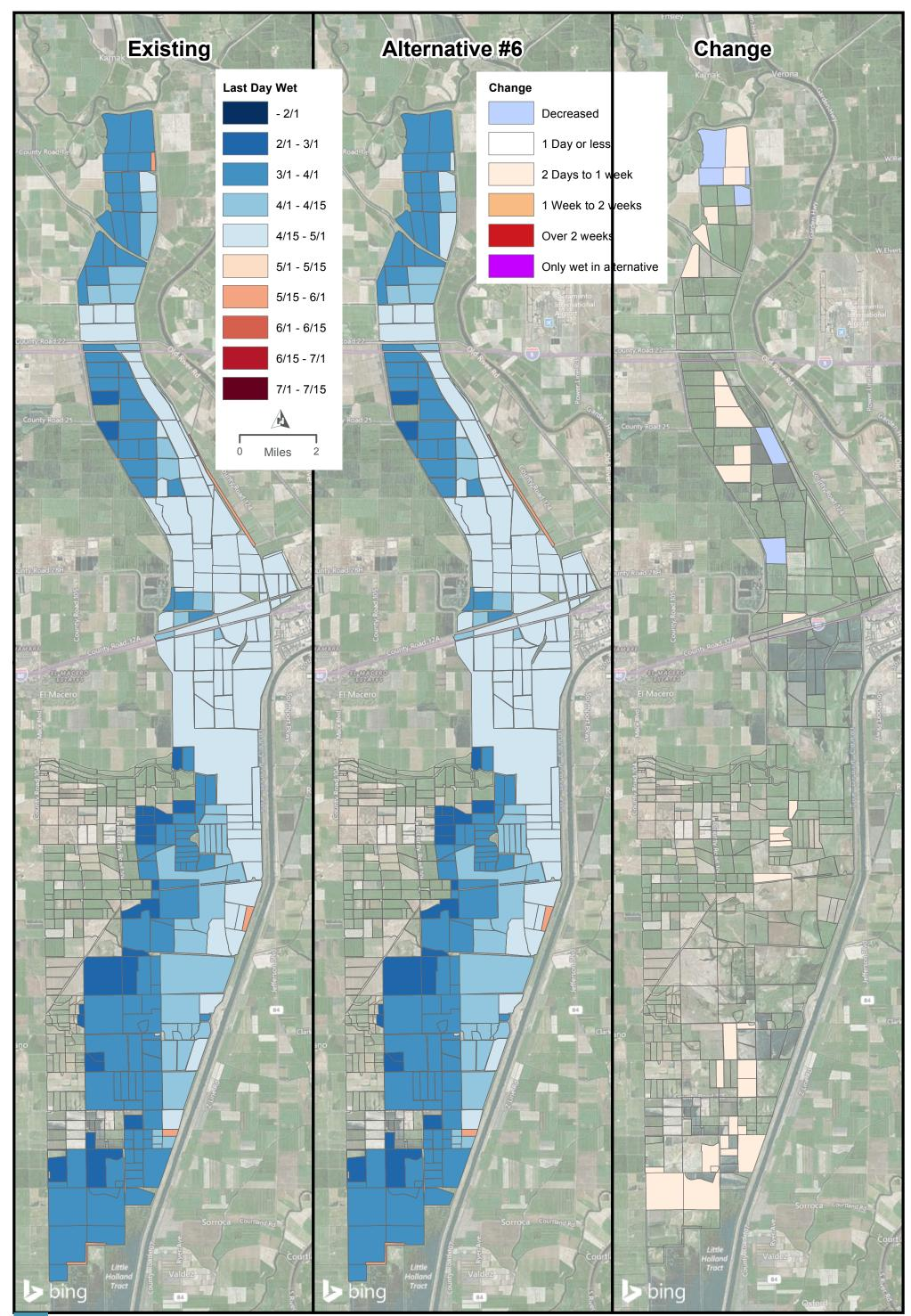




LAST DAY WET (LDW) FOR ALTERNATIVE #6 1998

FIGURE 91

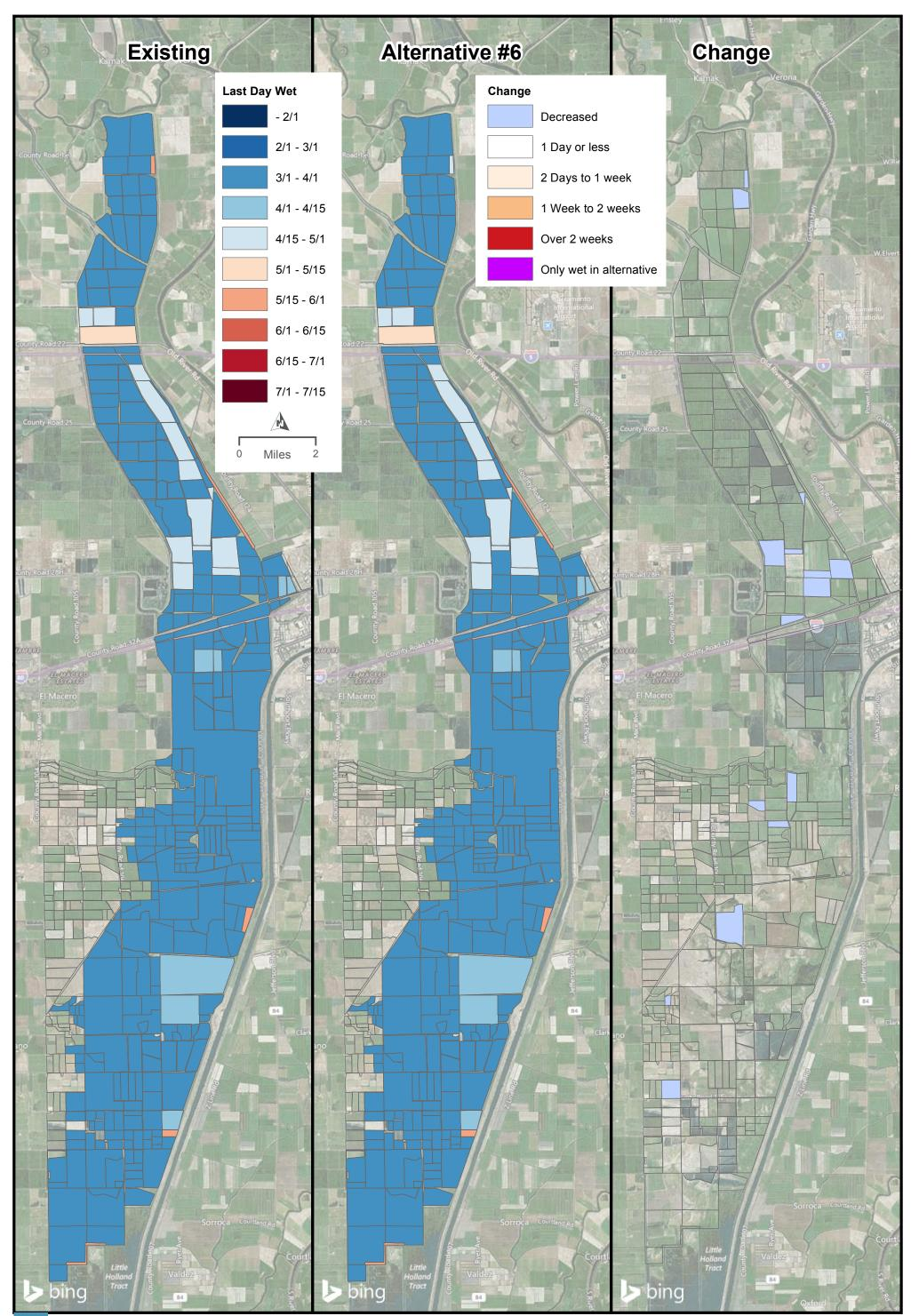




LAST DAY WET (LDW) FOR ALTERNATIVE #6 1999

FIGURE 92

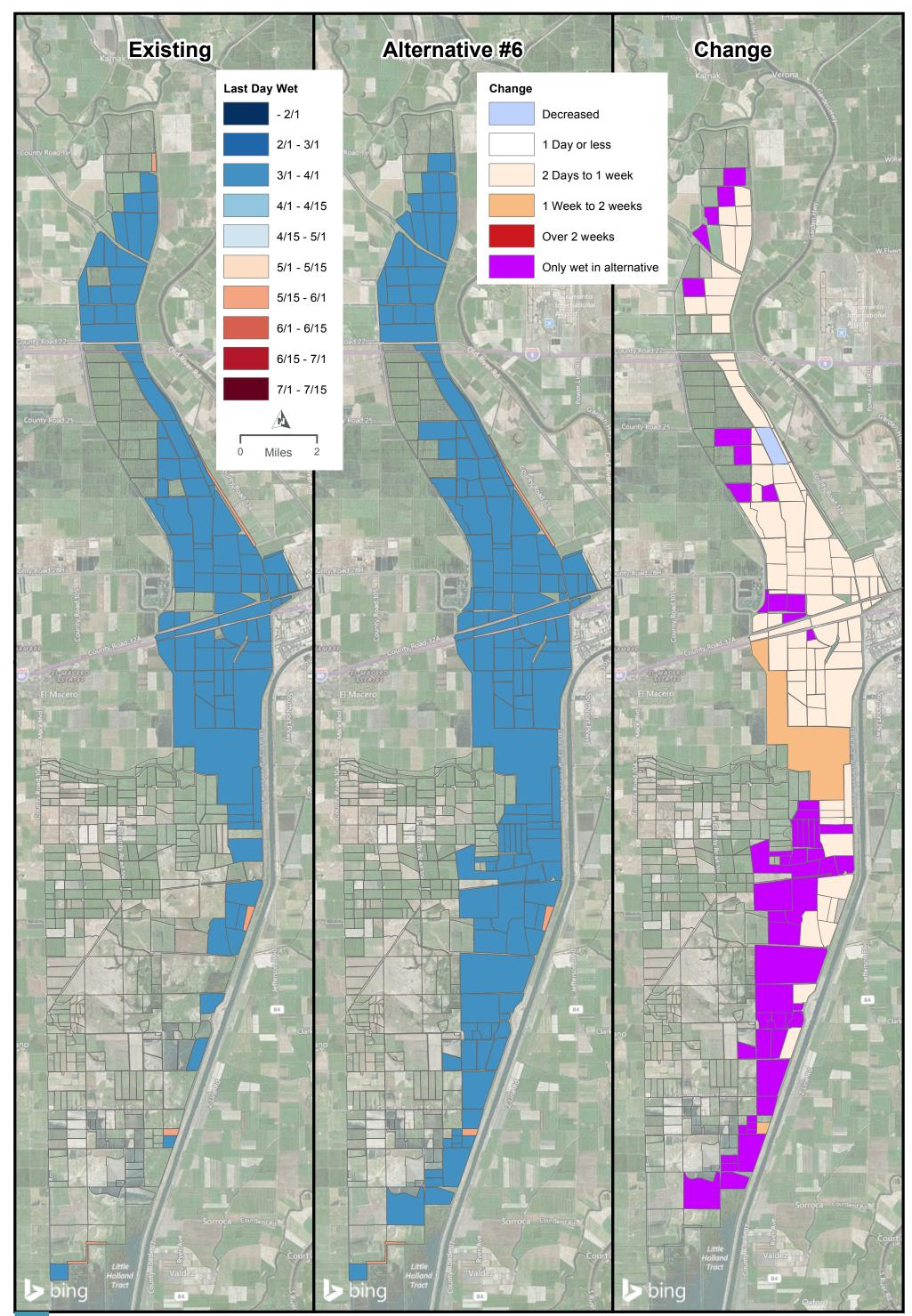




LAST DAY WET (LDW) FOR ALTERNATIVE #6 2000

FIGURE 93

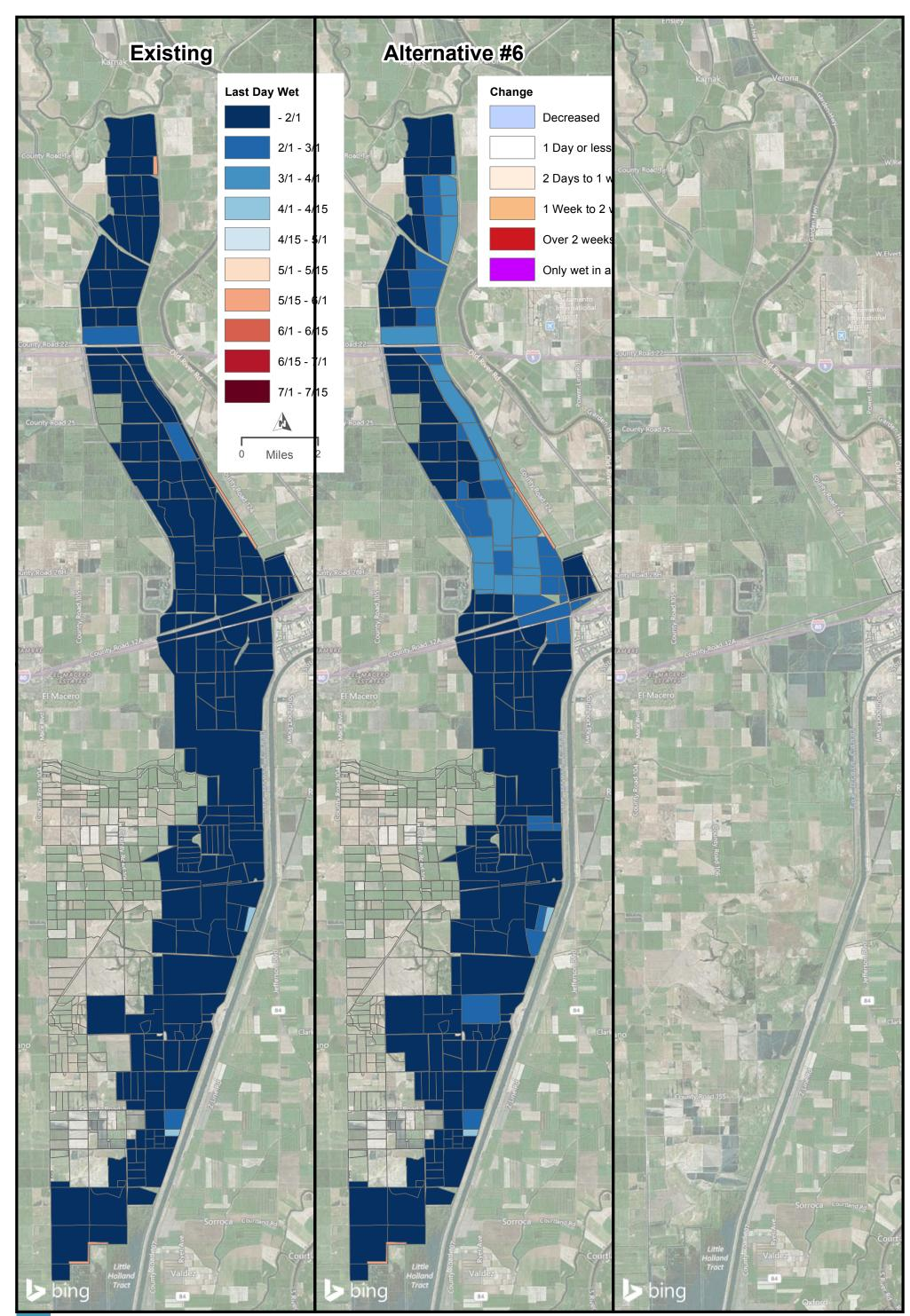




LAST DAY WET (LDW) FOR ALTERNATIVE #6 2001

FIGURE 94

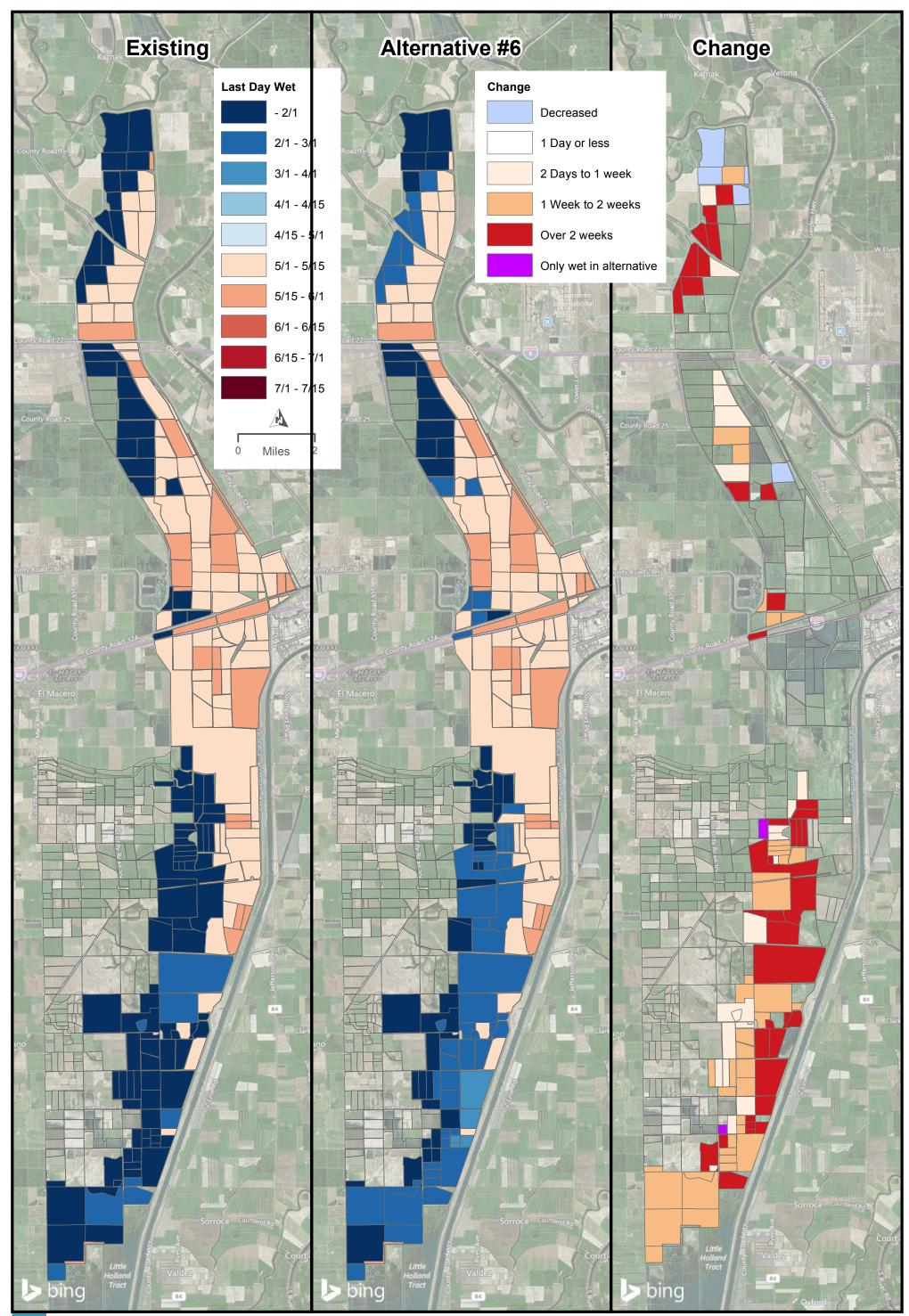




LAST DAY WET (LDW) FOR ALTERNATIVE #6 2002

FIGURE 95

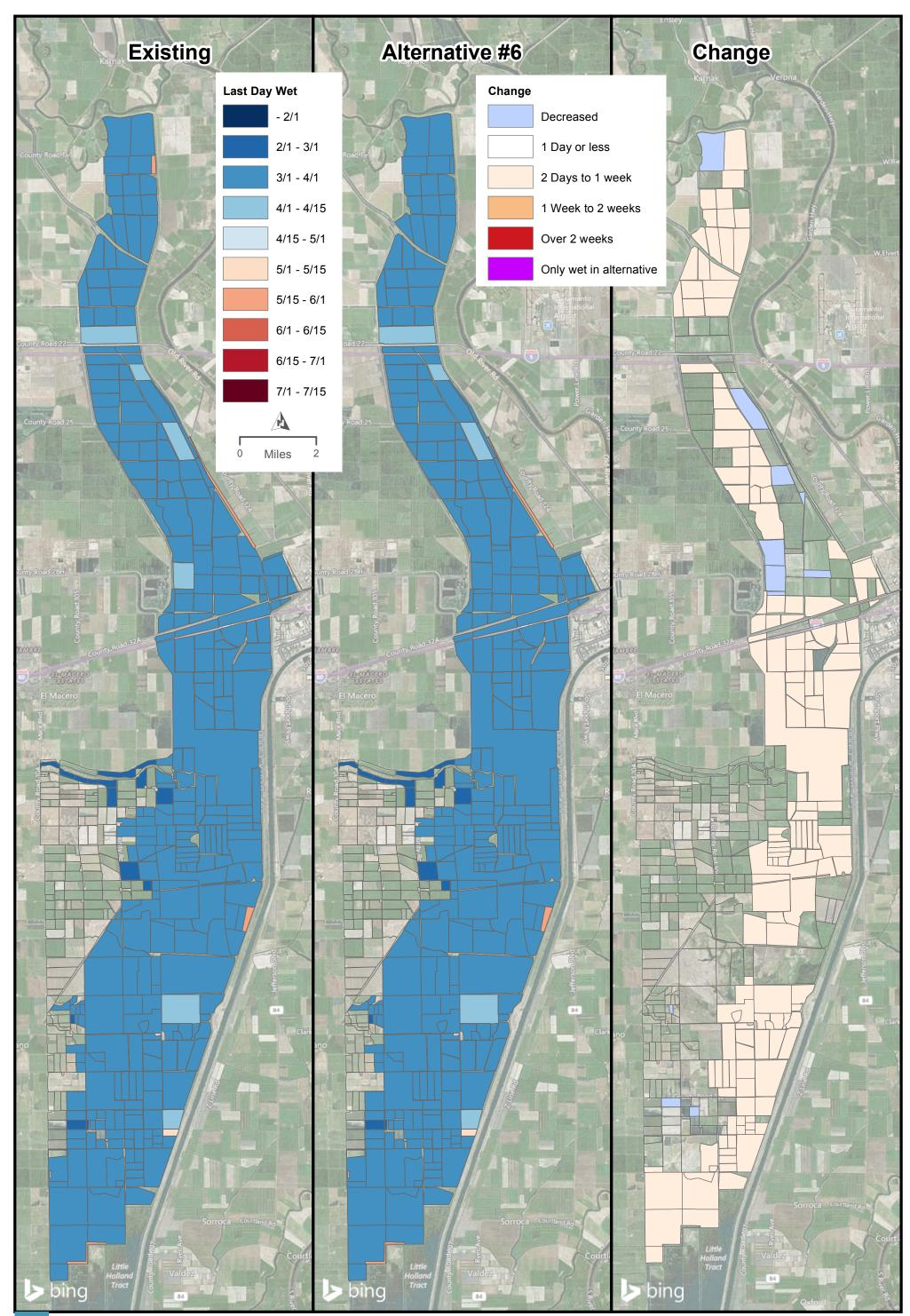




LAST DAY WET (LDW) FOR ALTERNATIVE #6 2003

FIGURE 96

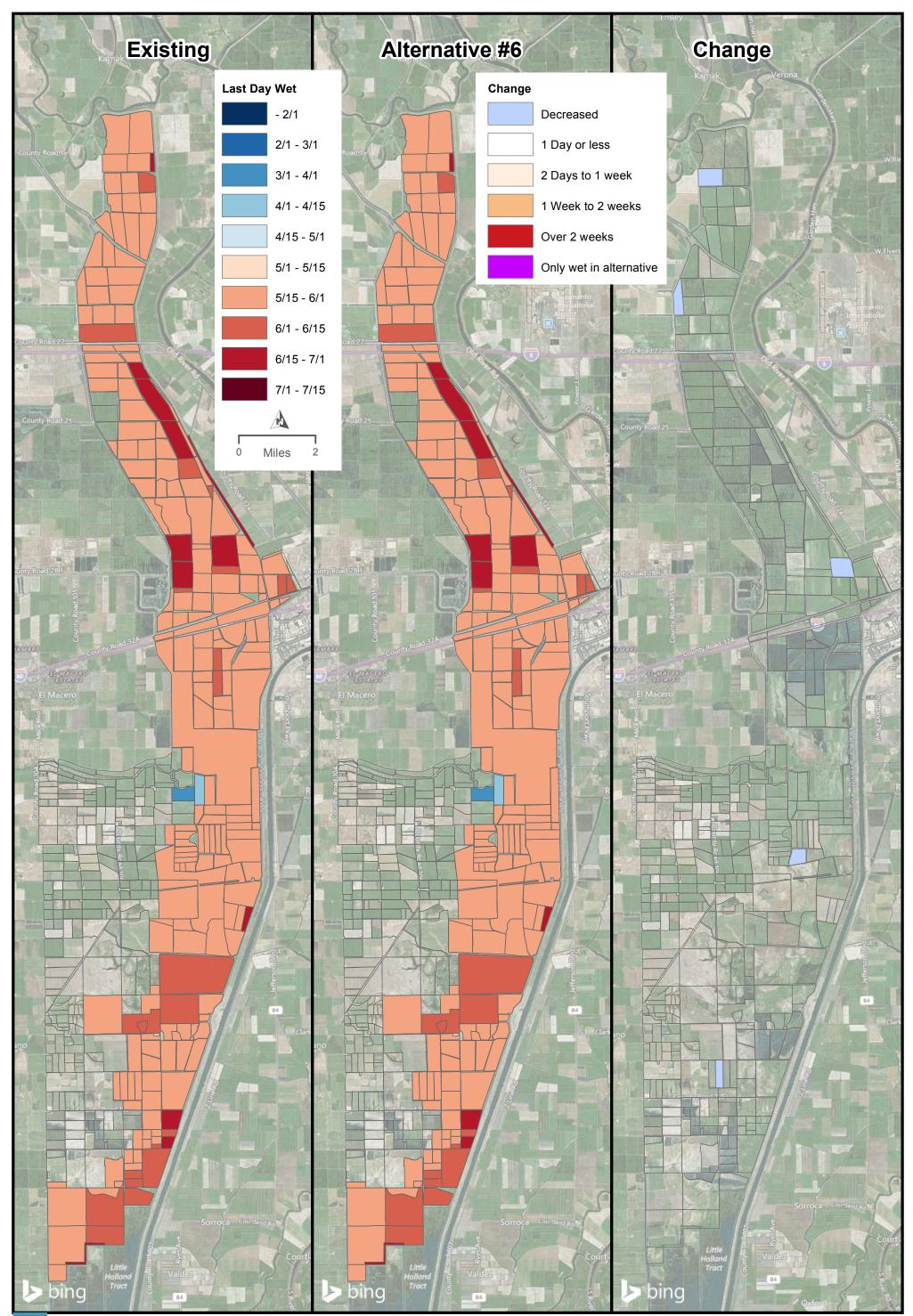




LAST DAY WET (LDW) FOR ALTERNATIVE #6 2004

FIGURE 97

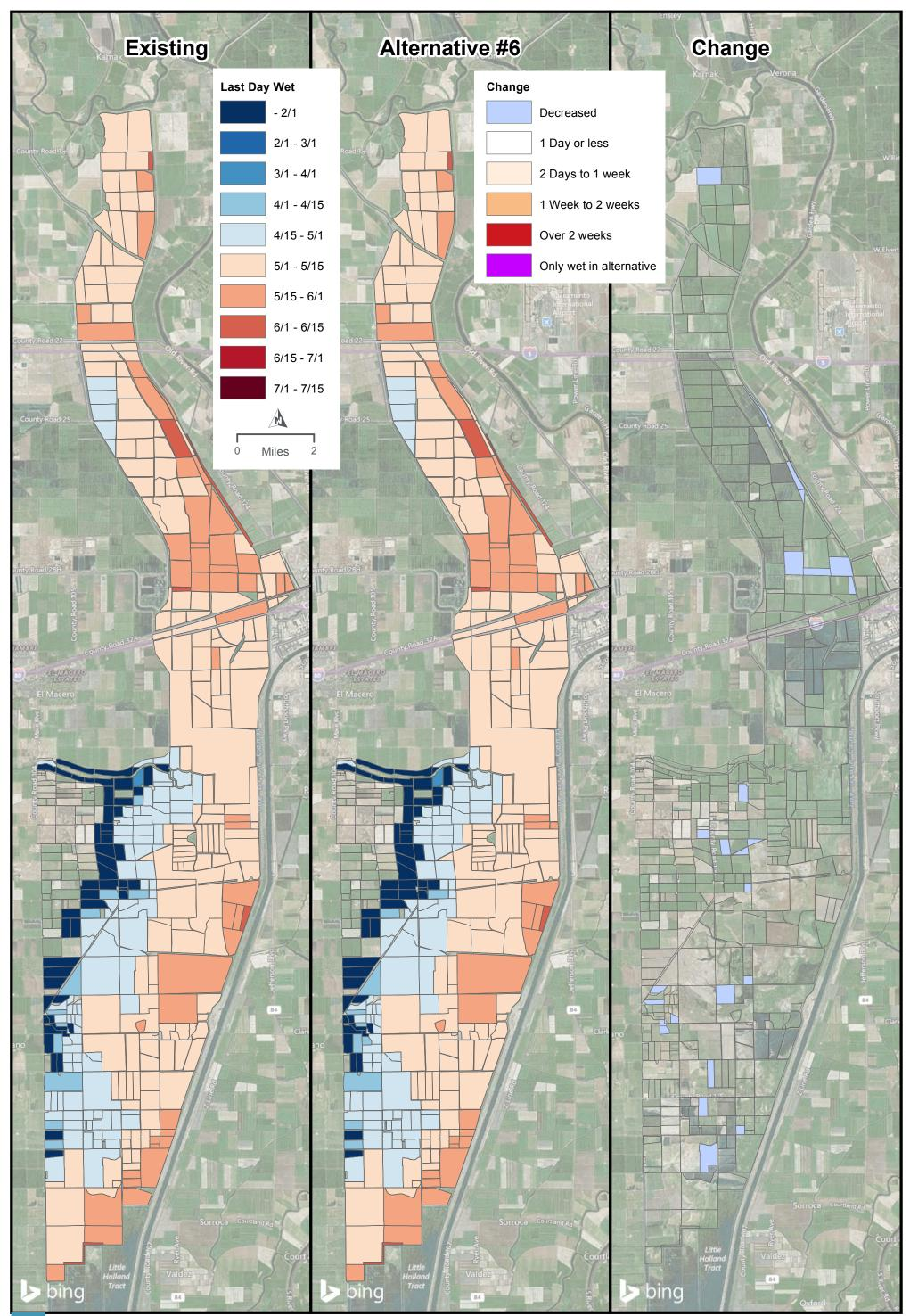




LAST DAY WET (LDW) FOR ALTERNATIVE #6 2005

FIGURE 98

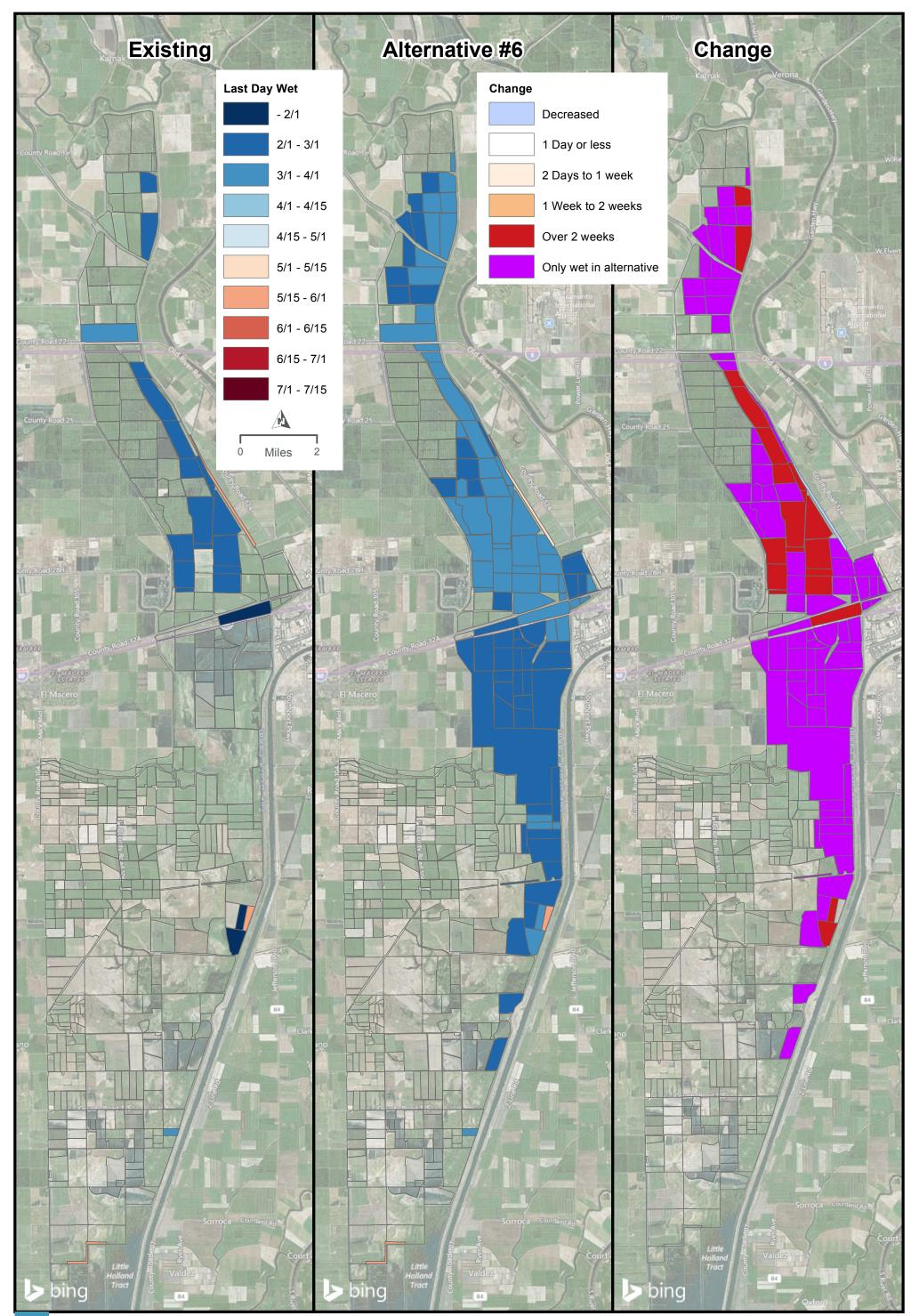




LAST DAY WET (LDW) FOR ALTERNATIVE #6 2006

FIGURE 99

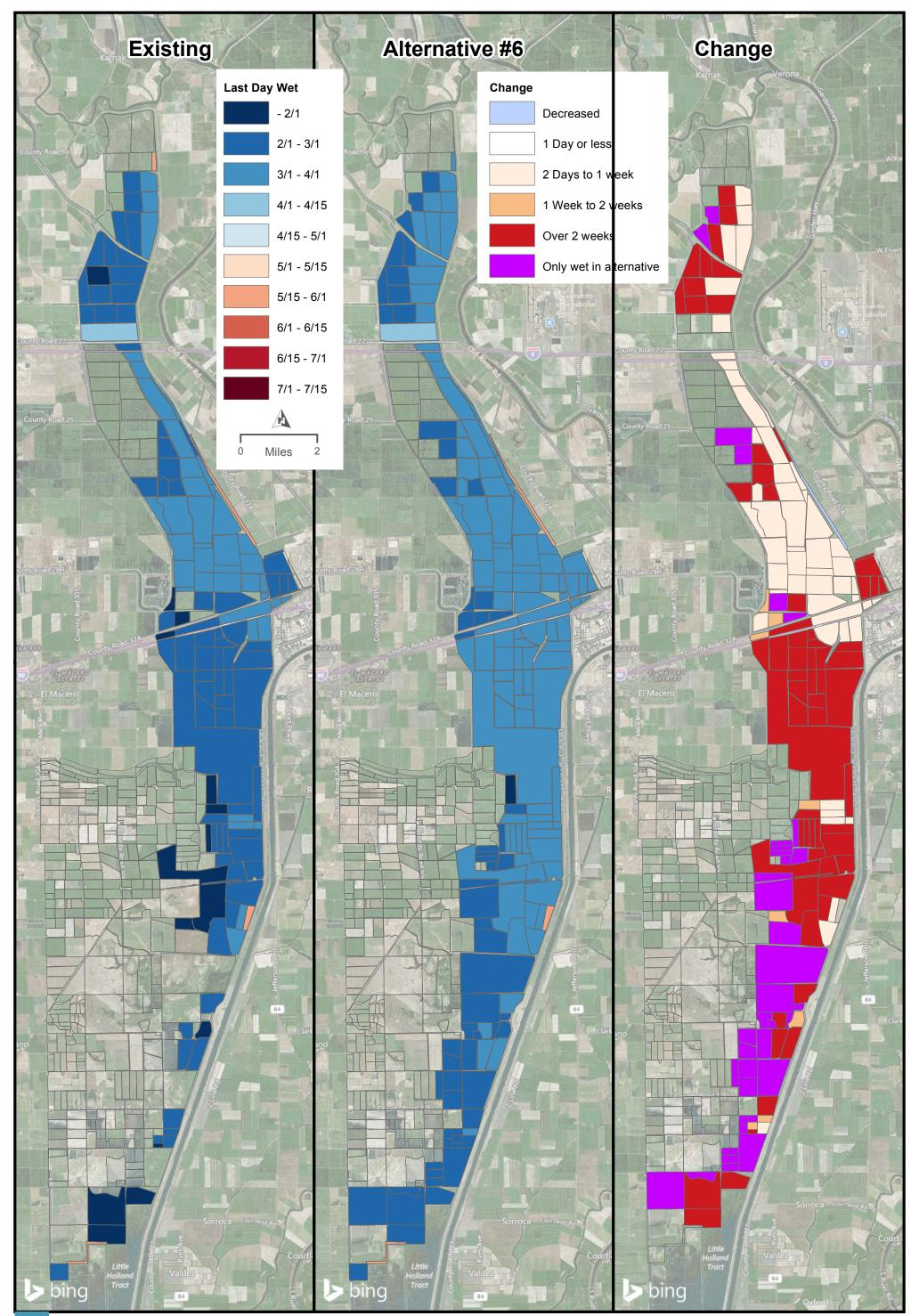




LAST DAY WET (LDW) FOR ALTERNATIVE #6 2007

FIGURE 100

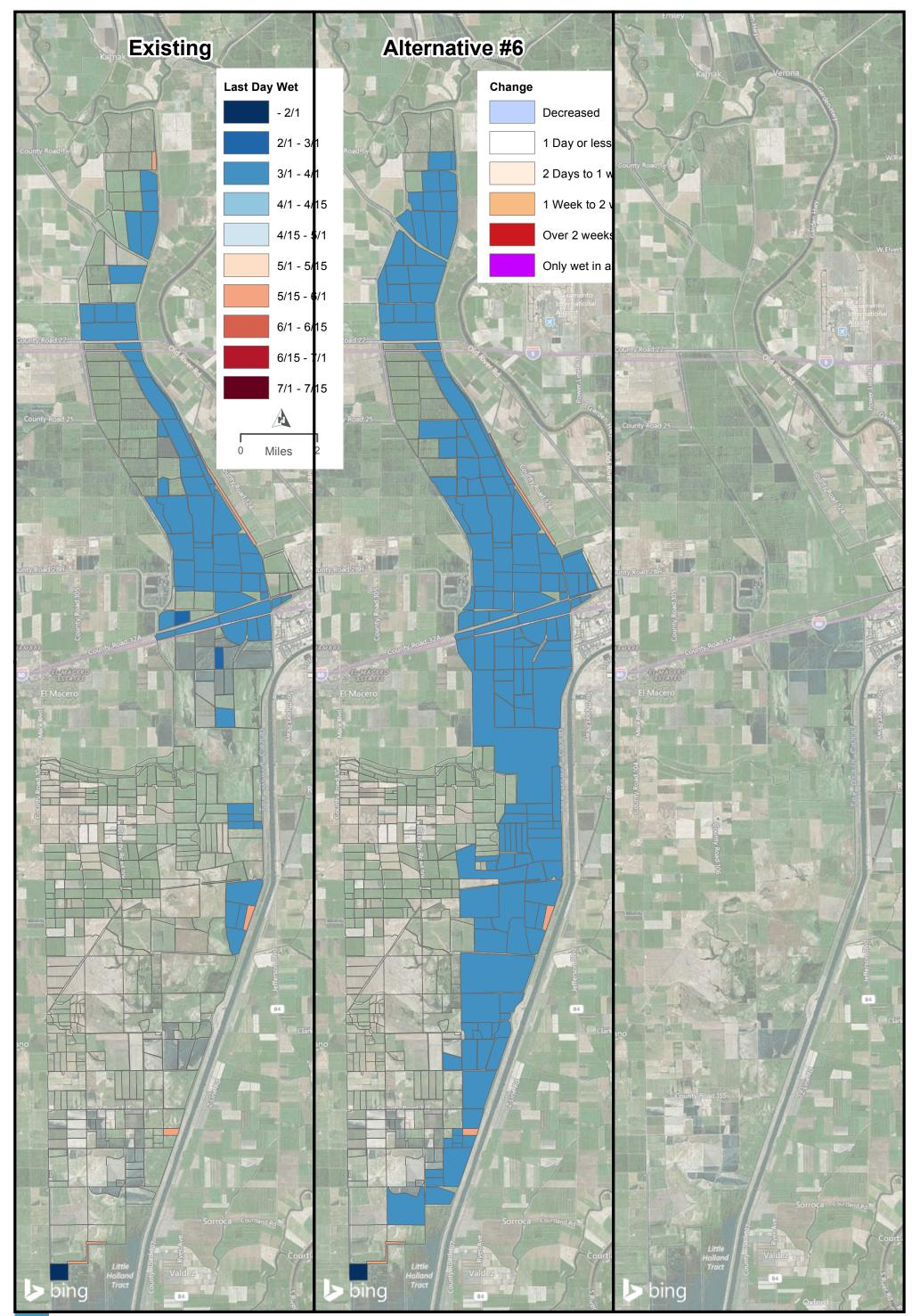




LAST DAY WET (LDW) FOR ALTERNATIVE #6 2008

FIGURE 101

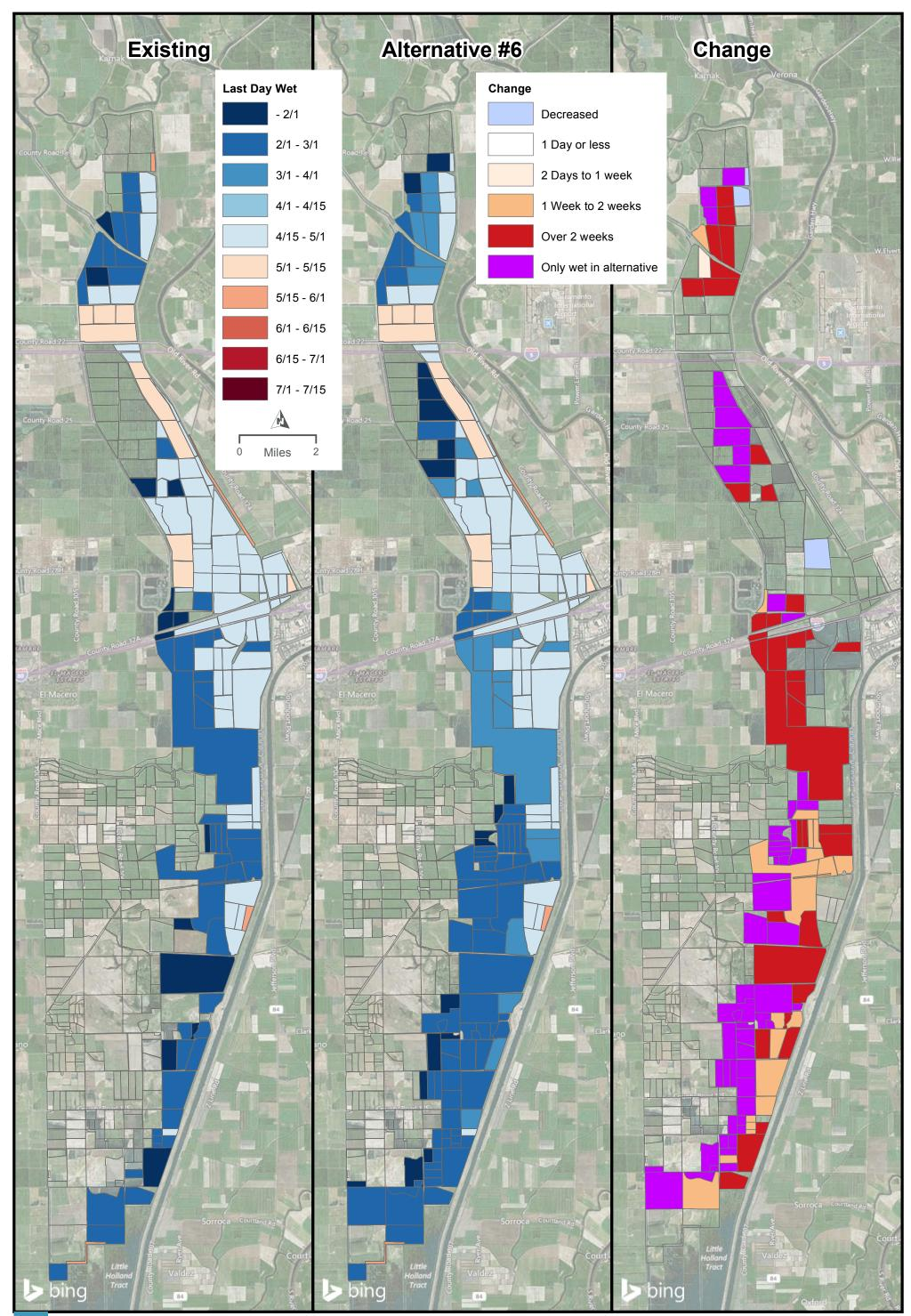




LAST DAY WET (LDW) FOR ALTERNATIVE #6 2009

FIGURE 102

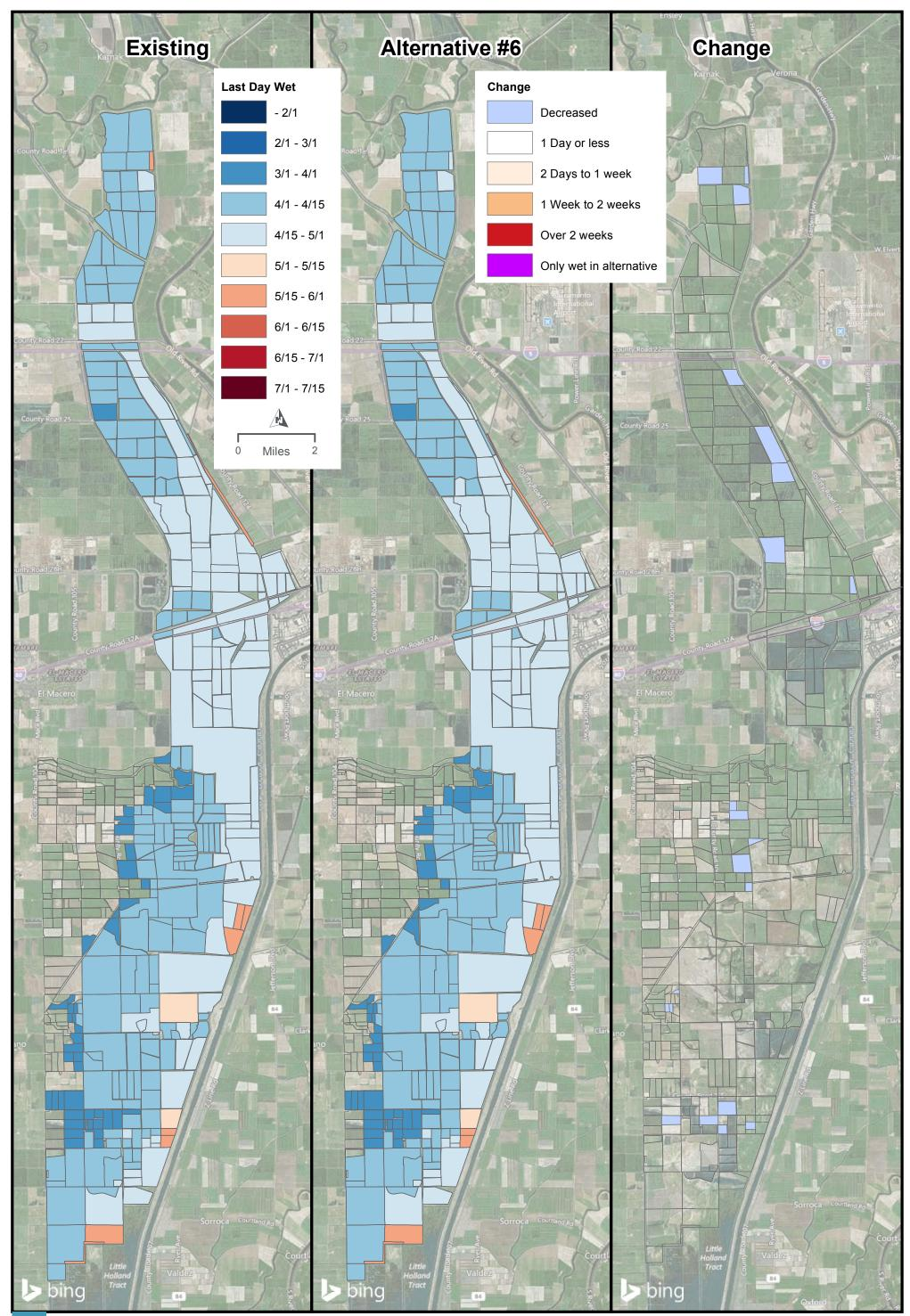




LAST DAY WET (LDW) FOR ALTERNATIVE #6 2010

FIGURE 103

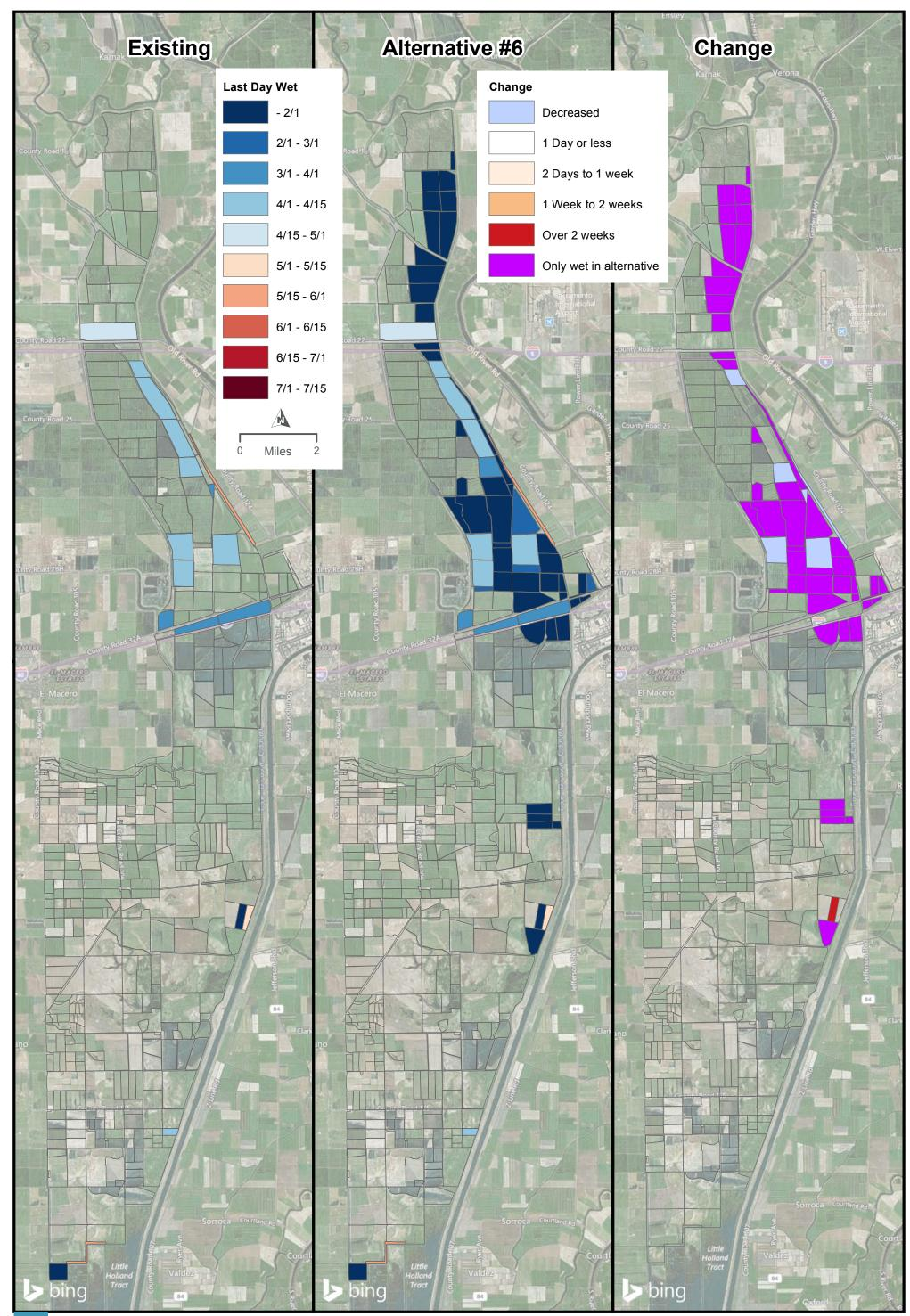




LAST DAY WET (LDW) FOR ALTERNATIVE #6 2011

FIGURE 104

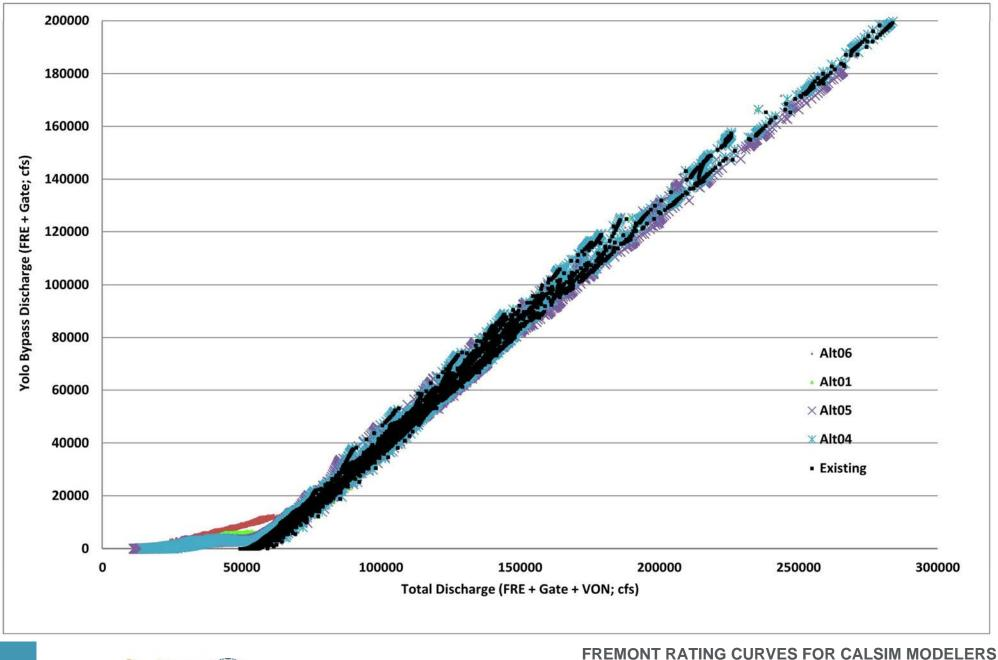




LAST DAY WET (LDW) FOR ALTERNATIVE #6 2012

FIGURE 105

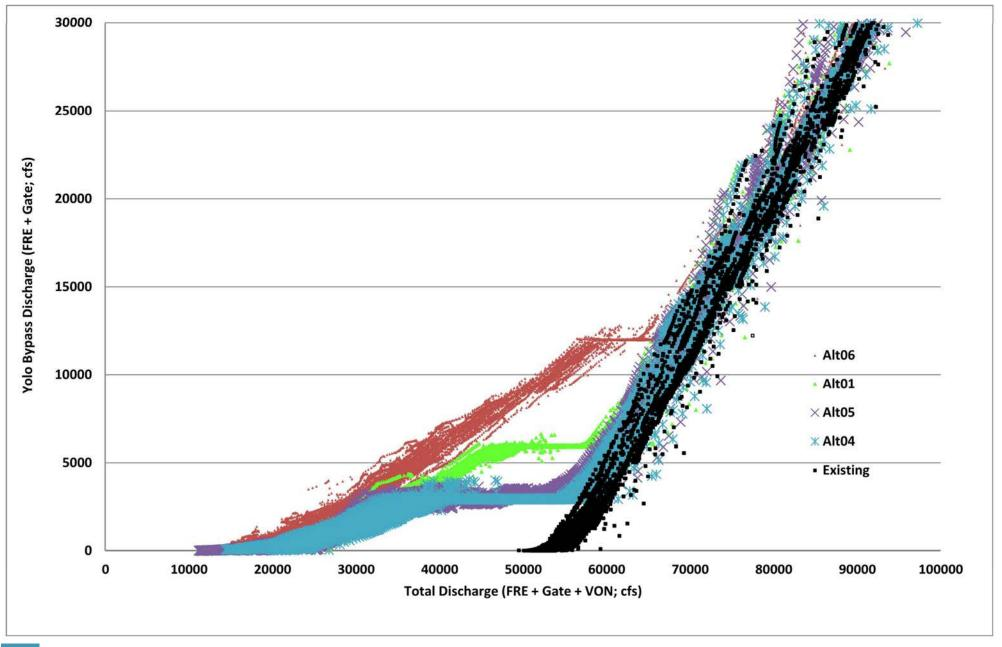




FSS 🔤 cbec

DISCHARGE INTO THE BYPASS VS DISCHARGE TOTAL

FIGURE 106

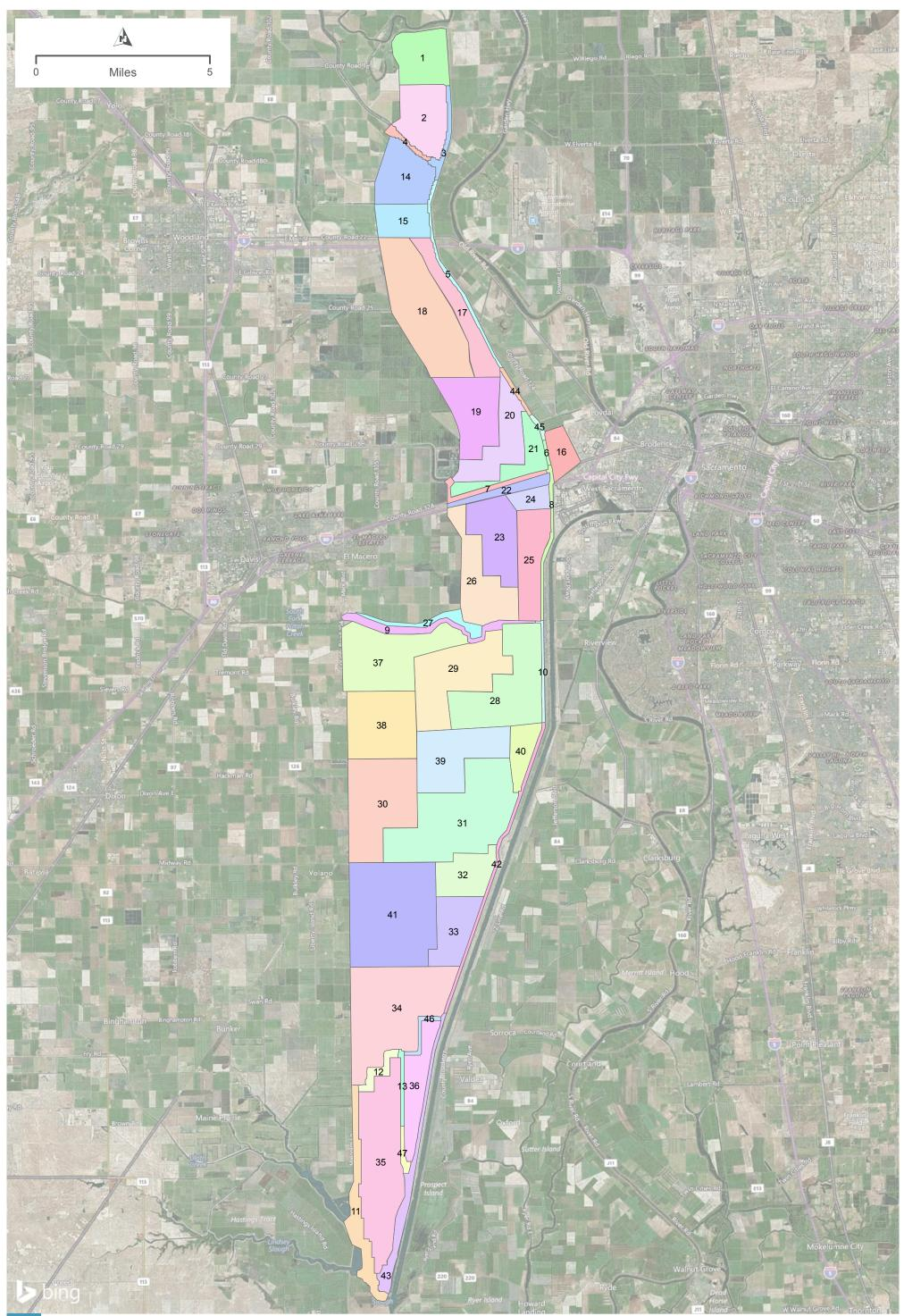


FJS 🔤 cbec

FREMONT RATING CURVES FOR CALSIM MODELERS (ZOOM)

DISCHARGE INTO THE BYPASS VS DISCHARGE TOTAL

FIGURE 107



MERCURY MODELING GRID



TUFLOW PROVIDES SPATIAL DATA FOR CELLS AND DISCHARGES BETWEEN CELLS

FIGURE 108