# **RECLANATION** *Managing Water in the West*

**Categorical Exclusion Checklist** 

# KBAO Computer Fiber Optic Cable Installation Project

## KBAO-CEC-2018-001

Prepared by:

\_ Date: \_/// | ついれ Kirk Yound

Natural Resources Specialist, Klamath Basin Area Office

Concur with Item 6:

Date: \_\_\_\_\_\_\_ ...

Archaeologist, Mid Pacific Regional Office

Concur with Item 9:

11/1/2017 on for Kuster Hatt Date: \_

ITA Coordinator, Klamath Basin Area Office

Recommended by:

for Kristen Hutt Date: Kristen Hiatt

Environmental Compliance Branch Chief, Klamath Basin Area Office

Reviewed by:

M. Land

Date: 11/2/2017

Resource Management Division Chief, Klamath Basin Area Office

Approved by:

U OF RECLAMATED



Date: Deff Nettleton Area Manager, Klamath Basin Area Office

U.S. Department of the Interior Bureau of Reclamation Mid Pacific Region This Page Intentionally Left Blank

<b>DATE:</b> 10/25/17	PROPOSING AGENCY/APPLICANT: Bureau of Reclamation, KBAO
PROJECT: KBAO Computer Fiber Optic Ca	able Installation
correct unsatis	C(3) – Minor construction activities associated with authorized projects which sfactory environmental conditions, or which merely augment or supplement, or within existing facilities.
	math Basin Area Office (KBAO) is proposing to install an underground fiber d adjacent to KBAO property in order to improve the office's computer and cture.
LOCATION:	
	of the northeast quarter of Section 21, Township 39 South, Range 9 East of idian, Klamath County, Oregon (see maps in Exhibits A and B).
Latitude: 42º 9' 59.3" N Longitude: 121º 45' 27.4" W	
COST AUTHORITY NO: WBS: RX.00120050.0019300 Fund: 18XR0680A4	7.5 MINUTE QUAD MAP: USGS Klamath Falls, OR
DESCRIPTION OF PROPOSED ACTION/C	COMMENTS (Environmental Protection Commitments are underlined):
improve the office's computer/electronic infr 225' of fiber optic cable encased within a 2" corridor along Joe Wright Road. KBAO O&	derground fiber optic line within and adjacent to KBAO property in order to rastructure. The construction effort includes the installation of approximately 'diameter conduit. The materials would be placed within the existing utility M staff would perform construction activities within KBAO property while a ons on the property that is located east of the KBAO complex.
corner of Joe Wright Road and Washburn V long and 3' deep) to the northeast corner of	electrical service to KBAO by tying into the existing service at the southeast <i>N</i> ay and boring a passage west (below Washburn Way; approximately 65' f KBAO property. A 2" conduit would be routed through the passage and ulled through the conduit. An electrical service pedestal would be installed at
roughly 3' depth, 120' feet to the west and t fiber optic cables would then be placed with	contractor-installed service pedestal, KBAO O&M staff would dig a trench, of then 40' south to the north wall of the KBAO north building. 2" conduit and hin this trench, and a 2" diameter hole would be cut into the wall for inserting uilding for future routing to KBAO's server room.
Engineering/Operation and Maintenance The proposed project activities have been re (see Exhibit C).	e <b>Review</b> reviewed, and no objections have been demonstrated against the proposal
Water Resources Impacts to waters of the United States have as no construction activities would occur wit	e been considered and are not expected as a result of the proposed project thin, or proximate to, any water resources.
D). The potential impacts to all species incl and it has been determined that the proposi their habitats as the actions related to the p utility corridor located along Joe Wright Roa	andidate species that may occur within Klamath County is attached (Exhibit luded on the list as a result of the proposed project have been considered, ed project activity is not expected to have any effect on any of the species or project are localized and occurring in the previously disturbed context of the ad immediately north of the KBAO campus. This decision is based on trial effects of the action, known existing populations, and habitat
Migratory Bird Treaty Act due to the nature	ected to result in negative effects on migratory birds protected under the and location of the proposed activities. During site visits performed by KBAO 17, no bird nests or nest supporting vegetation were observed in or nearby

## Cultural Resources

Compliance with Section 106 of the National Historic Preservation Act (NHPA) is demonstrated in the attached documentation (Exhibit E), whereby Mid Pacific Region Archaeologist, Gary Scholze, determined that the proposed undertaking is the type of activity that has no potential to cause effects to historic properties pursuant to 36 CFR § 800.3(a)(1). As such, Reclamation has no further obligations under Title 54 U.S.C. § 306108, commonly known as Section 106 of the NHPA.

## Indian Trust Assets Compliance

Indian Trust Assets (ITAs) are legal interests in property or rights held in trust by the United States for Indian Tribes or individuals. As indicated in Exhibit F, the proposed project activity is located within the Klamath Tribal Designated Statistical Area (TDSA). On October 31, 2017, Reclamation's KBAO ITA Coordinator, Kristen Hiatt, stated that although the proposed activity is within the Klamath TDSA, it does not appear to be in an area that would impact Indian hunting or fishing resources or water rights as the project site is not located within, or proximate to, any water conveyances, and all construction would occur within the previously disturbed context of existing utility corridors along local roadways.

EVALU	ATION OF CRITERIA FOR CATEGORICAL EXCLUSION	No	Yes	Uncertain
1.	This action or group of actions would have a significant effect on the quality of the human environment. (40 CFR 1502.3)	х		
2.	This action or group of actions would have highly controversial environmental effects or involve unresolved conflicts concerning alternative uses of available resources. (NEPA Section 102(2)(E))	х		
EVALU	ATION OF EXCEPTIONS TO ACTIONS WITHIN CATEGORICAL EXCLUSION			
1.	This action would have significant adverse effects on public health and safety.	х		
2.	This action would have significant impacts on such natural resources and unique geographical characteristics such as historic or cultural resources; park, recreation or refuge lands; wilderness areas; wild or scenic rivers, national natural landmarks; sole or principal drinking aquifers; prime farmlands; wetlands (EO 11990); floodplains (EO 11988); national monuments; migratory birds (EO 13186); and other ecologically significant or critical areas.	x		
3.	This action will have highly uncertain and potentially significant environmental effects or involve unique or unknown environmental risks.	х		
4.	This action will establish a precedent for future action or represent a decision in principle about future actions without potentially significant environmental effects.	х		
5.	This action has a direct relationship to other actions with individually insignificant, but cumulatively significant environmental effects.	х		
6.	This action will have significant impacts on properties listed or eligible for listing in the in the National Register of Historic Places ( <i>National Register</i> ) as determined by either the bureau or office. ( <i>This determination must be made</i> or coordinated with a Reclamation archeologist)	x		
7.	This action will have significant impacts on species listed or proposed to be listed, on the List of Endangered or Threatened Species, or have significant impacts on designated Critical habitat for these species.	х		
8.	This action threatens to violate Federal, State, local or Tribal law or requirements imposed for protection of the human environment.	х		
9.	This action will affect ITAs. (This determination must be completed and documented by, or in coordination with, the designated regional ITA coordinator; Policy Memorandum dated 12/15/1993)	х		
10.	This action will limit access to and ceremonial use of Indian sacred sites on Federal lands by Indian religious practitioners or significantly adversely affect the physical integrity of such sacred sites. (EO 13007)	х		
11.	This action will have a disproportionately high and adverse effect on low income or minority populations. (EO 12898)	х		

12.	This action will contribute to the introduction, continued existence, or spread of noxious weeds or non-native invasive species known to occur in the area or actions that may promote the introduction, growth, or expansion of the range of such species. <i>(Federal Noxious Weed Control Act and EO 13112)</i>	x	
Mid P	acific Region Cultural Resource Specialist concurred with Item 6.		
ITA C	Coordinator concurred with Item 9.		

# NEPA Action Recommended \[ CEC - This action is covered by the exclusion category and no extraordinary circumstances exist. The action is excluded from further documentation in an EA or EIS. Further environmental review is required, and the following document should be prepared. EA EIS Discovery Notice: In the event that any cultural and/or paleontological site (historic or prehistoric) is discovered, it shall be immediately reported to a Bureau of Reclamation archaeologist. An evaluation of the significance of the discovery will be made by the archaeologist to determine appropriate actions to be taken to prevent loss of significant cultural or scientific value. Native American Graves Protection Repatriation Act (NAGPRA) Notice: Any person who knows, or has reason to know, that they have inadvertently discovered possible human remains on Federal or Tribal lands must provide immediate telephone notification of the inadvertent discovery to the Bureau of Reclamation archaeologist at (916) 978

5040 or (916) 978-5041. Work will stop until the proper authorities are able to assess the situation onsite. This action must promptly be followed by written confirmation to the responsible Federal agency official with respect to an inadvertent discovery is on tribal lands, it must be reported to the responsible Indian tribal official. This notification is required under the Native American Graves Protection and Repatriation Act (P.L.101-60) of November 1990.

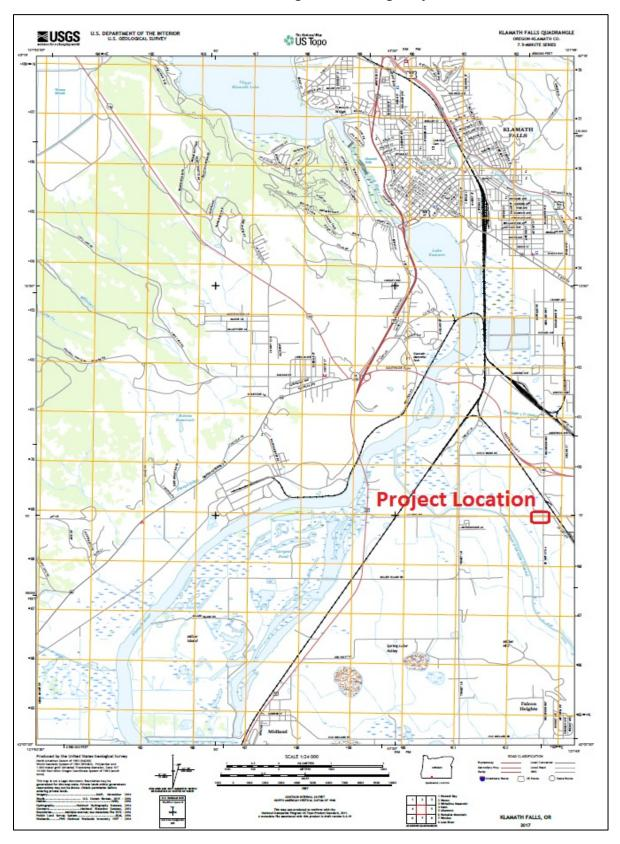
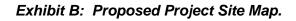
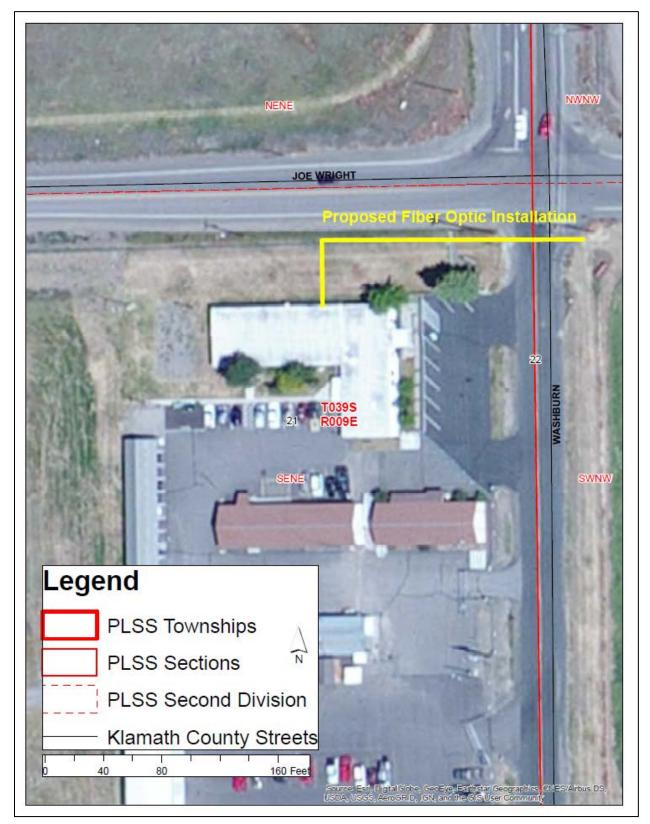


Exhibit A: USGS Klamath Falls Quadrangle Illustrating Project Location.





## Exhibit C: Klamath Basin Area Office Engineering Division Review Concurrence.

		val Request Form val for Klamath Basin Area Office proposals/projects.
**Project Leaders, please	e-mail your reque	st to: James Gale and "cc" your supervisor.
KBAO-CEC-2018-001 KBAO Compo	iter Fiber Optic Cabl	e Installation
Need By Date: As soon as possible		
Date Prepared: 10/27/2017	PROPOSING AGE	NCY/APPLICANT: KBAO
PROJECT TITLE: KBAO Computer F Installation	iber Optic Cable	REQUESTING DIVISION: KBAO ECB
LICENSE OR CONTRACT NUMBER	(if applicable):	
NATURE OF ACTION (Brief Descrip		osing to install a subterranean fiber optic line within and BAO grounds in order to improve its computer/electronic
PROJECT LOCATION (Township, R	ange & Section or X	Y cords; & 7.5 Minute USGS Quad Map Name):
7.5 MINUTE QUAD MAP: USGS Klar	nath Falls, OR	
PLSS: Southeast quarter of the nor Willamette Meridian, Klamat		ion 21, Township 39 South, Range 9 East of the e map in Exhibit A)
Latitude: 42° 9' 59.3" N Longitude: 121° 45' 27.4" W		
COST AUTHORITY NO.: WBS: RX.00120050.001930 Fund: 18XR0680A4	0	COST CENTER: 25320000
FEE OR EASEMENT: RECLAMATIC	N OWNERSHIP	•
DETAILED PROJECT DESCRIPTION	N:	
improve the office's computer/electror approximately 225' of fiber optic cable existing utility corridor along Joe Wrig	nic infrastructure. The encased within a 2" of ht Road. KBAO O&M	optic line within and adjacent to KBAO property in order to construction effort includes the installation of diameter conduit. The materials will be placed within the staff would perform construction activities within KBAO ons on the property that is located east of the KBAO
southeast corner of Joe Wright Road approximately 65' long and 2' deep) to	and Washburn Way a o the northeast corner uld subsequently be p	e to KBAO by tying into the existing service at the nd boring a passage west (below Washburn Way; of KBAO property. A 2" conduit would be routed through bulled through the conduit. An electrical service pedestal se contractor sketches in Exhibit B).
of roughly 2' depth, 120' feet to the we and fiber optic cables would then be p	est and then 40' south laced within this trend	led service pedestal, KBAO O&M staff would dig a trench, to the north wall of the KBAO north building. 2" conduit th, and a 2" diameter hole would be cut into the wall for for future routing to KBAO's server room.
PROJECT LEAD'S NAME, TITLE, A KIRK YOUNG, NATURAL R		ST, (541) 880-2589
		ec's, additional pages, or other pertinent equest if available.

BISON	Young, Brandon (Kirk) byoung@usbr.gov
nginee	ing Approval Request Form - KBAO Fiber Optic Cable Installation Project
o: "Billy, Bri	idon (Kirk) syoung@usbr.gov> Wed, Nov 1, 2017 at 1:07 P an" shollly@usbr.gov> Wed, Nov 1, 2017 at 1:07 P
Brian,	ale <jgale@usbr.gov>, Michael Zarosinski <mzarosinski@usbr.gov></mzarosinski@usbr.gov></jgale@usbr.gov>
	for that mistake. I have corrected it and have it attached here.
Kirk	
B. Kirk You Natural Res	ng ource Specialist
Bureau of R	eclamation
	sin Area Office
6600 Washb Klamath Fa	urn nay 11s, OR 97603
Phone: 541	-880-2589
Fax: 541-8	84-9053 ounq@usbr.gov
E-Mail. Dy	oung@usbi.gov
	lov 1, 2017 at 9:05 AM, Billy, Brian <bbilly@usbr.gov> wrote:</bbilly@usbr.gov>
Brandon	
Both Mil	e Z and myself reviewed the submitted document and concurred that you are approved to proceed. I do have
	e with the document. The title of the project reads: "KBAO-CEC_2017-001 Tree Removals along the A
- anal	can you please adjust this and re-submit
	can you please adjust this and re-submit.
	can you please adjust this and re-submit. I I can ink it at that time and proceed with the work.
Mike and Brian On Fri, O	
Mike and Brian On Fri, C Hello I have concu	d I can ink it at that time and proceed with the work. Det 27, 2017 at 1:36 PM, Young, Brandon (Kirk) <byoung@usbr.gov> wrote:</byoung@usbr.gov>
Mike and Brian On Fri, C Hello I have concu questi Thank	d I can ink it at that time and proceed with the work. Dct 27, 2017 at 1:36 PM, Young, Brandon (Kirk) <byoung@usbr.gov> wrote: James, Brian, and Mike, attached an approval request form for the fiber optic cable installation project. Please review and send rrence (if needed, with necessary stipulations) at your earliest convenience. Let me know if you have ons or concerns. you, Kirk</byoung@usbr.gov>
Mike and Brian On Fri, C Hello I have concu questi Thank <i>B. Kirl</i>	d I can ink it at that time and proceed with the work. Dct 27, 2017 at 1:36 PM, Young, Brandon (Kirk) <byoung@usbr.gov> wrote: James, Brian, and Mike, attached an approval request form for the fiber optic cable installation project. Please review and send rrence (if needed, with necessary stipulations) at your earliest convenience. Let me know if you have ons or concerns. you, Kirk <i>Soung</i></byoung@usbr.gov>
Mike and Brian On Fri, C Hello I have concu questi Thank <i>B. Kirl</i> <i>Natura</i>	d I can ink it at that time and proceed with the work. Dct 27, 2017 at 1:36 PM, Young, Brandon (Kirk) <byoung@usbr.gov> wrote: James, Brian, and Mike, attached an approval request form for the fiber optic cable installation project. Please review and send rrence (if needed, with necessary stipulations) at your earliest convenience. Let me know if you have ons or concerns. you, Kirk</byoung@usbr.gov>
Mike and Brian On Fri, C Hello I have concu questi Thank <i>B. Kirl</i> <i>Natura</i> <i>Burean</i> <i>Klama</i>	d I can ink it at that time and proceed with the work. Det 27, 2017 at 1:36 PM, Young, Brandon (Kirk) <byoung@usbr.gov> wrote: James, Brian, and Mike, attached an approval request form for the fiber optic cable installation project. Please review and send rrence (if needed, with necessary stipulations) at your earliest convenience. Let me know if you have ons or concerns. you, Kirk * Joung Il Resource Specialist of Reclamation th Basin Area Office</byoung@usbr.gov>
Mike and Brian On Fri, C Hello I have concu questi Thank <i>B. Kiri</i> <i>Natura</i> <i>Burean</i> <i>Klama</i> 6600	d I can ink it at that time and proceed with the work. Det 27, 2017 at 1:36 PM, Young, Brandon (Kirk) <byoung@usbr.gov> wrote: James, Brian, and Mike, attached an approval request form for the fiber optic cable installation project. Please review and send rrence (if needed, with necessary stipulations) at your earliest convenience. Let me know if you have ons or concerns. you, Kirk * Joung Il Resource Specialist of Reclamation th Basin Area Office Washburn Way</byoung@usbr.gov>
Mike and Brian On Fri, C Hello I have concu questi Thank <i>B. Kirl</i> <i>Natura</i> <i>Burea</i> <i>Klama</i>	d I can ink it at that time and proceed with the work. Det 27, 2017 at 1:36 PM, Young, Brandon (Kirk) <byoung@usbr.gov> wrote: James, Brian, and Mike, attached an approval request form for the fiber optic cable installation project. Please review and send rrence (if needed, with necessary stipulations) at your earliest convenience. Let me know if you have ons or concerns. you, Kirk * Joung Il Resource Specialist of Reclamation th Basin Area Office</byoung@usbr.gov>
Mike and Brian On Fri, C Hello I have concu questi Thank <i>B. Kirl</i> <i>Natura</i> <i>Burea</i> <i>Klama</i> <i>6600</i>   <i>Klama</i> <i>Phone</i> , <i>Fax: 3</i>	d I can ink it at that time and proceed with the work. Dct 27, 2017 at 1:36 PM, Young, Brandon (Kirk) <byoung@usbr.gov> wrote: James, Brian, and Mike, attached an approval request form for the fiber optic cable installation project. Please review and send rrence (if needed, with necessary stipulations) at your earliest convenience. Let me know if you have ons or concerns. you, Kirk 'Joung Il Resource Specialist i of Reclamation th Basin Area Office Washburn Way th Falls, OR 97603 : 541-880-2589 iii.es of Resource Specialist</byoung@usbr.gov>
Mike and Brian On Fri, C Hello I have concu questi Thank <i>B. Kirl</i> <i>Natura</i> <i>Burea</i> <i>Klama</i> <i>6600</i>   <i>Klama</i> <i>Phone</i> , <i>Fax: 3</i>	d I can ink it at that time and proceed with the work. Dct 27, 2017 at 1:36 PM, Young, Brandon (Kirk) <byoung@usbr.gov> wrote: James, Brian, and Mike, attached an approval request form for the fiber optic cable installation project. Please review and send rrence (if needed, with necessary stipulations) at your earliest convenience. Let me know if you have ons or concerns. you, Kirk ' Joung I Resource Specialist i of Reclamation th Basin Area Office Washburn Way th Falls, OR 97603 ' 541-880-2589</byoung@usbr.gov>
Mike and Brian On Fri, C Hello I have concu questi Thank <i>B. Kirl</i> Natura Burean Klama 6600   Klama Phone, Fax: 3 E-Mail	11 can ink it at that time and proceed with the work. Dot 27, 2017 at 1:36 PM, Young, Brandon (Kirk) <byoung@usbr.gov> wrote: James, Brian, and Mike, attached an approval request form for the fiber optic cable installation project. Please review and send rrence (if needed, with necessary stipulations) at your earliest convenience. Let me know if you have ons or concerns. you, Kirk ' Joung Il Resource Specialist of Reclamation th Basin Area Office Washburn Way th Falls, OR 97603 : 541-880-2589 i41-884-9053 : byoung@usbr.gov</byoung@usbr.gov>
Mike and Brian On Fri, C Hello I have concu questi Thank <i>B. Kirl</i> Natura Burea Klama 6600 Klama Phone Fax: 3 E-Mail	I I can ink it at that time and proceed with the work. Dct 27, 2017 at 1:36 PM, Young, Brandon (Kirk) <byoung@usbr.gov> wrote: James, Brian, and Mike, attached an approval request form for the fiber optic cable installation project. Please review and send rrence (if needed, with necessary stipulations) at your earliest convenience. Let me know if you have ons or concerns. you, Kirk 'Joung I Resource Specialist of Reclamation th Basin Area Office Washburn Way th Falls, OR 97603 : 541-880-933 : byoung@usbr.gov</byoung@usbr.gov>
Mike and Brian On Fri, C Hello I have concu questi Thank <i>B. Kirl</i> Natura Burea Klama 6600 Klama Phone. Fax: 3 E-Mail	I I can ink it at that time and proceed with the work. Dct 27, 2017 at 1:36 PM, Young, Brandon (Kirk) <byoung@usbr.gov> wrote: James, Brian, and Mike, attached an approval request form for the fiber optic cable installation project. Please review and send rrence (if needed, with necessary stipulations) at your earliest convenience. Let me know if you have ons or concerns. you, Kirk 'Joung I Resource Specialist of Reclamation th Basin Area Office Washburn Way th Falls, OR 97603 : 541-880-933 : byoung@usbr.gov</byoung@usbr.gov>

## Exhibit D: Federally listed Endangered, Threatened, and Candidate Species that May Occur within Klamath County and near the Proposed Project Location.

	FISH AND WI Klamath Falls Fis 1936 California Avenue, (541) 885-8481	Artment of the Interior LDLIFE SERVICE sh and Wildlife Office Klamath Falls, Oregon 97601 FAX (541)885-7837 @fws.gov	FISH & HEREITER SERVICE
		CANDIDATE SPECIES THAT MATH COUNTY, OREGON	
Chatana E-			
Phylum	idangered Common Name	Scientific Name	Critical Habitat
Fish	Lost River sucker	Deltistes luxatus	Designated
Fish	Shortnose sucker	Chasmistes brevirostris	Designated
Mammal	Gray wolf	Canis lupus	0
Plant	Applegate's milk-vetch	Astragalus applegatei	
Plant	Greene's tuctoria	Tuctoria greenei	Designated
с., <b>т</b>			
Status: Th Phylum	Common Name	Scientific Name	Critical Habitat
<u>F nyium</u> Bird	Northern spotted owl	Strix occidentalis caurina	Designated
Bird	Yellow-billed cuckoo (Western DPS)	Coccyzus americanus occidentalis	Proposed
Fish	Bull trout	Salvelinus confluentus	Designated
Amphibian	Oregon spotted frog	Rana pretiosa	Designated
Plant	Slender Orcutt grass	Orcuttia tenuis	Designated
Status: Pr	oposed Common Name	Scientific Name	Colden Habler
Phylum Mammal	Wolverine		Critical Habitat
Ivianunai	worverme	Gulo gulo huscus	
Status: Ca	ndidate		
Phylum	Common Name	Scientific Name	
Plant	Whitebark Pine	Pinus albicaulis	
Undated Au	must 16 2017		
Updated Au	gust 16, 2017		

Exhibit E: National Historic Preservation Act (Public Law 95-515), Section 106 Coordination and Consultation.

## CULTURAL RESOURCES COMPLIANCE Division of Environmental Affairs Cultural Resources Branch (MP-153)

MP-153 Tracking Number: 18-KBAO-019

Project Name: KBAO Computer Fiber Optic Cable Installation

NEPA Document: CEC

NEPA Contact: Kirk Young, Natural Resources Specialist

MP 153 Cultural Resources Reviewer: Gary Scholze, Archaeologist

Date: October 25, 2017

Reclamation proposes to install an underground fiber optic line within and adjacent to the Klamath Basin Area Office (KBAO) property in order to improve the office's computer/electronic infrastructure. The construction effort includes the installation of approximately 225' of fiber optic cable encased within a 2" diameter conduit. The material will be placed within the existing utility corridor along Joe Wright Road. The fiber optic line will be placed within the same corridor as a previous sewer line project (09-KBAO-139) that was reviewed under Section 106 previously. The installation of this fiber optic will be placed within the fill of the previous project.

Reclamation determined the proposed action constitutes a Federal undertaking, as defined at 36 CFR § 800.16(y), that has no potential to cause effects to historic properties pursuant to 36 CFR § 800.3(a)(1). As such, Reclamation has no further obligations under Title 54 U.S.C. § 306108, commonly known as Section 106 of the National Historic Preservation Act (NHPA). The proposed action will not have significant impacts on properties listed or eligible for listing in the in the National Register of Historic Places.

This document conveys the completion of the cultural resources review and NHPA Section 106 process for this undertaking. Please retain a copy of this document in the administrative record for the proposed action. Should changes be made to the proposed action and the fiber optic installation location change, additional NHPA Section 106 review, possibly including consultation with the State Historic Preservation Officer, may be necessary.

1

## Exhibit F: Coordination and Collaboration with Indian Trust Assets.

	Indian Trust Assets Request Form (MP Region)
Submit your request to Deputy Regional Reso Date: 10/27/2017	o your office's ITA designee or to MP-400, attention urces Manager.
Date: 10/2//2017	
Requested by (office/program)	Kirk Young, Natural Resource Specialist, KBAO
Fund	18XR0680A4
WBS	RX.00120050.0019300
Fund Cost Center	25320000
Region # (if other than MP)	
Project Name	KBAO Computer Fiber Optic Cable Installation
CEC or EA Number	KBAO-CEC-2018-001
Project Description (attach additional sheets if needed and include photos if appropriate)	KBAO is proposing the installation of an underground fiber optic line within and adjacent to KBAO property in order to improve the office's computer/electronic infrastructure. The construction effort includes the installation of approximatel 225' of fiber optic cable encased within a 2" diameter conduit. The materials will be placed within the existing utility corridor along Joe Wright Road. KBAO O&M staff would perform construction activities within KBAO property while a contractor would perform construction activities within KBAO property while a contractor would perform construction activities within KBAO property while a contractor would supply the necessary electrical service to KBAO by tying into the existing service at the southeast corner of Joe Wright Road and Washburn Way and boring a passage west (below Washburn Way; approximately 65' long and 2' deep) to the northeast corner of KBAO property. A 2" conduit would be routed through the passage and fiber optic cables would subsequently be pulled through the conduit. An electrical service pedestal would be installed at this point to allow for future access. Within KBAO property, and from the newly contractor-installed service pedestal, KBAO O&M staff would dig a trench, of roughly 2' depth, 120' feet to the west and then 40' south to the north wall of the KBAO north building. 2" conduit and fiber optic cables would then be placed within this trench, and a 2' diameter hole would be cut into the wall for inserting the conduit and fiber optic cables into the building for future routing to KBAO's server room.
*Project Location (Township, Range, Section, e.g., T12 R5E S10, or Lat/Long cords, DD-MM-SS or decimal degrees). Include map(s)	KBAO PLSS Location: Southeast quarter of the northeast quarter of Section 21, Township 39 South, Range 9 East of the Willamette Meridian, Klamath County, Oregon (see map in Exhibit A). KBAO Approximate Coordinates: Latitude: 42° 9' 59.3" N Longitude: 121° 45' 27.4" W

Indian Trust Assets Request Form 2015 (04-13-2015).docx

Page 1 of 4

KIRK YOUNG 10/27/201 Printed name of preparer Date **ITA Determination:** The proposed KBAO Computer Fiber Optic Cable Installation activity is located within the Klamath Tribal Designated Statistical Area (see attached image in Exhibit B). Although the proposed activity is within the Klamath Tribal Designated Statistical Area, it does not appear to be in an area that will impact Indian hunting or fishing resources or water rights as the project site is not located within, or proximate to, any water conveyances. Additionally, the resultant impacts are expected to be insignificant in nature as the proposed activity occurs within the previously disturbed utility corridor along local roadways. It is reasonable to assume that the proposed action will not have any impacts on ITAs. Signature Printed name of approver Date Indian Trust Assets Request Form 2015 (04-13-2015).docx

