Appendix C Written Comments and Public Hearing Transcripts

Folsom Dam Safety/Flood Damage Reduction Action Draft Environmental Impact
Statemont/Draft Environmental Impact Report (DEIS/DEIR)
Nome: HRIS HODGES Affiliation: BROTHERS BOAT
Address: 7343 Home Lew use Plaza, Spenmano, (A 9582)
/ I would like to speak
i would like my comments to be read aloud
World like to comment on the impact of Clasing Tolson Point to the asces of
Clasing poison Point to The lisers OF
Please continue on the reverse side if needed



Folsom Dam Safety/Flood Damage Reduction
Statement/Draft Environmental Imp

Name: Bill Wat	5011	Affiliatio
Address: 200 Work	St. Folso	on 456 30

I would like my comments to be read aloud

I would like to speak



Bill Watson Vice President Government Affairs

200 Wool Street Folsom, CA 95630-2549 (916) 247-9272 Fax (910) 985-4117 Invature #FellorerChamber.com

Comment:

1. We ask that Mitagahair of the effects on recreation, equially at Falson faint; but made, Fointly buting the barrowing and Crueling operations away from the policierase.

2. We ask that the somewall period be extended.

5. It would like a precentation from the Europe Cary & our board on the most fidure.

Please continue on the reverse side it needed

Folsom Dam Safety/Flood Damage Reduction Action Draft Environmental Impact
Statement/Draft Environmental Impact Report (DEIS/DEIR)

Name: STEVE Howard Affiliation: SACRAMENTO VALLET MARINE DEALERS

Address: 5322 STATE 7343 HOME Leisure plaze

SACRAMENTO CA 95823

I would like to speak

I would like my comments to be read aloud

Comment:

Please continue on the reverse side if needed



Folsom Dam Safety/Flood Damage Reduction Action Draft Environmental Impact Statement/Draft Environmental Impact Report (DEIS/DEIR)

Address:	<u></u>	<u> </u>	<u> </u>	
I would like to speak				
. I would like my comm	ents to be read aloud			
Comment:			•	
		<del></del>		



SPEAKER CARD Dist on Community

Folsom Dam Safety/Flood Damage Reduction Action Druft Environmental Impact Statement/Draft Environmental Impact Report (DE!S/DEIR)
Name: Russe & Harrington Affiliation: Cut Water Assaclation
Address: 1521 I Street Sacramento CA 95814
I would like to speak
I would like my nomments to be read aloud.
Comment: 1) Reclamation and the Corps of Engineers need to engage in a
1) Reclamation and the Corps of Engineers need to engage in a public review process PRIOR to finalizing a Flood Control / Salety of
Dame cost abjection 2) The Dam Raise component should be exclusively appointed to Flood Control
Please continue on the reverse side if needed

Folsom Dam Safety/Flood Damage Reduction Action Draft Environmental Impact

Statement/Draft Environmental Impact Report (DEIS/DEIR)

Name: Keon! Almeida Affiliation: £DIT Resident

Address: 1928 Lake hills Dr., &DIT, CA 95762

[X] I would like to speak

[X] I would like my comments to be read aloud

Comment:

On behalf of my neighbors I would like

to request that the detailed maps showly

the high water level be posted to the

web as net all could attend Several

proper that him my neighborhood will be

the proper that high water level he the event of

Pledso confinue on the reverse side if needed a storm.

Real extente Owners hip Maps sharts 1717



Folsom Dam Safety/Flood Damage Reduction Action Draft Environmental Impact Statement/Draft Environmental Impact Report (DEfS/DEIR)

Name: VICTOR PSECERAL Affiliation: RESIDENT
Address: 105 SANGORN CIT
I would like to speak
I would like my comments to be read aloud
Comment:
I fover the proposed charger - (spilling, increased take councily) but I strongly oppose the clusing of Follow Point as a superior
but I strongly oppose the clusing of Foliam Point as a support
for construction purposes
Please continue on the reverse side if needed

COMMENT CARD
Folsom Dam Safety/Flood Damage Reduction Action
Draft Environmental Impact Statement/Endeamilental Impact Report (Deaf) EIST/IR)

The public is invited to provide comment on the Folsom Dam Safety/Flood  Damage Reduction Action Draft Environmental Impact Statement/Draft
Environmental Impact Report.
DATE: 1/10/07
NAME: CLUST SLOYI) ADDRESS: 3761 REGICLE ED RECA 95742
ADDRESS: 3761 Registe 60 CC, CA 95742
TELEPHONE: 916/638/8208
E-MAIL: CHETE TOAT RECYCLING-COM
COMMENT: THEY DOPOSED CLUSER UN Affect
NOT only THE trueshate Sullhand
ANAS IN THE LOSS OF TARA SIZE
VENENIA COENIATED By THE KECKEATHONAL
USUS. IT WILL ALSO BE LAWISLATING
to the vacue so shy in The
Social mento Ayu Sirwally Ales
The Loss of River To THESE
DISILUSS WIN RE GRATY fell by
most and some may over be
Closer. If There is on Althurtun
I Solve We Start & Toplote 11
- L Say

THANK YOU FOR YOUR PARTICIPATION









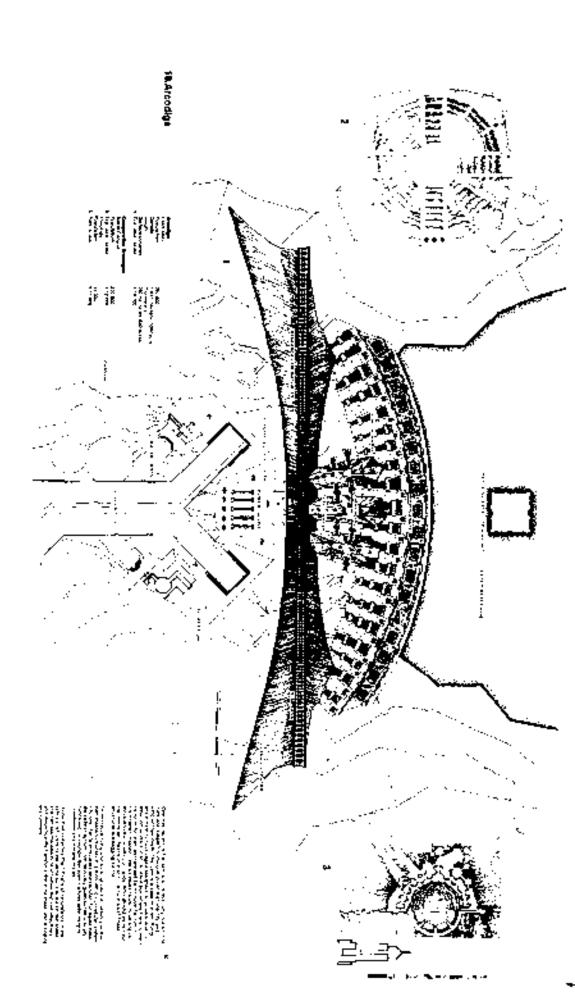
の ないのかの では、



Folsom Dam Safety/Flood Damage Reduction Action Draft Environmental Impact Statement/Draft Environmental Impact Report (DEIS/DEIR)

Name: Elinar Brady Affiliation: Proposty amore
Address: 1410 Lake Halls Dr. El Dorado Hills CA 90762
would like to speak
would like my comments to be read aloud
I am concerned about the nessibility of Maising the
I am concerned about the possibility of Majsing the dam level above the 3/2ft tevel currently proposed since this will impact my property and affect its value.
this will impact my property and affect it's value.
Please continue on the reverse side if needed

Folsom Dam Safety/Flood Damage Reduction Act
Statement/Droft Environmental Impa
Name: Alfred P. B. II Affiliation: Secretary, CA 95864-2728
Address: 1418 Gladstore Drive , Sac State, (916) 42-7633
I would like to speak
I would like my comments to be read aloud
Comment:
Build the Anhara Dam and don't waste any more time of money on a temporary fix.
- any more time of money on a tempany tix.
Please continue on the reverse side if needed



# COMMENT, CARD

Folsom Dam Safety/Flood Damage Reduction Action

Druft Environmental Impact Statement/Environmental Impact Report (Draft EIS) IR)

The public is invited to provide comment on the Folsom Dam Safety/Flood Damage Reduction Action Draft Environmental Impact Statement/Draft Environmental Impact Report.

DATE: 1-10-07


NAME: CRACL SAMES / BROTHLES BOATS

ADDRESS: 1450 FOLSOM AUGURA ROAD

FOLSOM, OR 95650

TELEPHONE: 916/981.1704

E-MAIL: CISAMES CA & Ast. com



COMMENT:	ALTHOUGH	A 1T	APPCACE	_NEL	LES NA	70	<b>512</b> 00	t c
BOAT	LAUNCHIN	PACIN		いりかにか	15	<u>8</u> 4 1	Pe54: Buc	TD
EMLAG	LGC THOSE	MELAS	THAT	with	£1,w	15.0	Aven	<b>NGIA</b>
704	THE PUBLI	<u> </u>	PRAW /	THEIR	VIEW	1614	- TRA	une ?
<b>784</b>	FUBLIC W	<u> 501</u>	1 m	> £ 424	70	Lone	H44	[pit]
Fox	LNoneH (No.	<b>5</b> ≥ 7	KNOWIN	<u> </u>		No.	LAUNCH	<b>₹</b> ₩ <b>©</b>
310#s	***** <u>0</u>	en, con	اساسا	رديدوب	7114	~*	LATIN	I'M P NET
<u> </u>	ELICOL THIS	1444647	must w		₩07	0414	٥,	^
Goor	+	э <del>т Ор</del> с	EADL.	<b>∆</b> ∗∓ <u>S</u>	Henry	THE	PUBLIC	THUM
LICES	Tues Courses	LE4175	Mes 541	yı. Ne	k maw i	tbu t		
						7.0	ANN Y	00 FIL
						400	K NG	test 102
						~**		1









### COMMENT.CÁRD

Folsom Dam Safets/Flood Damage Reduction Action

Draft Environmental Impact Statement/Environmental Impact Report (Draft EISTEIR):

The public is invited to provide comment on the Folsom Dam Safety/Flood Damage Reduction Action Draft Environmental Impact Statement/Draft Environmental Impact Report.



Major Comons I hors:

Loss of cropice 94055 for the thospores of

feegle those Coll Folgon this lance Cope.

Loss of Levince to Comparies that depend on the

Use of Folgon Cope, who have gloways Supported

the Cope. The forth of Folgon and outlying grows

that will not be able to take part of

the words and beauty of Folgon Cope: The

Overall Coss of interest into the up of Folgon

Loke and the activities Such as booking that

have helped make Folgon the city it is below

Please leave out Book formities that build star

Aumories on the looke!

THANK YOU FOR YOUR PARTICIPATION

The loss of Levinoc to the Boot distus on the

## COMMENT CARD

Folsom Dam Safety/Flood Daniage Reduction Action
Drug Environmental Impact Statement/Endironmental Impact Report (Draft Else LIR)

The public is invited to provide comment on the Folsom Dam Safety/Flood Damage Reduction Action Draft Environmental Impact Statement/Draft Environmental Impact Report.

DATE: 1-10-02 NAME: Ten Christinson

ADDRESS: 2030 Salmen Falls Rd.

TELEPHONE 916-933-1300 916 284-9444

E-MAIL: KENC568@SBCGLOBAL. NET



Revine. I manage Folsom have Marina at Browns
Revine. I just wanted to point out that if
you have extra material and are looking for
as place to store it we could spire use it.
We really need an earth breakwater at the
marine so we would be able to increase
the moreomore of sleps and to better protect
all the boats. We surrently have one breakwa
on me side of the entrance, but need to have
Them on both side. Our surrent breakwater
goes under at elevation 450 and miles to be









## COMMENT, CARD

Folsom Dam Safety/Flood Daniage Reduction Action
Draft Environmental Impact Statement/Environmental Impact Report (Draft ElseLIR)

The public is invited to provide comment on the Folsom Dam Safety/Flood Damage Reduction Action Draft Environmental Impact Statement/Draft Environmental Impact Report.

DATE: .	1-9 <i>-0</i> 7
ADDRESS:	James Clayburn 1078 Pietail Cir.
	6 Som 95630
TELEPHON	F: 916-294-0130
E-MAIL:	james & full moon casino.com



comment: I am fully on board with The project and why we are doing it, however I have a large concern about the closure of Folson Point Recrussion areas without providing an afternak coption other Than buerflow to brank bougar bowers laving for boot laurch, The lake founders are already overly cowhell in The summer months and there should be on although option to closing to have should be on although option to closing to be providing an although consider not closing it or providing an although laurch facility in the Interim. I live only play in Folson, if I could Play here only pure it makes me think it is time to move to









# (10)

#### **SPEAKER CARD**

Folsom Dam Safety/Flood Damage Reduction Action Draft Environmental Impact

Statement/Draft Environmental Impact Report (DEIS/DEIR)

Name: MIKE Coffman Affiliation: Resident of Folsom

Address: 15 2 Keller Cir macaffmanCJPS. NET.

I would like to speak

I would like my comments to be read aloud

Comment:

Marman Island Aux Dam (caffer Dam) 1s a

ticking Sants. Not only 1s if on an old river stal

(non-Salid Toundation) but it is an Inter an earliquety
fault. MIHD is know to have a seepoge issue.

Adding increased pressure upon MIHD will only make
the problem warse. Why canting with this project?

Please continue on the reverse side if needed

Like results of the engineering Study 6 be Conducted

# COMMENT CARD

Folsom Dam Safety/Flood Damage Reduction Action

Draft Environmental Impact Statement/Environmental Impact Report (Deaft EIST.) R.

The public is invited to provide comment on the Folsom Dam Safety/Flood Damage Reduction Actron Draft Environmental Impact Statement/Draft Environmental Impact Report.

DATE: 1/10/07

NAME: ELICKA COOKEY

ADDRESS: 10+ LUTLLOWCREEK AN.

FOTSOM, CA
TELEPHONE: (916) 351-5615

E-MAIL: EACODRESS CONNOCOST. NET.



COMMENTE AS A 10 year resident of first som, of Unil mot stand by Silantely and allow the iny main source of recreation and a huse draw to young formules in the area to be shut asion for 7-years follow to a large lake, Type of a source of the public, imake use by it for stowed the public, imake use by it for stowed what work lames that yould mot lames the cold. If am absolutely opposed to closing Dejke 8 to 7 years or 1 year I wand another option,









# COMMENT CARD Folsom Dam Sufery/Flood Damage Reduction Action

Folsom Dam Sufety/Flood Damage Reduction Action

Draft Environmental Impact Statement/Environmental Impact Report (Draft EIS/ICIR)

The public is invited to provide comment on the Folsom Dam Safety/Flood  Damage Reduction Action Draft Environmental Impact Statement/Draft  Environmental Impact Report.
DATE: 1/1./07  NAME: DUANE COORE,  ADDRESS: /OY WILLOW Creek DR.
TELEPHONE: 916 351 5615 E-MAIL: de cooney @ Goncust. Ner.
COMMENT: FIND AN AUTERNATIUE TO CLOSING  Dyke 8 / Forsom POINT For 7 YEARS, DO NOT  CLOSE DYKE 8.
That you

THANK YOU FOR YOUR PARTICIPATION









, the real party of the control of t



Folsom Dam Safety/Flood Damage Reduction Action Draft Environd Statement/Draft Environmental Impact Report (DEIS/DEI Sports, Boat & Nome: Jan Cornell Affiliation: Spots, Boat ian Cornell Address: POBGK 1011, Fair Oaks CA 95628-1011. President PO Box 1011 t would like to speak Fuir Qubs, CA 95628-1011 (216) 965-9653 I would like my comments to be read aloud (888) 662-8924 Tolli Free (916) 965, 1706 Fax (888) 837-6559 fol: Free Fax Comment: Kornell@Coinel(Exposition) com SU PPORT FLOUD CONTAIN NEW TURT, BUT OBJECT TO CLUSURE OF FOURH WAYER ROZANTOWN AR DUPING CONSTRUCTION Please continue on the reverse side if needed

AMA

#### SPEAKER CARD

Folsom Dam Sofety/Flood Damage Reduction Action Draft Environmental Impact
Statement/Draft Environmental Impact Report (DEIS/DEIR)

Name: Cinda Dulgar Affiliation Sacramento State Aquati
Address: 1901 Hazel Aux Gald River Ca 956 76

I would like to speak
I would like my comments to be read aloud

Comment:

"A Family that plays together, stays together"

families in the saken, I Broado Hills Area value the opportunity to spend quality time on the water as a family to sail, Swim, pienic, ski, Fish etc. This project will will displace lecreation users for 5-8 years that is an entire phase in a families like. If access is Places continue on the reverse side it needed not be able,

It is our request to look into other options for storage and rock cruiding - and not megitively effect recreation on Folsom take by limiting access to the recreating remningly

Folson Dam Sufety/Flood Damage Reduction Action Draft Environmental Impact
Statement/Draft Environmental Impact Report (DEIS/DEIR)

Mame: KRIS GARDA/SE Affiliation: Nest deat

Address: 205 Willow Neels Ar

I would like to speak

I would like my comments to be read about

Comment:

The Impact of Folson Point in being week

Ausgrang area would be great for

Ausgran Like

Neel to decide an another Rhying area.

Too long of Clarke Risk

Please continue on the reverse side it needed

### COMMENT CARD

Folsom Dam Safety/Flood Damage Reduction Action
Draft Environmental Impact Statement/Environmental Impact Report (Draft Elswelk)

The public is invited to provide comment on the Folsom Dam Safety/Flood Damage Reduction Action Draft Environmental Impact Statement/Draft Environmental Impact Report.

DATE: 110007 \_\_\_\_\_

ADDRESS: 4137 Yack+Harbor D.F.

IELEPHONE: 209-992-9985

E-MAIL: MARINET PAGINAPAC, COM



the surrounding community at the top of priority list. Keep the flow of the land when the land, plus visitors flowing when the project begins. Enough has happened already with the closure of the dam road, Don't hurt the liverhood's of these people anymore than what they're been subjected to already.











Folsom Dam Safety/Flood Damage Reduction Action Draft Environmental Impact Statement/Draft Environmental Impact Report (DEIS/DEIR)

Name: Robert Giacometa Affiliation: Frdivided / BOSINGS
Address: 102 WIN WAY LT
U would like to speak
1 would like my comments to be read aloud
I ABJECT to CLOSING OF FOLSOM PT- This
the Recreational opportunities for the citizens
of Follow. I have a Fishing guide SCRULUC
Closing Follow PT. Also, I purchased my Hume
because of the Claseress to the Parker, by classing

# COMMENT CARD 3

Draft Environmental Impact Statement/Environmental Impact Report (Draft EISTER)

The public is invited to provide comment on the Folsom Dam Safety/Flood Damage Reduction Action Draft Environmental Impact Statement/Draft Environmental Impact Report.
DATE: 1.10.07  NAME: PATRICIA GEBS  ADDRESS: 5725 / ARE FOREST DE
FELEPHONE:
COMMENT:  Please dentify any changes to the  current take line sucrounding Falson  Lake as these changes relate to the  vacious proposed alternative  please provide this information or applicably shains
the contour lines around the lake of the correct the
- Please identify any changes to trail
This meeting was informative.











Folsom Dam Sofety/Flood Damage Reduction Action Draft Environmental Impact
Statement/Draft Environmental Impact Report (DEIS/DEIR)

Name: McCNeffe GOOCh Affiliation: Self

Address: 489 MULLY Street Folding

I would like to speak

I would like my comments to be read aloud

Comment: 00 Not WANT Foliom Rounf

Refer to Cloted de hecsec tonal

Alternative Seve year = (Diver)

lease continue on the reverse side if needed

COMMENT CARD
Folsom Dam Sufety/Flood Damage Reduction Action
Draft Environmental Impact Statement/Environmental Impact Report (Death EISTER)

The public is invited to provide comment on the Folsom Dam Safety/Flood  Damage Reduction Action Draft Environmental Impact Statement/Oraft  Environmental Impact Report.
NAME: Melissa Green ADDRESS: 105 Evelund Ut. Folsom, AT
TELEPHONE: 918 985-6212
E-MAIL:
COMMENT. Project is needed but must be
done buthout denuine public access
to current facilities at Folson like.
including Folsom Point and Beals.
Long term (move than one year) denial
of access depresses home valves
and is unacceptable.
<del></del>











Folsom Dam Safety/Flood Damage Reduction Action Orafi Environmental Impact Statement/Draft Environmental Impact Report (DEIS/DEIR)

Name: Strate Graffath Affiliation:
Address: Po En 1058 Lit Coln
I would like to speak
[ I would like my comments to be read aloud
Comment: 7 See also specker
Concerns traits ix estored to current use by historis
of workers public during construction recommended
3) warning System Stichas 200 Siren
water flow won't accidently drown annous
Water flow won't accidently drown anyone Please continue on the reverse side it refeded

Folsom Dom Safety/Flood Dumage Reduction Action Dreft Environmental Impact Statement/Draft Environmental Impact Report (DEIS/DEIR)

Name: Robert G Holderness Affiliation: Follow Townin Burn
Address: 80 Am Painting # (18 Forson
1 would like to speak
I would like my comments to be read aloud
Comment:
Please continue on the reverse side if needed

COMMENT CARD

Folsom Dam Safety/Flood Damage Reduction Action

Draft Environmental Impact Sunement/Environmental Impact Report (Draft Els) (1R)

The public is invited to provide comment on the Folsom Barn Safety/Flood
Darmage Reduction Action Draft Environmental Impact Stalement/Draft
Environmental Impact Report.
DATE: 10 Jen. 07
NAME: Charles A. Nigory
ADDRESS: 188 Stone Hill Dr. Folsom, Ca
95630
TELEPHONE: (916) 983-9780
E-MAIL: CANWISLE CS. Com
COMMENTE Need more access, not less. Please do
the Project(s), But we'd very much like
access, to the lette, More not less.
•
Then Ks
And wid like access acress on the Dem Road
until the new bridge is built.
Thank You very much.

THANK YOU FOR YOUR PARTICIPATION









**では、「日本の時間の大田本州の日本の人」** 

### COMMENT, CÁRD

Folsom Dam Safety/Flood Danidge Reduction Action

Deaft Environmental Impact Statement/Environmental Impact Report (Draft EISÆIR)

The public is invited to provide comment on the Folsom Dam Safety/Flood Damage Reduction Action Draft Environmental Impact Statement/Draft Environmental Impact Report.

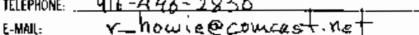
DATE: Son 10.2007

NAME: Rence Howse

ADDRESS: 2309 H St.#C

Sacramento, CA. 95816

TELEPHONE: 916-446-2836





CASE O







Roberto CA. 95816

Place Stamp Here

Shawn Oliver Bureau of Reclamation Central California Area Office 7794 Folsom Dam Road Folsom, CA 95630

Cont ) done wisaln, scientifically and with enhancements
to the Criparian helpitate and surrounding
Sorests. I sit on the Boards of Golden Sierran
a 501(c) 3 organization dedicated to anvisonmental
antiencements and ecosystem repodlencing.
Thuk you

Thuk you

The Proposed Prograts.

### 9

### SPEAKER CARD

Statement/Draft Environmental Impact Report (DEIS/DEIR)  Name: Revee Howie Affiliation: Golden Sierra (Bourd Remore  Address: 2309 H Sat # ( Sacvamento CH 95816)  I would like to speak  I would like my comments to be read aloud  Comment:  The existing main dam gates need to be repaired  or replaced to solve the Slood danger  2) A bridge across the larg could all eviate traffic and address  the security territy danger  3) The fungern Dam count of MUCH hetter Selving a  Please continue on life reverse side it needed	Folsom Dam Safety/Flood Damage Keduction Action Droft Environmental Impact
Address: 2309 H St. # ( Sacramento CA 95816  Twould like to speak  Twould like my comments to be read aloud  Comment:  The existing main dam gates need to be repaired  or replaced to solve the Slood danger  2) A bridge across the large could all evide tradicional address  the sociation terresist danger  3.) The Aubign Dam would be a Mich better selution a  Could be done with ecosystem readences.	Statement/Draft Environmental Impact Report (DEIS/DEIR)
I would like to speak  Comment:  The existing main dam gates need to be repaired  or replaced to solve the Slood danger  2) A bridge across the large could all evicte traffic and address  the security territy danger.  3.) The hubyen Dam would be a MUCH heter selvious &  Could be done with every an relations.	Name: Rence Howie Affiliation: Golden Sierra (Burd Konley
Comment:  The existing main dam gates need to be repaired  or replaced to solve the flood danger  2.) A bridge across the large could all eviste traffic and address  the society terrerist danger.  3.) The fungen Dam would be a MUCH better solution of  Could be done with every an revalence of	Address: 2309 H St. #C Sacramento CA 95816
The existing main dam agtes need to be repaired  or replaced to solve the Slood danger  2) A bridge across the large could all everte tradic and address  the security terrefict danger  3.) The Hubyen Dam would be a MUCH better selection of  Could be done with every an revalueira.	would like to speak
The existing main dam gates need to be repaired or replaced to solve the Stood danger  2.) A bridge across the large could all evicte traffic and address the security territy danger.  3.) The Aubigan Dam would be a Mich better selection of Could be done with every our repalacing.	would like my comments to be read aloud
2.) A bridge across the large could all everte tradicional address  the security terrerict danger.  3.) The Auburn Dam would be a MUCH better selection of  Could be done with exercise our resolutions.	Comment:
3.) The Aubyrn Dam would be a MUCH better selvion a  Could be done with exercise our revolucion.	or replaced to solve the stood danger
3.) The Amburn Dam would be a Much better selection of	
	3.) The Aubyrn Dam would be a MUCH better selvion a

### J/. SPEAKER CARD

Folsom Dam Safety/Flood Damage Reduction Action Draft Environmental Impact Statement/Draft Environmental Impact Report (DEIS/DEIR)

Name: _	C-~e	L SAM	<b>-</b>	Affiliatio	on: E	170 St	4c4E	130	
Address:	7450	Folsom	AUBN AA	, Ro	- Maria /	F012	0m ·	<u>_</u>	45430
[] Iwo	uld like to	speak							
<u>√</u> iwo	old like m	y comments t	lo be read al	oud			,		
Commer		V6005T	End a refer	<u> يا يا</u>	W 1~323	ım	PROV	اسد	THE
EXIS	* 1 m L 1	AURILAGIA	ليمامه د	<u> </u>	ACILO		<u>†o</u>	Nee by	-
<u> </u>	many	BOATEL	N3 POL	3100	<u> 30 y q</u>	144	7 145	<u> </u>	CREATION
SEA	3414	وبا يربيرة	ura Arra	146.4	* 0		•	ta m 4	<u> </u>
<u> </u>	للز هابلا للأولان	* F**	P	, asc		· ·			
		* Pjense	cominue en l	he reven	se side if	neaded			

COMMENT CARD
Folsom Dam Safety/Flood Damage Reduction Action
Draft Environmental Impact Statement/Environmental Impact Report (Draft EIS/EIR)

Damage Red	•	omment on the Folsom Dam Environmental Impact State	-		
DATE:	1/10/00 Russ KNA	<u> </u>			
	1404 LAKE EL DOMOI 549	D Hues			
E-MAIL:	Russ@1	WALME YHOMES .C			
	INENT: <u>WE PD</u> NationWate 1	efea Kinn 3. Raws 4+5.	. /\N⊃ 	STRONALY OPPOSE	
_			_		
_					
_					
_				· <u>.</u>	
_				_	









### COMMENT CARD

Folsom Dam Safety/Flood Daniage Reduction Action
Draft Environmental Impact Statement/Environmental Impact Report (Draft Elstein)

The public is invited to provide comment on the Folsom Dam Safety/Flood Damage Reduction Action Draft Environmental Impact Statement/Draft Environmental Impact Report.

DATE: 10107

NAME: 7, 18 1 Le 2, 00 NSU,

ADDRESS: 100 K SO 10 G / COLOR ST. 7-1-10 C.

TELEPHONE: 100 Tryons 1, 7-1-10 C.

E-MAIL: 1010 T. 10



COMMENT:

E have concerns regarding the

Closure of Folson Bont

Auning north on me day

Folson has alrady Expendenced

long term closure of other

fuch tainly high (Power Loude)

for 2 years There was the

Same with this continues the

Open during this continues on the

Just The remaining the planting

Man Dr. Lyne of hat Site.









COMMENT CARD
Folsom Dam Sufery/Flood Damage Reduction Action
Draft Environmental Impact Statement/Environmental Impact Report (Draft Else IR)

The public is invited to provide comment on the Folsom Dam Safety/Flood Damage Reduction Action Draft Environmental Impact Statement/Draft Environmental Impact Report.
DATE: 1/10/07  NAME: Sandy McKaig  NODRESS: 105 Excland Ct. Folson
TELEPHONE: 916-985-6272  E-MAIL McKaigs Parc Jostionedu
comment: As not much as I realize that the project (of some sort) is necessary public access to the lake at to be point should not be limited or evendenied (I would note to see Beals Pt impacted as
J really believe that there should be additional only (town only
Like) to express viewpoints, to clarify alternatives and impact, and discuss options or other solutions.  The way this project is being presented and by given only a
"comment" card to write concerns on - seems a like a done deal where decisions will be made who public opinion.











Folsom Dam Safety/Flood Damage Reduction Action Draft Environmental Impact Statement/Draft Environmental Impact Report (DEIS/DEIR)

Name: Madeleine Moseley Affiliation:
Address:
I would like to speak
I would like my comments to be read aloud
Comment:
Please continue on the reverse side if needed

### COMMENT CARD

Folsom Dam Safety/Flood Damage Reduction Action
Draft Environmental Impact Statement/Environmental Impact Report (Draft Elswis)

The public is invited to provide comment on the Folsom Dam Safety/Flood Damage Reduction Action Draft Environmental Impact Statement/Draft Environmental Impact Report.

MAKE: Gene Mounter

ADDRESS: 7450 Folsom Augurn

TELEPHONE: 916-988-1704

F.MAIL: Brompynier@ELLGrove, wet



COMMENT: Please consider Alternate constanction

Locations for Encompassing Equipmente materials

to Lessen the need for closure of pank areas,

the economic impact from closure and

Dispuption will be significant based on current

proposal, the long term cumulative negative

impact is prescally proportional to the amount

of closure and trippedon

consider: Establish alternate stocace

Tastal new ramps or Expand Existing

settale constanction to non prime serason

perelop Forum for input of new ideas pain to



FINAL DRAFT.







Folsom Dam Safety/Flood Damage  A Statement/Draft Environ	Reduction Action Draft Environmental Impact Report (DEIS/DEI	•
Name: FAUL MOYMER	Affiliation: SACRAMENTO V	ALLEY MORILLE ASSI
Address: 7450 FOLSON AUBURN R	10 Pouson car 95630	<u>916-988-1</u> 704
I would like to speak		
i would like my comments to be read	aloud	
Comment:		
. Please continue o	on the reverse side if needed	

In the interest of time, I have a prepared statement.

Good evening and thank you for hosting the Public Hearing tonight. I'm Paul Moynier, President of the Sacramento Valley Marine Association. The organization I represent has 30 Members who have boat dealerships within the greater Sacramento Metropolitan area and generate in excess of \$100 million dollars in annual sales.

Tonight....I hope to provide information that will help the Bureau of Reclamation better understand the impacts this project will have on the Boat Dealers, Merchants, City Of Folsom, Parks and Recreation.... and the local economy in the Sacramento region.

As an organization representing the recreational industry, we support properly managed valuable water resources, the flood control upgrade and the bridge crossing at Folsom Lake. It is not our desire to stop this project.....but instead help minimize or eliminate the impacts to the business community. As stated in the EIR with interpretation....this project will cause hardship on the local economy.

The City of Folsom, Eldorado Hills and the South Placer Communities use Folsom Lake as the barometer for success. The business community is directly tied to lake levels, public access, and water availability at this facility. After reviewing the EIR for this project, it suggests the closure and or partial closure of several major access points on Folsom Lake which include Folsom Point, Beales Point and Granite Bay. Closure or restriction of any access points to the lake will have significant revenue impacts on the local Boat Dealers and merchants, the City of Folsom and Parks and Recreation who solely depend on this facility for their revenue.

We ask that you allow us to provide input and include us in any way possible through focus groups to help mitigate the lost revenue exposure described in the current plan. We submit to you there are alternate options and ways to complete this project that will minimize impacts to lake access and maintain a healthy business environment for the merchants.

The following items are few suggestions that should be considered:

- Identify alternate staging areas to eliminate park access point closure.
- Minimize or restrict construction during peak summer season time.
- Construct additional lake launching access points and possibly retain after construction is complete.

These are just a few examples of alternate ways to manage this project and help minimize financial loss to the business community.

On behalf of the Sacramento Valley Marine Association, we look forward to providing input and working together to make this project business and community friendly.

Thank you for your time and consideration this evening.

Folsom Dam Safety/Flood Damage Reduction Action Draft Environmental Impact Statement/Draft Environmental Impact Report (DEIS/DEIR)

Name: Dals Pepper Affiliation:
Address: 1510 Thurman Way Folson, CA
I would like to speak
I would like my comments to be read aloud
Dis meeting was not publically announced until the day of the whething. It needs to be a rail public comment meeting and rescheduled. No propogendal!  2) There are alternatives to closur Fulson Point for 7 years.  3) There are EIR imparts that are being ignored. Traffic was and businesses will be impacted. The EIR pretty much says "who cares" (are)

The Bor should be remained the Bureau of Wreck-lamation for the damage it is doing to Folson closing the Dam Road and now Folsom Point of other lake access points.


### COMMENT CARD

Folsom Dam Safety/Flood Damage Reduction Action

Draft Environmental Impact Statement/Environmental Impact Report (Draft Els CIR)

The public is invited to provide comment on the Folsom Dam Safety/Flood Damage Reduction Action Draft Environmental Impact Statement/Draft Environmental Impact Report.

DATE:	1/10/07
NAME:	John Admiroo
ADDRES	s. 1448 Crocker Dr.
	& Dovado Hills. CA 95762
TELEPH	ONE: 916933-8860
E-MAIL:	103.48 1



comment. Lan also concerns dabout the loss of the public occurring area (observation foint) at the gouth and of the dam. That is presently in the State Park Plan as a future restainant a public piew area. I do not see any mention of this as a long-term recreational impact. Some fort of accommodation to retain this viewing area should be allowed.









### Statement to the Bureau of Reclamation

I'm John Poimiroo, Staff Commodore of the Folsom Lake Yacht Club. We are one of the oldest and largest recreational groups on Folsom Lake, having been established in 1962. Our club conducts sailing programs including races, cruises, water safety, instruction and social events on Folsom Lake. On behalf of our members, I urge the Bureau of Reclamation not to close Folsom Point during the time that Folsom Dam is being raised.

Closing Folsom Point would seriously impact Folsom and communities surrounding it, as well as public use of Folsom Lake State Recreation Area. Should the boat launch facility at Folsom Point be closed, most of the boaters who now launch at Folsom Point would shift to the next nearest launch ramp at Brown's Ravine in El Dorado Hills. There is not enough trailer parking at Brown's Ravine to accommodate this shift which now runs at capacity on most weekend days throughout the boating season. Through most of the year only one ramp is available at Brown's Ravine.

Closing Folsom Point would increase traffic both on Natoma Street and Green Valley Road. It would also discourage boaters from using Folsom Lake because of the inconvenience of long waiting times to launch, lack of parking, conflicts arising at the launch ramp because of delays and not knowing whether there will be space at Brown's Ravine to launch. Should Folsom Point be closed, reestablishing boating among those who have shifted to other recreational putsuits will take years. In the meantime, clubs such as FLYC and the marine industry in the Sacramento area will suffer and perhaps be irreparably damaged.

Alternative locations to stage construction equipment and materials exist closer to the dam than Folsom Point, such as near the intersection of the Folsom Dam Road and Natoma St. Large areas of land owned by the California Department of Corrections are accessible from Folsom Dam Road that would allow staging materials on public land closer to the dam and that would also not require that

construction traffic travel along Natoma St nor that Folsom Point be closed for nearly a decade.

So, we ask that you not close Folsom Point and avoid these negative impacts on the Folsom community and boaters.

Stota Stota	ety/Flood Damags ment/Draft Environ	mantal Impact P.	anne (DEIS/DEIR)	•
Name: JOHN PO	MIROO _	Affiliation: <u>f</u>	olsom Cake	<u>Yacht Cl</u> ub
Address: 1448 0	hocker Or.	EDH, CA	95762	
☑ I would like to spe	nak			
l would like my co	mments to be read	l aloud		
Comment:				
· · · · · · · · · · · · · · · · · · ·				
	Please continue o	on the reverse side	if needed	



Total Date Solety Floor Damage Resociate Action State Entra Control impact
Statement/Draft Environmental Impact Report (DEIS/DEIR)
Name: JON 1510 Affiliation. LESIDENT
Address: 201 Cascook Folks Duive, Folkin, CA
would like to speak
I would like my comments to be read aloud
I believe the FIR does not vertect the
to son toint and the corresponding
ECONOMIC APPOCIT ON The City of tolsom
a years It appears that to som to int
FOISON

will be shutdown of at a minimum soverely impacted. This impact must be mitigated by relocating the staging and processing crees of creating with humatris recreation areas what minimize the recreation impact and the economic convergence convergence in a termination of anty. It there are contlicts between construction had roods and process return of the public to the public tempory Bridges should be wilt are public. Tempory Bridges should be wilt are public.

### COMMENT CARD

Folsom Dam Safety/Flood Damage Reduction Action
Draft Environmental Impact Statement/Environmental Impact Report (Draft Else IR)


The public is invited to provide comment on the Folsom Dam Safety/Flood Damage Reduction Action Draft Environmental Impact Statement/Draft Environmental Impact Report.

DATE: 1-10-06 NAME: 14US & LEGOS HOY.

ADDRESS: 133 + GZERMENE Dr.

TELEDURAL (Q16) 981-7151

E-MAIL: TOOKNUP @ 160,066al net



COMMENT: Specify times of closure & Need plan for Mingate recreational i economic effects

For the community.

Your public presentation of the project highlight; the need for dam improvement last does not address community impact and the project of the project of the project of the project of the project in other areas so as so not just under the areas so as so not just under the project of the project of the project of the project in other areas so as so not just under the project of the project









# Folsom Dam Safety Flood Damage Reduction Action Deatt Last commental Impact Statement Environmental Impact Report (Draft ERACHE)

The public is invited to provide comment on the Folsom Dam Safety/Flood Damage Reduction Action Draft Environmental Impact Statement/Draft Environmental Impact Report.
DATE: Sac State Aquatic Centre
400RESS: 1701 No zel Aux  Gold River CA 95676
TELEPHONE: 916-278-2842 E-MAIL: Cindua CSUS, edu
Btdulgar @ CSUS. edu.
The Sac State Agentee Center unes Tolom Point
or a staging area for our summer youth bone St
Camp, University R.E. Classes, P.W. C. Classes and multi- Level ski classes. Tudents and part and
walk to the ski beach to meet their instructors
-No where else on the lake can accommodate our
numbers or program. Our request if to both into other options
for storage and rock anushing, and not so,
negatively offect recreation on folsom date.
by limiting access-

THANK YOU FOR YOUR PARTICIPATION





Safca



### COMMENT.CARD

Folsom Dam Safety/Flood Damage Reduction Action
Droft Environmental Impact Statement/Environmental Impact Report (Draft Elst AR)

The public is invited to provide comment on the Folsom Dam Safety/Flood Damage Reduction Action Draft Environmental Impact Statement/Oraft Environmental Impact Report.


DATE: E1-10-07

NAME: Jim Snook

ADDRESS: 731 SUTTER ST.

TELEPHONE: <u>916-985-0620</u>

MAIL: jim & snockscandies com



comment: I am extremely concerned for the impact of closing any of the public access to the lake. While the need for flood protection is agreed upon, eliminating any of the launching recreation facilities would be incredibly detrimental to thousands of boat owners.

In addition, I was disappointed to see that Economic impact was not a consideration relating to impact was not a consideration relating to impact say mitigation. This City has thousands of visitors to the lake that contribute to the local economy. Please consider how any closures to facilities would impact our city.

Jim Speak

THANK YOU FOR YOUR PARTICIPATION

Folsom, CA. 95630









# COMMENT CARD Folsom Dam Safety/Flood Damage Reduction Action

Draft Environmental Impact Statement/Environmental Impact Report (Draft EIS/E16

The public is invited to provide comment on the Folsom Dam Safety/Flood Damage Reduction Action Draft Environmental Impact Statement/Draft **Environmental Impact Report.** 

DATE: \_\_/- 10 - 0 7 NAME: JON JODGIM AN E-MAIL-



COMMENT:	FAM IN FAVOR OF IMPROVEMENTS.  MODELE TAYOR GOKING AT ANY OTHER  HERNATY SITES OTHER THAN FOLSOM DOLLT.
	would TAVOR fooking At ANY other
_A/	ternate sites other than Folsom Dout
45	the chouse of the day Rel. has
1/1	tracky significantly And Financially
Pu	t is burden on the town of to som
	d its excidents.









# COMMENT CARD - Folsom Dam Sufety/Flood Damage Reduction Action

Folsom Dam Safety/Flood Damage Reduction Action

Draft Environmental Impact Statement/Environmental Impact Report (Draft USA)(R)

The public is invited to provide comment on the Folsom Dam Safety/Flood  Damage Reduction Action Oraft Environmental Impact Statement/Oraft  Environmental Impact Report.
DATE: 1-10-06  NAME: CINDY SPEER  ADDRESS: 1109 GALSTON
TELEPHONE: 9/6 984-5678
COMMENT: Today on the News, was the first, I
Residents in Folsom not notified of This
meeting BEfore today?
Where are the pleanplive sites! We moved to Fulsom (+ USE Folsom point
every weekend during the <u>summer</u> .) Because of the access to the lake is why
we moved to this Area.
·









### COMMENT, CARD

Folsom Dam Safety/Flood Damage Reduction Action
Draft Environmental Impact Statement/Environmental Impact Report (Draft EIS) JR)

The public is invited to provide comment on the Folsom Dam Safety/Flood Damage Reduction Action Draft Environmental Impact Statement/Draft Environmental Impact Report.



comment of and a home proper in the Park Vista

reighborhood (next to the Grantle Bay entrance

of the good and would like to know how

this project well affect my property.











Folsom Dam Safety/Flood Damage Reduction Action Draft Environmental Impact Statement/Draft Environmental Impact Report (DEIS/DEIR)

Name:	Veloz Affiliation: NC	MA
Address:	<u> </u>	
U vould like to sp	peak .	
U would like my a	comments to be read aloud	
Comment:		
	Please continue on the reverse side if need	ded

### COMMENT CARD

Folsom Dam Safety/Flood Damage Reduction Action

Draft Environmental Impact Statement/Environmental Impact Report (Draft Els)(TR)

The public is invited to provide comment on the Folsom Dam Safety/Flood
Damage Reduction Action Draft Environmental Impact Statement/Draft
Environmental Impact Report.

DATE: 1-10-07

NAME: JASON ZKRCHAMI

ADDRESS: 1456 LANCE HILLS DOR

TELEPHONE: 8/6\_ 94/- 9553

E-MAIL: JASON - FARGHAMI WINTEL - COM



COMMENT: ALTA 3 TO RAISE & WATER LEVEL BY 3.5 65
IS THE RIGHT ALTERNATIVE.
ACT \$5 TO RAISE THE WATER LEVEL BY 17 FT
15 PLAIN BAD. SAFETY OF THE DAM PLUS
TOO MANGY PROJECTY TO BE EFFECTED BY 17 19
OF WATER O WHY EVEN CONCESER SUCH A BOD
_ALTERNATIVE?
ALSO HAVE AREA PHOTOS & WATER LINE INFORMATION
AVAILABLE ON A WEB PAGE FOR ALL EFFECTED GROPEST
DOWNERS TO REVIEW.
-











Folsom Dam Safety/Flood Damage Reduction Action Draft Environmental Impact
Statement/Draft Environmental Impact Report (DEIS/DEIR)
e: Taylor Zenobia. Affiliation: RES/ASYT/STUNEVT

Nome: 10460	<u>Zenobia.</u>	Affiliation: <u>K</u>	ES145+1-15	741677
Address: _Z33_	DARRINIZ	ON DR.	FOLOM	<u> </u>
would like to			•	•
would like my	comments to be rec	ad aloud		
Comment		•		
	· · · · · · · · · · · · · · · · · · ·			
		·		
<u> </u>				···
	·			
	Please continue	on the reverse side	if needed	



	Folsom Dam Safety/Floor	d Damage Reduction Action	n Draft Environmental Impact	
	/ Statement/Dro	aft Environmental Impact R	e <u>po</u> rt (OEIS/DEIR)	
Nan	10: KENT ZENOB	Affiliation:	RESIDENT	
Add	133 DAY	RENGTIN DR	FOLSOM (A	
	I would like to speak			
<b>Y</b>	I would like my comments	to be read aloud		
			•	
URS	<b>Nent E. Zenobia, PE, DEE</b> Sur or Program Manager	<del></del>		
	JPS Corporation Crewn Carporate Center			
	2870 Galenay (1864 Drom, Singe 307) Secremento: CA 95823 Fel: 910.079 (2016)			
	Diec: 916 6/9 2210 Cellifar: 916 425 0749			
	Fax 1926 679 7900 Hent JenobinGunscorp com	ontinue on the reverse side	ii aaadad	

ALT 3 (Enor) Does not mention Overlay to MEAD
Water Full of Fill to MEAD coursing
with sixt truck hours to from
Water 5 FP Water Site of conveyors bould
be cost-effective.

## Folsom Dam Safety/Flood Damage Reduction Action Draft Environmental Impact Statement/Environmental Impact Report (Draft EIS/EIR)

### **Public Meeting Speakers List**

Date: January 09, 2007 Location: Sacramento Galleria

828 I Street, Sacramento, CA 95814

	Order	Name	Affiliation
✓-	1	Chric Hodges	Brothers Boat
1-	Z	Bill warson	Folson chimbre of commune
/	3	Steve Hodger	
/	ч	Jerry Toenges	NC Power aloned
/	5	Russell Harring Ton Did Not glas and come	CUP Water association
			/ 
	1		

# REPORTER'S TRANSCRIPT OF PUBLIC COMMENTS FOR PUBLIC HEARING IN THE MATTER OF FOLSOM DAM SAFETY/FLOOD DAMAGE REDUCTION ACTION DRAFT ENVIRONMENTAL IMPACT STATEMENT/ENVIRONMENTAL IMPACT REPORT

Tuesday, January 9, 2007

REPORTED BY: SHERRI STARR, CRR; CSR #10245 (01-389860)

2	2: 00 P. M.
3	000
4	CHRIS HODGES: I'm Chris Hodges and I'm from
5	Brother's Boats. We're a boat dealer in Sacramento.
6	Two comments: One, procedurally, is we found
7	out about the details of how Folsom Lake is going to be
8	impacted very late. I only became aware of it last week
9	on Thursday, and I know the report was released on the
10	21st just before Christmas, but the news really hasn't
11	gotten out and I think there are a lot of people that
12	want to comment that aren't aware yet, so that's one
13	point.
14	The second thing is as it relates
15	particularly to the closure of Folsom Point to
16	recreation and use, if it was a request, our request
17	would be that that wouldn't occur and it looks like
18	there's an alternative to put the processing facility
19	perhaps to the east side of the Mormon Island or Dike 9,
20	the east end of it, and thereby avoid having to close
21	Folsom Point.
22	I don't know all the factors that would be
23	involved and how reasonable that alternative is, but
24	closing Folsom Point would have a large impact on the
25	whole community on the southeast side of the lake, there

2

1 would only be one access point left and that is a tight

2 access now up at the marina. There would still be

3 access on the south side of the lake, but it's only at

4 the marina and that's a rather limited facility. Page 2

5	So to repeat it, our request is the processing
6	facility be moved to the east end of the Mormon Island
7	area to keep Folsom Point open.
8	It seems from the EIR over 800,000 people or
9	users would be affected by the closure of Folsom Point,
10	and I would think that that would translate to several
11	million to \$10 million of lost opportunity at least and
12	that that could be mitigated by moving the facility, the
13	processing plant. It would be more expensive to have
14	the processing plant in the Mormon Island area on the
15	east side but the other side of it is that it would be
16	much less impact to the public and I think a good idea.
17	000
18	BILL WATSON: We would like to ask that the
19	Bureau and Corps give definite consideration to
20	mitigating the effects on recreation especially at
21	Folsom Point. We suggest that they consider moving the
22	burrowing and crushing operations to areas other than
23	the public areas so that the Point can stay open. The
24	economic impact of closing Folsom Point on our
25	community, the City of Folsom, was not considered in the

3

document at all and we've already been hit hard by the
closing of the dam road. And to have this on top of it
really compounds the problems in our city.

Second, we would like to request that the
comment period be extended. We were not notified of the
document or the comment period and so we were unaware

until this last Friday that we had a responsibility. Page  ${\bf 3}$ 

8 And finally, we would like to have a 9 presentation from the Bureau and the Corps to our board 10 of directors, if that could be arranged in the very near 11 future. 12 --000--13 STEVE HODGES: First, I guess the first 14 comment was the lack of notice or actually we just didn't -- it's hard to get notified which we've 15 discussed. We're not in the loop, the public loop. 16 17 And then I think the recreational aspects 18 of -- we were trying to keep Folsom Point open as much 19 as possible because that's our main access to the lake 20 from that side, from the Folsom side which is really 21 heavily used, one of the most-visited parks in the 22 state. 23 But talking to the engineers, I understand 24 that closing Dike 8 is really part of the development --25 the improvement of the Mormon Island Dam and you really

- 1 can't get around it because of all the material they
- 2 need to put there, and they need to get access through
- 3 the main dam when they're doing the excavation at Mormon
- 4 Island.
- 5 So I would really like to see alternative
- 6 facilities. We have other locations that we could use
- 7 for access point in the park or the lake, if you will,
- 8 that are underdeveloped and if we could get those
- 9 expanded. Like there's one a few miles from Folsom
- 10 Point, the Brown's Ravine, if that facility could be Page 4

- 11 expanded and that would, I think, do a lot to help the
- 12 recreational loss of Folsom Point.
- 13 MR. NEPSTAD: Right. So basically make up for
- 14 the loss of access by increasing the capacity of the
- 15 other access points and even getting some of these that
- 16 are under development put in earlier maybe than they
- 17 would have otherwise?
- 18 STEVE HODGES: Or, yeah, I don't think there's
- 19 any plans of improvement or that I know of, at least the
- 20 Brown's Ravine facility, so that would be a real bonus,
- 21 and we were talking to -- was it John or one of the
- 22 engineers said that it's unclear that Folsom Point, at
- 23 what times it actually needed to be closed so I'm not
- 24 sure.
- 25 MR. NEPSTAD: So clarity on when it would be

- 1 out of operation then?
- 2 STEVE HODGES: Yeah, I guess that would be a
- 3 question. There again, I wouldn't want to slow the
- 4 project down by making it be open during the
- 5 construction. I think the progress of the project would
- 6 be the main concern, getting the thing finished.
- 7 He also mentioned that with all the material,
- 8 there could be -- Folsom Point when they're through,
- 9 could be really changed and developed into a different
- 10 type of facility, expanded, so that's kind of exciting
- 11 to see. I don't know if the Bureau has any plans for
- 12 that or not.
- MR. NEPSTAD: Okay, and that would be Page 5

14 something good to have explained? 15 STEVE HODGES: Right, because they're the ones 16 that manage the public recreation. So that would be a 17 suggesti on. That's it. 18 --000--19 JERRY TOENYES: I've got some comments here. 20 The first comment I have is it's not abundantly clear 21 when you look at the EIS document that there's kind of 22 three different segments. There's the Dam raise which 23 is the Corps engineers project; there is the auxiliary 24 spillway, which is the Joint Federal Project; and then 25 there's the Mormon Island which is the safety of dams 6 1 proj ect. 2 And I think it would be good right up front to 3 make that so that it's real clear when you look at the 4 document that there's kind of three separate parts 5 there. And you could include I'm sure other phases to 6 that besides that, that's L.L. Anderson, the bridge, the environmental work, those type things and whether those 7 8 are -- I think those are all Corps projects too. 9 MR. NEPSTAD: And it would be to get it 10 up-front organized a little better so it's easier to follow through? 11 12 JERRY TOENYES: Yeah. And then most of my 13 comments aren't really in the EIS itself but it's stuff

16 I think it should be clear that for the, for example, Page 6

that certainly that has an impact on the water and

The first one is the cost allocation.

14

- 17 the Dam raise, the Dam raise is 100 percent flood
- 18 control which is a Corps project. Now, maybe you got
- 19 reimbursed responsibilities there with SAFCA, but I
- 20 think it should be clear as to what that is, you know?
- 21 MR. NEPSTAD: Right. How the cost are
- 22 allocated for the various phases?
- 23 JERRY TOENYES: That's right. For the
- 24 spillway, now that's going to be one that's going to be
- 25 split between flood control and safety of dams. And

- 1 then we've got the Mormon Island that's going to be
- 2 safety of dams. But on the split between flood control
- 3 and safety of dams, how that's going to occur in the
- 4 process.
- 5 Quite frankly, we just rolled out in the 2002
- 6 report a proposal, you know, here's the number. It was
- 7 kind of like set in concrete. We didn't have any input
- 8 into it and then later on it was said that, well, no, it
- 9 wasn't really wasn't 48 percent/52 percent, we made an
- 10 error. It should have been 42 percent/58 percent. We
- 11 don't want to have that surprise. We want to be able to
- 12 have the public input, know it and understand it, okay,
- 13 we got it and we support it.
- 14 And then I think kind of in conjunction with
- 15 that too should be the cost of the alternatives. In the
- 16 listing, there's nothing in the EIS on that. I
- 17 understand there's another document maybe that has some
- 18 of that but, I mean, this was the first time I saw this,
- 19 the \$950 million. So I think it would be good to have a Page 7

- 20 listing of what the costs are, and I'm assuming that the
- 21 fuse plug would be cheaper than the Joint Federal
- 22 Project, but I mean, and you can't see that from there
- 23 and that's very helpful, quite frankly, for cost
- 24 allocations.
- 25 One other item to comment on is the

- 1 temperature control device. I think there's a real
- 2 opportunity here. I think, you know, it isn't, again,
- 3 clear in the EIS what's going to be done on the
- 4 temperature control device. I think there's a real
- 5 opportunity to do something similar to what was done at
- 6 Shasta where you're able to go down below where the
- 7 penstock level is too and so that you can really control
- 8 what the temperature is. And I think the environmental
- 9 community would be very supportive of that too because
- 10 they would want to know what the temperature is and be
- 11 able to manipulate that.
- 12 Right now, it's pretty rudimentary. You pull
- 13 off a shield or whatever that is, you know, it's just
- 14 got three segments. It's pretty rudimentary, and I
- 15 think with maybe just a little more thought and maybe
- 16 not too much more cost, you can put a pretty good
- 17 temperature control device.
- 18 The next comment would be there are different
- 19 projects going on, different parts, but one part is the
- 20 reoperation of the Folsom Dam which is separate from
- 21 this but certainly linked because what you come up with
- 22 here for the preferred alternative is going to have a Page 8

- 23 tie-in on the reoperation there so something should be
- 24 matched a little bit more on the reoperation.
- 25 And what I really encourage is any EIS/EIR,

- 1 you have a statement in there that the flood control
- 2 reservation is 400,000/600,000-acre feet. But I think
- 3 there's a opportunity to -- you also talk about doing
- 4 prereleases. Well, what I might encourage is don't get
- 5 set on 400,000/600,000. I think as we get smarter as we
- 6 go through this and talk about for case-based operations
- 7 which the Corps is looking at.
- 8 Maybe, I think, it would be easier -- it
- 9 should be better, I think the environmental community
- 10 and water and power users would like to see a fuller
- 11 reservoir but make prereleases two or three days ahead
- 12 of when the storm's coming in to get down to whatever
- 13 level you think is going to be necessary for the storm.
- 14 And if you don't have a storm, which is nine times out
- of ten you're not going to have a storm coming, so it
- 16 won't affect it.
- 17 But then you've got a higher level, especially
- 18 in dry years, to carry over to meet all your water
- 19 quality issues in the American River and the Delta and
- 20 all that, and plus you've still got water obviously for
- 21 the water interests and power, M&I interests, and Fish
- 22 and Wildlife interest.
- 23 So I just encourage you to stay flexible in
- that reservation about whether you're locking that in
- 25 because once you lock something and here's the rule. I Page 9

- 1 think we need to be wiser as we go in the future on that
- 2 one because water's going to get tighter and tighter, so
- 3 making prereleases and then not having the reservoir
- 4 filled up is not in anyone's interest. And we certainly
- 5 have an example of that just in 2004, so pretty recently
- 6 that occurred.
- 7 And then the last comment I have is on
- 8 security, security features. That's more of a
- 9 Reclamation feature, I think, but you know it's
- 10 mentioned but it isn't mentioned what the project's
- 11 going to be and how much of that, again, is going to be
- 12 the responsibility of water and power to pay.
- And, you know, probably there's some national
- 14 security where you don't want to go in and do much
- 15 detail, but you've got to give us enough information so
- 16 we know what's going on as far as what our cost
- 17 responsibility is. If you're stringing out a big
- 18 powerline or something like that, you know, we need to
- 19 know that as far as what the capital costs and what the
- 20 O&M cost responsibility is going to be on that.
- 21 So I will be submitting these type of comments
- 22 in writing too before the 22nd, but as long as I'm
- 23 sitting here today, I want to give you the oral comments
- 24 too.
- 25 (Public Hearing was adjourned at 4:17 p.m.)

## Fol somMtg\_Transcri pts01092007

1	CERTIFICATE OF REPORTER
2	
3	I, SHERRI STARR, a Certified Shorthand
4	Reporter, hereby certify that said proceeding was taken
5	in shorthand by me, a disinterested person, at the time
6	and place therein stated, and that the proceeding was
7	thereafter reduced to typewriting, by computer, under my
8	direction and supervision;
9	I further certify that I am not of counsel or
10	attorney for either or any of the parties to the said
11	proceeding, nor in any way interested in the event of
12	this cause, and that I am not related to any of the
13	parti es thereto.
14	
15	
16	SHERRI STARR, CSR No. 10245
17	G.I.Z.III. G.IV.III., GGR. IIG. 162.16
18	
19	
20	
21	
22	
23	
24	
25	

# Folsom Dam Safety/Flood Damage Reduction Action Draft Environmental Impact Statement/Environmental Impact Report (Draft EIS/EIR)

#### **Public Meeting Speakers List**

Date: January 10, 2007 Location: 52 Natoma Street

Folsom, CA 95630

	Order	Name	Affiliation
	1	Modeleine Moseley	
	Z	Robert Giacometh	
	3	Dong Pellon	
		Alfred Bull	
	5	Mechelle booch	
6	Wings	an Cornell	
	7	Carol James	
	d	& liner Brushy	

# Folsom Dam Safety/Flood Damage Reduction Action Draft Environmental Impact Statement/Environmental Impact Report (Draft EIS/EIR)

## Public Meeting Speakers List

Date: January 10, 2007 Location: 52 Natoma Street

Folsom, CA 95630

Order	Name	Affiliation
О	Rente Howle	
10	Make Coalman	
41	Patricia Cibbs	
12	Robart Holderness	
13	Dan Reid	
14	Mk Veloz	NC Marine Association
15	Victor Becerril	
16	Kent Zenobin	

# Folsom Dam Safety/Flood Damage Reduction Action Draft Environmental Impact Statement/Environmental Impact Report (Draft EIS/EIR)

#### Public Meeting Speakers List

Date: January 10, 2007

Location: 52 Natoma Street

Folsom, CA 95630

Order	Name	Affiliation
Ţ	Pipis God nev	
19	Taylor Zenobin	
19	Sunh GriGATA	
	,	

# REPORTER'S TRANSCRIPT OF PUBLIC COMMENTS FOR PUBLIC HEARING IN THE MATTER OF FOLSOM DAM SAFETY/FLOOD DAMAGE REDUCTION ACTION DRAFT ENVIRONMENTAL IMPACT STATEMENT/ENVIRONMENTAL IMPACT REPORT

Wednesday, January 10, 2007

REPORTED BY: SHERRI STARR, CRR; CSR #10245 (01-389861)

2	7: 00 P. M.
3	000
4	MADELEINE MOSELEY: Anyhow, the reason why I
5	came is that I don't think we should raise our dam. The
6	main thing we should do is build the Auburn Dam. Our
7	Folsom Lake is just a puddle. And they said that
8	they're going to close Dike 8. I don't want Dike 8
9	closed, and I know that is for the I think they're
10	going to put a tunnel if there's a big rain so that they
11	can divert the water. They were talking about the main
12	dam to put in more openings to release the water, and
13	instead they're going to not do that. We've got enough
14	openings in that dam to open up, so we don't need but
15	this here is going to be like a tunnel and diverting
16	from the Dam Road and it's terrible.
17	But anyhow, I don't want them to do that, and
18	the main thing to do is to build the Auburn Dam and that
19	will give us water and everything else because our
20	little dam out here, they said it would take about four
21	or five years to fill it up. The first year, we had a
22	rain, and it overflowed.
23	I've been a resident in Folsom in the area of
24	Folsom since 1939. We want to be able to use Folsom
25	Lake and to see it because we can't see it if they raise

2

1 it. We had an observation point up there and we used to

- 2 go out there and of course, you know, like the Bureau,
- 3 they told us that that was just temporary and the City
- 4 of Folsom would not do anything about it, so now that's Page 2  $\,$

- 5 the reason why we've got to have a new bridge.
- 6 And another point I'd like to make is what are
- 7 they going to do with the Mormon Island Cemetery?
- 8 Nobody knows where it's at and it's not being addressed
- 9 and they just hope it will disappear, and I will not let
- 10 it disappear. There are bodies still there. The thing
- 11 is that there's people -- you can't move bodies unless
- 12 you get permission from their family and we don't know
- 13 where their family is.
- The reason why the bodies, some bodies, were
- 15 moved from there before, they flooded the lake and they
- 16 moved it over to Mormon Island off of Green Valley Road.
- 17 But those people, they had relatives to sign them out
- 18 but the other ones, they're still there which is a shame
- 19 because they said they're going to put their equipment
- 20 there.
- 21 ROBERT GLACOMETTI: I wanted to offer my input
- 22 into objecting to Folsom Point being closed. The City
- 23 of Folsom will be denied recreational access, it would
- 24 have a significant impact on the community denying us
- 25 access to the lake. It would have a financial impact

3

1 too.

2 I'm an avid bass fisherman and I have a

- 3 fishing guide service that will be impacted by closing
- 4 access. We'll have to go significantly out of our way
- 5 to access the lake for my business, and it will have an
- 6 impact on possible fishing tournaments coming to Folsom
- 7 Lake because they'll have less areas to launch in.

8	A fishing tournament a good fishing
9	tournament can bring 100 anglers from outside of the
10	area who may be here for two days. They'll stay in
11	rooms, they'll buy meals at restaurants, and not having
12	that in the communities is going to have a significant
13	financial impact on the community. If you close one of
14	the areas that gives access to the lake, it may
15	impact make the other one so crowded that these
16	organizations won't come out to Folsom Lake at all so it
17	will affect the outlying areas also.
18	One of the other major issues is when I
19	purchased my home, one of the attractive things for me
20	was being close to Folsom Lake, and that's what was
21	listed in the listing, because pursuit of the outdoors.
22	So I feel by closing Folsom Point, it's actually going
23	to have a negative effect on my property value because
24	I'll no longer be able to access the lake.
25	So I would really encourage the powers that be

- 1 to look at finding an alternate site to do whatever
- 2 staging they have to do to keep the Folsom Point open.
- 3 If they are going to submit mitigation, offer mitigation
- 4 of some sort, it needs to be in the form of some sort of
- 5 recreation for the citizens. Citizens are losing
- 6 recreation; they need to be mitigated with recreation.
- 7 I don't have any specific suggestions at this time I can
- 8 think about, but may come up with them later.
- 9 DOUG PEPPER: I'm here to voice objections to
- 10 the alternatives that proposed closing Folsom Point for Page 4

- 11 up to seven or eight years for what appears to be
- 12 staging of equipment. I'm not here because I care
- 13 whether they build a gate, dam, spillway, or an
- 14 auxiliary spillway. The technical part does not matter.
- 15 I'm here because of the impacts it will have on
- 16 recreation for the lake, the impacts it will have on
- 17 traffic and the environment.
- 18 My understanding is this is supposed to be to
- 19 review the Environmental Impact Report, and I don't
- 20 believe most of the Environmental Impact Report properly
- 21 addresses the impact. Most of it is blown off, that's
- 22 the technical term for ignored, including traffic and
- 23 frustrations. I believe the issues with traffic will be
- 24 worsened because this is starting before the new dam
- 25 bridge will be completed, increasing more traffic

- 1 through town and to other areas of the lake. So my
- 2 objection is to the way they're planning it.
- 3 I'm also objecting to the way they
- 4 communicated this meeting. Most people here I believe
- 5 are here only by word of mouth. The Bureau did a really
- 6 poor job in communicating -- actually, they didn't even
- 7 do a job of communicating it, there was no public
- 8 information in newspapers or on TV until today. Today
- 9 was the first time we saw it in the paper and the
- 10 meeting was tonight.
- 11 I believe the Bureau needs to have another
- 12 session, not propaganda, but a session where people can
- 13 give comments in a public room and hundreds of people Page 5

- 14 can cheer on the person speaking against the Bureau of
- 15 Reclamation, w-r-e-c-k, wreck-lamation, which is exactly
- 16 what they're trying to do to Folsom, wreck it with
- 17 closing the Dam Road, wreck it with closing the Folsom
- 18 Point and other Folsom Lake access points. I think that
- 19 will be my comments for now, how's that?
- 20 ALFRED BULF: I came tonight because I believe
- 21 by raising the present dam, you weaken it. Some of the
- 22 engineers I work with have said this. My brother has
- 23 said this and he's a soil engineer, and I believe they
- 24 should build the Auburn Dam because I moved to the
- 25 Auburn area in 1949 from San Francisco and we saw, over

- 1 a number of years, we saw the bridge at the bottom that
- 2 Leads from Placer County to El Dorado County get carried
- 3 away twice because of flood waters.
- 4 And my father always told us that water was
- 5 the most important thing. And I know aboard a ship,
- 6 where I was in a nuclear ship, where you can either
- 7 store water or you can make it. And you have to use
- 8 energy to make it.
- 9 So going along with building Auburn Dam, I
- 10 believe reforestation is very important for the
- 11 surrounding watershed. I spent a lot of time in Japan
- 12 because our ship needed repairs in a port down from
- 13 Yokohama in Tokyo Bay. We used to go up to Hakone
- 14 National Forest. This was the forest that surrounds Mt.
- 15 Fuji, so you know, the Japanese holy mountain, Shinto
- 16 religion.

I saw a lot of Japanese dams up there and I

17

18 talked to some of Japanese forest people and they told 19 me that maintaining a good forest in back of the dam was 20 just as important as building a good dam as far as 21 storing water, and we have been very neglectful doing 22 that. 23 I know the Chinese had trouble with the 24 Yangtze for thousands of years and spent \$24 billion and 25 that took care of the problem. And I know the 7 1 Brazilians built the Parana River -- on the Parana River 2 built the Itaipu, which is one of the largest dams in 3 the world shared by Paraguay and Brazil. And then I 4 know the Chinese now are building additional dams in the 5 upper Mekong and Brahmaputra, the rivers that drain from the Himalayas and India too because of their expanding 6 7 popul ati ons. 8 I, myself, like to take a shower at least once 9 a day and I know how water is precious because I have a 10 lot of Palestinian friends that get their water turned 11 off and on by the Israelis who control the utilities 12 over in the Gaza Strip and also in the west bank, people 13 don't realize that, so water is very precious. 14 Here in the United States everybody uses an 15 average of 300 gallons per person. If you were in 16 Africa, you'd be lucky to use 10 gallons. So water is 17 very precious and it's going to be even more precious in 18 the future with the impressions of -- because the 19 impression of larger populations in California because

Page 7

- 20 the population now in California is 35 million. In 20
- 21 years, it's supposed to go to 50 million and we need to
- 22 plan ahead, and I hope Mr. Arnold under the dome
- 23 realizes that. Because where my father's from, he was
- 24 an Austrian, and they do that, they maintain their
- 25 forest and they build nice dams for water. Thank you

- 1 for your time.
- 2 MECHELLE GOOCH: Obviously, I have to let the
- 3 professionals decide what's best as far as the flood
- 4 control and financial end of it; however, as a Folsom
- 5 person who moved here because of the lake, I don't want
- 6 Folsom Point/Dike 8 closed off to recreational
- 7 activities.
- 8 I own a boat, I have kids. Six years is a
- 9 long time in a lifetime of a child. My youngest is nine
- 10 and six to seven years optimistically he's going to
- 11 start going to college and won't even be here. We're
- 12 losing the time we want to spend on the boat with our
- 13 son. So they need to find another alternative to
- 14 closing down Dike 8.
- 15 IAN CORNELL: I'm here representing actually
- 16 multiple viewpoints. And first of all, I've got to say
- 17 that I support the flood control measures that are being
- 18 proposed.
- 19 I'm president of the Sacramento Sports, Boat,
- 20 and RV Show. Through that, I'm representing interests
- 21 of the hundreds of outdoor product dealers and as a
- 22 de facto representative of millions of outdoor Page 8

- 23 enthusiasts who have visited the show -- Sports, Boat,
- 24 and RV Show I should say -- during its 54-year history.
- 25 Folsom Lake is an important asset for outdoor

- 1 recreational enthusiasts. Closing access to its
- 2 shorelines and boat ramps would be very detrimental to
- 3 recreational enthusiasts and also extremely damaging to
- 4 the boat, recreational vehicle, and outdoor products
- 5 retailers in the region.
- 6 I'm also a boater and I buy the annual pass to
- 7 use Folsom Lake and we use Folsom Lake dozens of times
- 8 each year. It's a source of recreational entertainment
- 9 and pride, and as a side note, as I'm sure there are
- 10 representatives of Chamber of Commerce will be saying,
- 11 it's true that when we go to the lake, we stop at the
- 12 stores, the restaurants to stock up the ice chests, to
- 13 fill the gas tank on the way into the lake. And after a
- 14 day at the lake, we're starving. We hit the gas station
- 15 to fill up, we hit the restaurants to grab dinner. So
- 16 the local economy is greatly impacted by us as users and
- 17 boaters as a whole.
- 18 My third representation is I'm a multi-sport
- 19 athlete. I use the lake and its shoreline for training
- 20 and biking, running, and swimming, and I participate in
- 21 the triathlons and duathlons that are held at the lake
- 22 each year.
- The lake access points are already impacted.
- 24 They're very busy at peak times. There's lots of room
- on the water but limited room on the launch ramps. If Page 9

- 1 one launch area closes or is reduced in its capacity,
- 2 the others cannot carry the increased load. Other
- 3 waterways in the region, such as the American River and
- 4 Sacramento River, also cannot handle the increase.
- 5 As a representative of the businesses impacted
- 6 by access to the lake, outdoor recreational enthusiasts,
- 7 and as someone who enjoys the lake as a boater and an
- 8 athlete, I encourage the continued access to the lake
- 9 and its shoreline before, during, and after the
- 10 construction. Thank you.
- 11 CAROL JAMES: My comment is to -- I would
- 12 suggest increasing the parking facilities at the
- 13 remaining existing launch areas to accommodate more
- 14 boats and trailers. I feel that people will be able to
- 15 accept longer lines for launching but the big issue is
- 16 whether or not there will be enough space for them to
- 17 leave their vehicles.
- 18 I think this would be a permanent and positive
- 19 long-term impact because it would improve the existing
- 20 facilities that are worked on and it would allow more
- 21 recreation use than maybe is being considered at this
- 22 time.
- 23 ELINOR BRADY: I live in the cove off of Lake
- 24 Hills Drive and the cove is just where the south fork
- 25 enters the dam and I face right directly on the water,

- 1 so I am interested in seeing how far the water will come
- 2 up when you decide that you're going to raise the dam by
- 3 seven feet or more.
- 4 As I understand, it is now slated to be three
- 5 and a half feet and I don't think that will impact my
- 6 property, but if it should go higher, it will impact the
- 7 property I do believe. So I'm interested in knowing
- 8 very definitely what is likely to happen there.
- 9 I'm concerned about eminent domain and
- 10 recompense for property, the property that I might lose.
- 11 That's my main concern at the present time. I do have
- 12 some concern about people being flooded out if the dam
- 13 is not reinforced properly, it would be a disaster, huge
- 14 disaster, because so many homes are being built in the
- 15 flood plane so just as a private individual, of course
- 16 we would all be impacted by that. So I want the Corps
- 17 of Engineers to do a very good job. I want them to get
- 18 the money to do it.
- 19 RENEE HOWLE: First of all, I don't see the
- 20 Auburn Dam being mentioned anywhere as an alternative to
- 21 any of the aspects that this project is proposing to do,
- 22 and I think it would solve most of the problems. The
- 23 Folsom Dam really needs the main gates to be repaired or
- 24 replaced, that's the main problem.
- 25 All of this is not adding any new

- 1 hydroelectric power which is needed desperately. It
- 2 should be incorporated somehow into something, either

- 3 this or the Auburn Dam or whatever. But the main flood
- 4 problem could be addressed by fixing the old rusted-out
- 5 crappy gates that they can't even control the flood
- 6 Level.
- 7 One of the purposes of a reservoir is to store
- 8 water. Folsom Lake could store more water if it were
- 9 dredged aggressively, and it wouldn't raise the water,
- 10 it wouldn't do anything to the environment. The water
- 11 level could stay the same, it would hold more water.
- 12 The alternatives to raising the level of
- 13 Folsom Lake as opposed to flooding the American River
- 14 Canyons due to the Auburn Dam are detrimental, I
- 15 believe, because there's a dwindling foothill habitat
- 16 and the upper-level habitat has already been ruined
- 17 because of logging and mining and it needs to be
- 18 repai red.
- 19 In creating new reservoirs up in the American
- 20 River Canyon, it could be done in association with
- 21 ecosystem rebalancing which would increase the riparian
- 22 habitats and could restore the forest habitats. Right
- 23 now, I mean, the Foresthill Divide is covered with
- 24 Manzanita. They never replanted, okay? So a holistic
- 25 approach to the Auburn Dam could address environmental

1 concerns to pretty much everyone's satisfaction.

2 Lastly, the increased hydroelectric power that

- 3 could be added through the Auburn Dam or added to the
- 4 Folsom Dam project would be a CO2-free form of energy
- 5 which, considering global warming, is something we

- 6 should be trying to incorporate in every long-term
- 7 infrastructure project that we are doing as a people
- 8 regardless of the cost.
- 9 MIKE COFFMAN: My concern is the Mormon Island
- 10 auxiliary dam which is an earthen dam; it's not
- 11 concrete, it's an earth dam. To me, it's a ticking
- 12 bomb. Not only is it on an old riverbed on nonsolid
- 13 bedrock on nonsolid ground, it's also right next to or
- on top of an earthquake fault. Additionally, Mormon
- 15 Island Dam has a known water seepage issue. Now at this
- 16 point the water is clear and not cloudy but that can
- 17 change over time.
- 18 My real concern is that the increased pressure
- 19 placed upon Mormon Island auxiliary dam by a raise of
- 20 the lake level will lead to a catastrophic failure and
- 21 collapse of the Mormon Island Dam and then all the
- 22 houses are downstream -- originally when the dam was
- 23 built in 1948 to 1956, the only thing downstream of
- 24 Mormon Island Dam were cattle pastures. Now there are
- 25 hundreds of homes, thousands of residents in the path of

- 1 that potential 30-foot wall of water.
- 2 So my concern is that why are we continuing
- 3 this project knowing we have this ticking bomb? I
- 4 understand there's going to be an engineering study done
- 5 on the bedrock and foundation of Mormon Island Dam. I
- 6 would like a copy of that result sent to me or made
- 7 available to me. That's what I have.
- 8 PATRICIA GIBBS: Please identify any changes

- Transcripts\_01102007 to the current federal property line that surrounds 9
- 10 Folsom Lake as these changes relate to the various
- 11 proposed alternatives regarding raising the dam level.
- 12 Please provide this information graphically
- 13 showing contour lines at lake level as well as the
- 14 surrounding properties around the lake. And please
- 15 identify any changes to trail use around Folsom Lake.
- 16 ROBERT HOLDERNESS: Again, my name is
- 17 Robert G. Holderness. I'm the president of the Folsom
- 18 Tourism Bureau. I'm a former Mayor of the City of
- 19 Folsom, a former Vice Mayor, a former member of the
- 20 Folsom City Council. I'm also an attorney in private
- 21 law practice. Tonight I'm appearing on behalf of the
- 22 Tourism Bureau.
- 23 I have some extensive comments to make
- 24 regarding the proposal to close Folsom Point, but to
- 25 begin with, I want to put my comments in a historic

- context, if you will. 1
- 2 To begin with, this is the third time in less
- than 15 years that Folsom community, its businesses, 3
- 4 have faced the occasion of irreparable injury at the
- hands of the Federal Bureau of Reclamation. In July 5
- 1995, by virtue of negligent maintenance activity at the 6
- 7 Bureau, Gate Number 4 at Folsom Dam broke and they had
- 8 to close the Dam Road for several years to make repairs
- 9 that should have been done in the ordinary course of
- 10 busi ness.
- In March of 2003, the Bureau of Reclamation 11

- Transcripts\_01102007 closed Folsom Dam Road and thereby irreparably injured 12
- businesses as well as the residents of our community, 13
- 14 most particularly in the Historic District, and did so
- 15 on the pretense that they were protecting us from
- 16 And now they are proposing to close Folsom
- 17 Point for a period of seven years by virtue of the
- 18 necessity of implementing a dam raise program to add
- 19 additional safety to downstream dwellers of Folsom Dam.
- 20 We're not here to argue the merits or demerits
- 21 of the overriding project. I am here to comment upon
- 22 the impact of that project based on the proposals that
- 23 are before us tonight.
- 24 We are advised by Jeff McCracken that the
- 25 closure of Folsom Point is the worst-case scenario,

- 1 implying that it would only happen in a worst-case
- 2 scenario; however, we are further advised that all five
- 3 alternatives that are being considered in the scope of
- 4 the EIS contemplate closing Folsom Point for an extended
- 5 period of time.
- We are further advised by a gentleman named 6
- 7 Frank Piccola -- who is identified as the chief of
- 8 projects within the Corps of Engineers -- that the
- 9 decision of whether or not to close Folsom Point will be
- 10 based on engineering needs. That is an incorrect
- 11 statement of the obligations of the Federal Government
- 12 in general, the Corps of Engineers, and the Bureau of
- 13 Reclamation in particular.
- 14 Folsom Dam and Folsom Lake were created by act

- of Congress in 1944, signed into law by United States
- 16 President, the late Franklin D. Roosevelt. Under that
- 17 Enabling Statute, the Federal Government assumed a
- 18 specific obligation to maintain access to Folsom Lake
- 19 for the benefit of the citizens of the City of Folsom
- 20 and the region around Folsom Lake. There was a specific
- 21 stipulation that the Congress specifically signed into
- 22 Iaw when President Roosevelt signed the statute.
- 23 Closing Folsom Point for seven years
- 24 violates -- violates -- the stipulations under which
- 25 Folsom Dam was created and Folsom Lake was created.

- 1 The Bureau of Reclamation, the Corps of
- 2 Engineers do not have the power or the authority to
- 3 violate that Enabling Statute. To attempt to do so as
- 4 they are currently planning to do is arbitrary, it's
- 5 capricious, it's clearly illegal, and it is contrary to
- 6 law and it will require the necessity of litigation
- 7 against them for which they have no legal defense.
- 8 The solution to the problem is to work with
- 9 the community in Folsom, to find a way to keep access to
- 10 Folsom Lake available to the residents of Folsom, to the
- 11 tourist business and industry of Folsom, during the
- 12 entirety of the construction project. We know that
- 13 there will be challenges in doing that, but those
- 14 challenges do not mean it's impossible.
- This is not to be decided by engineering
- 16 alone, that's only one factor and, frankly, it's
- 17 probably the least significant factor. The more

- 18 significant factors are political needs, economic needs,
- 19 fiscal needs, environmental needs, construction needs;
- 20 all of those take priority over engineering needs.
- 21 Engineering, in this case, is simply a functionary
- 22 activity. Once the policies are determined, then the
- 23 engineers implement the policy.
- 24 The policy that the Bureau of Reclamation and
- 25 the Corps has to adopt is that Folsom Point will be open

- 1 to access for the entirety of the seven-year project.
- 2 That's the policy. The engineering staff is obligated
- 3 by law, specifically the 1944 Enabling Statute, to
- 4 implement that policy and that is precisely what the
- 5 Bureau and the Corps needs to explain to their employees
- 6 and those persons who have been assigned the task of
- 7 implementing this project. To do otherwise will be to
- 8 violate the law and to invite litigation.
- 9 I make these comments with a firm purpose of
- 10 achieving their goals. The Folsom Tourism Bureau is a
- 11 body created under California law, it is funded by a
- 12 BID, which is a Business Improvement District, in the
- 13 City of Folsom. We raise about \$300,000 a year of money
- 14 from hotels to fund our programs, and in the past, those
- 15 funds have been used to advance the cause of tourism
- 16 within our community for the benefit of our citizens,
- 17 for the benefit of our businesses, and frankly, for the
- 18 benefit of those persons who seek to enjoy the tourist
- 19 opportunities of our community.
- In the face of this closure, we will be

- $\label{thm:condition} Transcripts\_01102007 \\ obligated to try to find ways to spend that money not on$ 21
- 22 advancing tourism but trying to help businesses that are
- 23 on the verge of failure as a result of implementing this
- 24 policy should it be implemented. We say that not from
- 25 scare tactics or imaginings but from experience.

- When the Dam Road was closed in March of 2003, 1
- 2 we had several businesses close within a year by reason
- 3 of a failure of customers to be able to get to their
- 4 place of business. Even those businesses that survived
- 5 suffered great consequences, a great drop in revenues.
- We've seen the statistics; we know that to be true. 6
- 7 know that this is what is going to happen if indeed
- Folsom Point is closed for seven years, and we intend to 8
- 9 vindicate our rights and seek compensation for those
- 10 damages on behalf of the Tourism Bureau itself as well
- 11 as working with other private businesses and
- 12 associations who will advance the cause of their members
- as well. 13
- The solution is one of collaboration. 14
- 15 Bureau and the Corps should have already collaborated
- 16 with the City of Folsom, the Tourism Bureau, the
- Chambers of Commerce and so forth before the publication 17
- 18 of the draft EIS. They chose not to do that. That was
- 19 an imprudent decision. They need to face the
- 20 consequences of that decision by taking remedial action
- 21 now before litigation eventuates, litigation that in my
- 22 judgment they cannot prevail upon.
- 23 The last thing I'd like to comment upon is the

- 24 truncated methodology that's being used here to
- 25 frustrate our right to exercise our right of freedom of

- 1 assembly, our right of seeking redress of grievances and
- 2 our right of freedom of speech. All three of those
- 3 rights are rights that are guaranteed us as American
- 4 citizens under the Constitution of the United States
- 5 which was adopted in 1787.
- 6 By virtue of requiring us to either, A, submit
- 7 written comment, or B, subject ourselves to the awkward
- 8 and embarrassing setting of having to explain our
- 9 position to a court reporter, who knows nothing of the
- 10 subject matter, whose only job is to take down verbatim
- 11 the statements made by the persons who are making
- 12 statements, does not in any way satisfy the obligations
- of the Bureau of Reclamation or the Corps of Engineers
- 14 under the American Constitution.
- They have to meet the precepts of that
- 16 constitution just like everybody else does. There's no
- 17 exception in the Constitution for them. And for them to
- 18 use this truncated method is disrespectful to the
- 19 citizens of Folsom, it's disrespectful to the businesses
- 20 of Folsom, it's disrespectful to all of the institutions
- 21 of the City of Folsom, including the City Government,
- 22 the Tourism Bureau, the Chamber of Commerce, et cetera,
- 23 and it's astonishing to me.
- 24 After all, the Federal Government is our
- 25 servant. They work for us. The Bureau works for us,

- 1 the Corps of Engineers works for us. We as American
- 2 citizens are their employer. We pay the taxes that end
- 3 up in their pocket as a salary and a paycheck. They
- 4 need to show us that they know that, that they know that
- 5 they're working for all of us rather than showing us how
- 6 capable they are of ignoring the important interests of
- 7 our community, of our tourist industry, and of our city
- 8 government.
- 9 It's not too late to remedy the situation.
- 10 They can do it, we know they can do it because we had
- 11 the same problems with the bridge closure and it was
- 12 very difficult to get the Bureau and the Corps to come
- 13 around, but they did come around and now we're about to
- 14 build a new bridge below the dam which is a product of a
- 15 high-level, a historic level of cooperation between the
- 16 City of Folsom, the Bureau of Reclamation, and the Corps
- 17 of Engineers, and so we know they can do it.
- 18 They haven't done it yet on this project. We
- 19 hope they will understand that these comments are
- 20 serious, they're based in law. They're not meant to be
- 21 adversarial; they're meant to get their attention. We
- 22 will be adversarial if we must, it's not our preference.
- 23 Thank you.
- 24 DON REID: I believe the EIR does not reflect
- 25 the impact on the recreation at Folsom Point and the

- 2 Folsom Point has 800,000-plus visitors a year. It
- 3 appears that Folsom Point will be shut down or at a
- 4 minimum severely impacted. This impact should be
- 5 mitigated by relocating the staging and processing areas
- 6 or creating an alternative recreation area during
- 7 construction that minimize the recreation impact and the
- 8 corresponding economic impact on the City of Folsom and
- 9 El Dorado County.
- 10 If there are conflicts between the
- 11 construction haul roads and the access to Folsom Point
- 12 recreation areas or any alternative areas, and the
- 13 access for the public, temporary bridges should be built
- 14 over the public access roads for safety reasons.
- 15 M. K. VELOZ: I'm M. K. Veloz of the Northern
- 16 California Marina Association. One of our concerns,
- 17 obviously, from the boating community is closing off
- 18 access to the lake and that would have, you know, a
- 19 terrible impact on the State's boaters and also of our
- 20 busi nesses.
- 21 But another related concern is the fact that
- 22 Parks and Recreation obviously operates a facility here.
- 23 If those are closed down for a substantial amount of
- 24 time, they're going to lose revenue. And what's
- 25 happening now in the state is Parks and Recreation

- 1 through the legislative process is ripping off \$27
- 2 million from the Harbors and Watercraft Fund, revolving
- 3 fund.
- 4 And so that money is going out of the Harbors Page 21

5 and Watercraft Fund which funds facilities like new 6 marina developments or refurbishing of marinas, programs 7 and things like that. If Parks loses more money, goes 8 after more of the funds, there's a cascading effect that 9 impacts not only this area but facilities all over the 10 state, so I just wanted to get that point down. 11 One more thing: An idea that I've heard expressed here is that you folks hold a forum with some 12 of the stakeholders and the interest groups and come up 13 14 with solutions, because I think some of the people that 15 actually operate businesses up here and use the lake 16 have some ideas about how to lessen some of the impact 17 so that it would work better for them and for everyone. 18 So I would encourage that you do that. 19 VICTOR BECERRIL: Basically, I'm in favor of 20 all the changes that are being made, the spillway, the raised level, on top of that. But the one thing I'm 21 22 really concerned with is Folsom Point, the closing of 23 the park there to use in place of the equipment purposes

24

1 KENT ZENOBIA: I would like to comment as a
2 resident that could be potentially significantly
3 impacted by the proposed alternatives presented on the
4 poster boards here tonight. I also have a background in
5 civil and environmental engineering and am a registered
6 engineer in California and in nine other states. I'm
7 currently working on the levy reconstruction projects

Page 22

that is being talked about. That's basically my

24

25

comment.

- 8 with the Department of Water Resources and the Army
- 9 Corps of Engineers. So I'm familiar with how these
- 10 activities would occur and the details of how they would
- 11 be conducted.
- 12 First, I'd like to point out that on this
- 13 "Proposed Alternatives" poster board over here that
- 14 Alternative 3 does not clearly indicate that it would
- 15 include the overlay to Mormon Island Dam which would
- 16 also thereby have a major impact on the Folsom Point
- 17 recreation area and the boat Launch.
- 18 One of the gentlemen over here, John Wilson
- 19 with Reclamation, indicated that the poster summary
- 20 appeared to contain a shortfall in the bullets that were
- 21 listed under the particular alternatives. Although it
- 22 has shown up later on the lower right-hand corner of
- 23 elements common to all alternatives, it's not real clear
- 24 for the public to recognize these alternatives include
- 25 potentially major impacts to Folsom Point recreation

- 1 area, boat Launch, park, the immediate neighborhood, and
- 2 resi dences.
- 3 Point Number 2: I would like to see a water
- 4 haul alternative using barges to carry the fill from the
- 5 proposed spillway excavation location over to the Mormon
- 6 Island Dam seismic upgrade location. This fill-hauling
- 7 alternative would also require short truck hauls to
- 8 carry the rock from the excavation site to the barge and
- 9 then from the barge to the fill location on Mormon
- 10 Island Dam.

11 In addition, conveyors could be implemented to 12 deliver the fill material to the specific location on 13 Mormon Island Dam where it would then be worked in with 14 heavy track equipment like bulldozers and compactors. I 15 suspect this could potentially be very cost-effective 16 and may avoid a lot of the expense of the proposed 17 coffer dams, haul roads, long truck route construction, 18 truck traffic, labor and environmental impacts to the 19 Folsom Point recreational area, and other impacts to the resi dences and church. 20 21 It appears that the residences, the church, 22 new commercial facilities, and new homes in the 23 immediate area along Natoma Street and Briggs Ranch will 24 be significantly impacted by the red construction zone 25 shown on the maps that depict the coffer dams and haul

26

1 routes over to Mormon Island Dam. These impacts should 2 also be considered when judged against a water haul and 3 barge route from the excavation site to Mormon Island 4 Dam. 5 For example, as a civil engineer on the DWR 6 and Army Corps levy projects, we've evaluated the 7 barging of major tonnages of fill materials to repair the levees for the State of California. 8 9 hauling was significantly cheaper than truck hauls to 10 repair these levies. 11 In addition, Point Number 3 is that these

alternatives don't clearly depict here what appears to

be major impacts to the Folsom Point recreation area,

Page 24

12

- 14 the park, and the boat launch. I think there's about a
- 15 thousand homes that are in this immediate vicinity. The
- 16 residents, including students and the public, use Folsom
- 17 Point since it's literally on the other side of Natoma
- 18 Street.
- 19 In addition, there are a lot of families that
- 20 go over to the park, walk over there in the park with
- 21 their pets and their children. And also, there are many
- 22 families that simply drive across Natoma Street from
- 23 Briggs Ranch to Launch their boats at the Folsom Point
- 24 boat launch. It is a significant feature for the
- 25 residents in the neighborhood, and I'd like that to be

- 1 considered highly when the final decisions are made with
- 2 regard to the most appropriate alternative.
- The impacts of shutting down Folsom Point for
- 4 extended periods of time, which I understand could be
- 5 from one to seven years, would be a major negative
- 6 impact to the residents in our community. I appreciate
- 7 you considering these comments and hope they can be
- 8 evaluated in the EIR process. Thank you.
- 9 KRIS GARDNER: I'm wishing to go on record to
- 10 have the Folsom Point Dike 8 remain open during this
- 11 construction project; that the estimated seven-year time
- 12 would be a huge impact to the recreational aspects of
- 13 the boat ramping areas. And the additional impact to
- 14 Brown's Ravine and others around the lake would be
- 15 excessive, so Dike 8 just must stay open for the amount
- of boaters that have come to use the lake from around Page 25

- 17 the region. The growth of Folsom has been so huge that
- 18 there's an enormous amount of use of the boat ramps.
- 19 And even now, Dike 8 on a summer day, the
- 20 lines waiting to launch there and at Brown's Ravine are
- 21 enormous. So you wouldn't even be able to get out on
- 22 the lake, it would take you hours to do it if that one
- 23 went away. So if you can find a different way of
- 24 staging, that would be really good.
- 25 TAYLOR ZENOBIA: Hello. My name is Taylor

- 1 Zenobia, and I'm a nine-year-old fourth-grade student at
- 2 Folsom Hills School and resident in Briggs Ranch. I'm
- 3 also a Student Council officer at Folsom Hills School in
- 4 Briggs Ranch, and I'm sure all of our school would like
- 5 to be able to keep going to Folsom Point.
- 6 I like to go to Folsom Point often with our
- 7 dog and walk him by the lake. Our school also has field
- 8 trips to the lake and I hope that this activity will
- 9 allow us to keep going there throughout the rest of the
- 10 years. Plus, there are a lot of wildlife and flowers
- 11 that you can see in the summertime and I think that that
- 12 makes the lake a very special place that we should be
- 13 able to go to.
- 14 SARAH GRIFFITH: As a recreational trail user
- of the trails around the lake, one of my main concerns
- 16 about the project is that the trails, when the project
- 17 is finished, be left in a way that they are still usable
- 18 in the way that they can be used now by horses, by
- 19 hikers, and by bicycle riders.

1-in-200-year flooding event and that the water level

Another concern I have is that if there was a

20

22	came up and possibly temporarily touched the trails,
23	that the trails would be able to be restored to a usable
24	recreational condition. And I'm also concerned that the
25	project not negatively impact the public's use of this
	29
	27
1	area also for boating and for hiking, bicycle riding,
2	and anything that people are doing with this.
3	The other thing I'm slightly concerned about
4	is that I don't know the specifics of the geology of the
5	area where they are going to be digging the spillway,
6	but there's a lot of serpentine rock in some areas of
7	the foothills such as El Dorado County, and I would be
8	concerned about potentially disturbing serpentine rock
9	and creating extra asbestos exposure for both the people
10	working on the site and for the people living in the
11	area and driving through the area. And I would hope
12	that the Bureau of Reclamation and the Corps would have
13	some sort of system to deal with that so the public
14	would not be exposed to extra asbestos because it's
15	dangerous.
16	And I haven't studied the entire document yet,
17	but I would be hoping that if the spillway, the proposed
18	spillway that they want to do was opened to release
19	extra water flow, that there would be some sort of
20	public warning system for the people downstream so they
21	wouldn't accidentally get caught in an extra water flow
22	and we wouldn't be having people getting flooded, Page 27

(Public Hearing was adjourned at 9:31~p.m.)

30

accidentally drowning. So something like a siren or

something would be a good idea to consider.

2324

1	CERTIFICATE OF REPORTER
2	
3	I, SHERRI STARR, a Certified Shorthand
4	Reporter, hereby certify that said proceeding was taken
5	in shorthand by me, a disinterested person, at the time
6	and place therein stated, and that the proceeding was
7	thereafter reduced to typewriting, by computer, under my
8	direction and supervision;
9	I further certify that I am not of counsel or
10	attorney for either or any of the parties to the said
11	proceeding, nor in any way interested in the event of
12	this cause, and that I am not related to any of the
13	parties thereto.
14	
15	
16	SHERRI STARR, CSR No. 10245
17	chilitati ettimit, eet nei 1921e
18	
19	
20	
21	
22	
23	
24	
25	Page 28
	rage 20