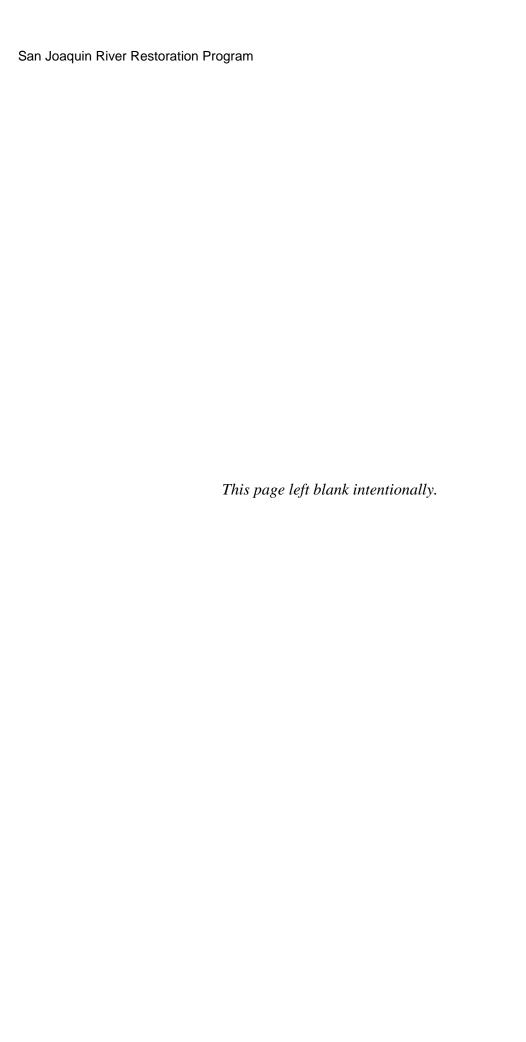
# Mendota Pool Bypass and Reach 2B Improvements Project

Final Environmental Impact Statement/Report

**Appendix 19-A** Draft Phase I Environmental Site Assessment





## DRAFT PHASE I ESA REPORT

## SAN JOAQUIN RIVER RESTORATION PROJECT REACH 2B IMPROVEMENTS PROJECT MENDOTA, CA 93640

Prepared for

San Joaquin River Restoration Program

December 14, 2011



URS Corporation 1333 Broadway, Suite 800 Oakland, CA 94612

18600200

## **TABLE OF CONTENTS**

Executive Si	ummary		ES-1
Section 1	Introd	uction	1-1
	1.1	Purpose	1-1
	1.2	Detailed Scope-Of-Services	
	1.3	Significant Assumptions	
	1.4	Limitations and Exceptions	
	1.5	Special Terms and Conditions	1-3
	1.6	User Reliance	1-3
Section 2	Site D	escription	2-1
	2.1	Location and Legal Description	2-1
	2.2	Subject Property and Vicinity General Characteristics	2-1
	2.3	Physical Setting	2-1
	2.4	Current Subject Property Use	2-2
	2.5	Descriptions of Structures, Roads and Other Improvements	2-2
	2.6	Current Adjoining Property Uses	2-2
Section 3	User-	Provided Information and Interviews	3-1
	3.1	Title Records	3-1
	3.2	Environmental Liens or Activity and Use Limitations	3-1
	3.3	Specialized Knowledge	
	3.4	Valuation Reduction for Environmental Issues	3-1
	3.5	Owner, Site Manager and Occupant Information	
	3.6	Reason for Conducting Phase I ESA	3-2
	3.7	Other User-Provided Information	3-2
Section 4	Recor	ds Review	4-1
	4.1	Standard Environmental Records	4-1
	4.2	Additional Environmental Record Sources	
	4.3	Historical Use Information	
	4.4	Aerial Photographs	
	4.5	Topographic Maps	
	4.6	Sanborn Fire Insurance Maps	
	4.7	City Directories	4-8
Section 5	Site R	econnaissance	5-1
	5.1	Methodology and Limiting Conditions	
	5.2	Interior and Exterior Observations	
	5.3	Hazardous Substances and Petroleum Products	
	5.4	Underground/Aboveground Storage Tanks	5-2
	5.5	PCB-Containing and Hydraulic Equipment	5-2

## **TABLE OF CONTENTS**

	5.6	Solid and Hazardous Wastes	5-2
	5.7	Drains and Sumps	5-2
	5.8	Wastewater	5-2
	5.9	Utilities	5-2
	5.10	Wells	5-2
	5.11	Pits, Ponds, and Lagoons	
	5.12	Other Physical Evidence of Contamination	
Section 6	Concl	lusions	6-1
Section 7	Signa	tures of Environmental Professionals	7-1
Section 8	Refere	ences	8-1

## **Attachments**

- A Regulatory Records Documentation
- B Historical Documentation
- C Well Search Report

URS Corporation (URS) was retained by the U.S. Department of the Interior, Bureau of Reclamation, San Joaquin River Restoration Program to conduct a Phase I Environmental Site Assessment (ESA) of the Mendota Pool Bypass and Reach 2B Improvements Project located in the area of the Chowchilla Bifurcation Structures and downstream to Mendota Dam in Mendota, Fresno and Madera Counties, California (Project area). The purpose of this Phase I ESA is to evaluate whether current or historical activities on or near the subject property may have resulted in significant impacts from hazardous substances or petroleum products, also known as recognized environmental conditions (RECs). The Phase 1 ESA results will be used in the development of the hazardous materials section in the San Joaquin River Restoration Reach 2B Improvements Project Environmental Impact Report (EIR).

The subject property is approximately 11,000 acres in size and consists of land used for agricultural purposes, including row crops, orchards and vineyards. The Mendota Dam dams the San Joaquin River and creates the Mendota Pool, which is used to support the surrounding agricultural land uses. The Chowchilla Bifurcation Structures are used for flood control purposes by the California Department of Water Resources. The normal San Joaquin river flow is released into the San Joaquin river channel. Under flood conditions, the bifurcation dam is opened to spilt the flow between the San Joaquin River channel and the normally dry Chowchilla by-pass channel. Two to three farmhouses with assorted farm buildings were noted on the southeast portion of the project site during the site reconnaissance. Surrounding land use is predominantly commercial and residential.

Topographic coverage of the area is provided by the USGS 7.5-minute series topographic quadrangle map of Mendota Dam, dated 1984, and the USGS 15-minute series topographic quadrangle map of Firebaugh, dated 1962. According to URS' review of the USGS topographic map, the surface elevation of the Project area ranges from approximately 175 feet above mean sea level (msl) at the Chowchilla Bifurcation Structures, to 155 above msl at the Mendota Dam. Area topography has an overall slope to the west. Local groundwater flow direction beneath the subject property may vary, but is inferred to be predominantly to the west. According to the Environmental Data Resources (EDR) database report, the Project area is located within the 100year flood zone of the San Joaquin River.

No information regarding title records, environmental liens or activity and use limitations, specialized knowledge, valuation reduction for environmental issues, or other information was provided by San Joaquin River Restoration Program (SJRRP) Team indicative of a potential REC associated with the subject property.

Based on a review of the available historical documentation, the Project area was undeveloped land used for agricultural purposes from at least 1925 until the 1950s. From the late 1950s until the present, the Project area was developed with the Mendota Dam, the Mendota Pool, the Chowchilla Bifurcation Structures, sewage treatment plant, levees, marshlands, and farmland.

The EDR database search of facilities on the federal and state lists was reviewed for information on whether hazardous substances, wastes or petroleum products have been improperly handled, stored, or disposed on the subject property and adjacent properties. The following sites within the Project area, or on the boundary of the specified Project area, were identified in the database report as potential REC sites:

Paramount Farming Company, 10317 Eastside Drive, Firebaugh, CA

- Mendota Solid Waste Disposal, ½ mile east of Bass Avenue, Mendota, CA
- Frank A Logoluso Farms, 2369 San Mateo Avenue, Mendota, CA
- AES Mendota/Covanta Mendota LP, 400 Guillen Parkway, Mendota, CA

Paramount Farming Company at 10317 Eastside Drive in Firebaugh, CA, is located on the northern boundary of the Project area. The site has been identified as having 2.4 tons of asbestos containing waste, and the disposal method is listed as landfill or surface impoundment that will be closed as a landfill (to include on-site treatment and/or stabilization). The site represents a potential environmental concern to the Project area due to the presence of asbestos containing waste.

The following historic REC (HREC) was identified in connection with the Project area:

Because the Project area was historically used as farmland, pesticide/herbicide residuals may be present in the soil. However, features were not identified (e.g., impoundments, bulk storage facilities or crop dusting air strips) that suggested the handling or storage of significant quantities of pesticides and/or herbicides in the Project area.

URS has performed the Phase I ESA in conformance with the scope and limitations of American Society for Testing and Materials (ASTM) Standard E 1527-05 of the Project area. Any exceptions to, or deletions from, this practice are described in Section 1.4 of this report. This assessment has revealed one REC, the Paramount Farming Company, and one HREC, pesticide/herbicide residuals, in connection with the Project area.

During this assessment, URS identified no significant data gaps in reasonably ascertainable information reviewed and described in this report regarding the Project area which would be expected to impact our conclusions.

#### 1.1 **PURPOSE**

URS was retained by the U.S. Bureau of Reclamation (Reclamation) to conduct a Phase I ESA of the Mendota Pool Bypass and Reach 2B Improvements Project located in the area of the Chowchilla Bifurcation Structures and downstream to Mendota Dam in Mendota, Fresno and Madera Counties, California (Project area). The purpose of this Phase I Environmental Site Assessment (ESA) is to provide a professional opinion on the potential for current presence of recognized environmental concern (REC) at the subject property, including potential impacts from known problems in the surrounding area. The term "recognized environmental condition," as defined by ASTM Standard E 1527-05, means:

The presence or likely presence of any hazardous substances or petroleum products on a property under conditions that indicate an existing release, a past release, or a material threat of a release of any hazardous substances or petroleum products into structures of the property or into the ground, ground water, or surface water of the property. The term includes hazardous substances or petroleum products even under conditions in compliance with laws. The term is not intended to include de minimis conditions that generally do not present a material risk of harm to public health or the environment and that generally would not be the subject of an enforcement action if brought to the attention of appropriate governmental agencies. Conditions determined to be de minimis are not recognized environmental conditions.

A historic REC (HREC) is defined as "an environmental condition which in the past would have been considered a REC but which may or may not be considered a REC currently. If a past release of any hazardous substances or petroleum products has occurred in connection with the property and has been remediated, with such remediation accepted by the responsible regulatory agency (for example, as evidenced by the issuance of a no further action letter or equivalent), this condition shall be considered an HREC."

This Phase I ESA was conducted according to the recommended guidelines established by ASTM Standard E 1527-05, "Standard Practice for Environmental Site Assessments: Phase I Environmental Site Assessment Process," and is generally consistent with the standards and practices set forth in Title 40 Code of Federal Regulations (CFR) Part 312 for "All Appropriate Inquiry (AAI)." For the purpose of this report, hazardous substances and petroleum products are jointly referred to as "hazardous materials."

#### 1.2 DETAILED SCOPE-OF-SERVICES

URS performed the following work:

- Conducted a regulatory database search of known underground storage tanks (USTs); landfills; hazardous waste generation or treatment, storage and disposal facilities; and subsurface contamination in the surrounding area up to within one mile of the center of the subject property (or subject property boundaries).
- Reviewed geologic maps from the Environmental Data Resources (EDR) report for information on physical and hydrogeologic settings of the subject property.

**SECTIONONE** Introduction

Researched subject property history by (a) reviewing aerial photographs covering the subject property and adjoining property; (b) reviewing topographic maps; and (c) researching the availability of fire insurance maps and city directories of the subject property and vicinity.

- Conducted interviews with the Bureau of Reclamation about the subject property usage and history.
- Conducted a site reconnaissance for obvious evidence of potential contamination such as current hazardous materials storage or use; unusually stained soils, slabs, and pavements; drains, sumps, drums, tanks, and electrical transformers; stressed vegetation; and discarded hazardous materials containers.
- Contacted pertinent local regulatory agencies for information about the subject property usage and history.
- Evaluated the information collected and prepared this report summarizing our findings, opinions, and conclusions.

URS' scope of work did not include sampling or analysis.

#### SIGNIFICANT ASSUMPTIONS 1.3

No significant assumptions other than those described below in the following section apply to this Phase I ESA.

#### LIMITATIONS AND EXCEPTIONS 1.4

No apparent conditions were encountered that would limit URS' ability to complete the Scope of Work, with the exception that portions of the subject property were covered with tall grasses limiting observations of portions of the subject property surface.

This Phase I ESA was prepared in accordance with the scope of work described in Section 1.2. The work conducted by URS is limited to the services agreed to with Reclamation and no other services beyond those explicitly stated should be inferred or are implied.

The conclusions presented in this report are professional opinions based solely upon URS' visual observations of the site and immediate site vicinity, and upon URS' interpretations of the readily available historical information, conversations with personnel knowledgeable about the site, and other readily available public information, as referenced in the report. These conclusions are intended exclusively for the purpose stated herein, at the site indicated, and for the project indicated.

This report is intended for the sole use of Reclamation and the San Joaquin River Restoration Program (SJRRP). The SJRRP comprises several Federal and State of California (State) agencies including Reclamation, U.S. Fish and Wildlife Service, National Marine Fisheries Service, California Department of Water Resources, and California Department of Fish and Game. The scope of services performed during this investigation may not be appropriate for other users, and any use or re-use of this document, or the findings and conclusions presented herein is at the sole risk of said user.

**SECTIONONE** Introduction

This study was not intended to be a definitive investigation of possible contamination at the subject property. The purpose and scope of this investigation was to determine whether there is reason to suspect the possibility of contamination at the site. No exploratory borings, asbestos survey, soil or groundwater sampling, or laboratory analyses were performed at the subject property by URS and, therefore, the conclusions set forth herein are made without the benefit of such investigation.

This report is intended to be used in its entirety. No excerpts may be taken to be representative of the findings of this assessment.

Opinions and recommendations presented in this report apply to site conditions and features as they existed at the time of URS' property visit, and those reasonably foreseeable. They cannot necessarily apply to conditions and features of which URS is unaware and has not had the opportunity to evaluate.

#### 1.5 SPECIAL TERMS AND CONDITIONS

No special terms and conditions apply other than noted below.

URS' objective is to perform our work in a professional manner, exercising the customary thoroughness and competence of environmental and engineering consulting professionals, in accordance with the standard for professional services at the time and location those services are rendered. It is important to recognize that even the most comprehensive scope of services may fail to detect environmental liability on a particular site. Therefore, URS cannot act as insurers and cannot "certify or underwrite" that a site is free of environmental contamination. No expressed or implied representation or warranty is included or intended in our reports except that our work was performed, within the limits prescribed by our client, with the customary thoroughness and competence of our profession.

#### 1.6 **USER RELIANCE**

This Phase I ESA report has been prepared for use solely by Reclamation and the SJRRP. This report shall not be relied upon by or transferred to any other party, or used for any other purpose, without the express written authorization of URS. This Phase I ESA report is applicable for 180 days.

#### 2.1 LOCATION AND LEGAL DESCRIPTION

The Project area extends along the San Joaquin River from the Chowchilla Bypass Bifurcation Structure to approximately 0.6 miles downstream of the Mendota Dam, in Fresno and Madera Counties, near the town of Mendota, California. The Project area is bounded to the north by Eastside Drive and to the west by Helm Canal Road, and is approximately 1.5 miles north of State Highway 180.

A legal description of the subject property was not provided to URS.

#### 2.2 SUBJECT PROPERTY AND VICINITY GENERAL CHARACTERISTICS

At the upstream end of the Project area, the Chowchilla Bifurcation Structure is used by the California Department of Water Resources to control and route flood releases from Friant Dam and the upstream watershed into Reach 2B and the Chowchilla Bypass, a flood protection project on the San Joaquin River. Under no-flow conditions, pools may be observed at the downstream base of the Chowchilla Bifurcation Structure in both the Chowchilla Bypass and the San Joaquin River. At the downstream end of the Project area, the Mendota Dam dams the San Joaquin River to create the Mendota Pool (Pool). The Pool is shallow, approximately seven miles long, and the elevation is maintained for the purpose of creating hydraulic head for the Fresno Slough, for irrigation purposes. During flood releases, the Mendota Dam's boards are removed, allowing the backwatered Pool to become part of the flowing river.

The Project area includes a dip-crossing at San Mateo Avenue, which consists of a culvert to convey low flows and an earthen embankment supporting the roadbed, which is overtopped during higher flows. Downstream of San Mateo Avenue, the river channel is inundated due to the Pool water surface elevation. Upstream of the crossing at San Mateo Avenue, the channel is only wetted during Interim Flows or flood releases from the Friant Dam. The Pool backwater supports perennial riparian vegetation, whereas upstream of San Mateo Avenue, the channel exhibits a sandy substrate with little vegetation other than riparian scrub communities.

Portions of the existing river corridor in Reach 2B are privately owned. Land use surrounding the Project area is primarily agricultural with the exception of the water management facilities at the Pool. Agricultural uses in the Project area include row crops, orchards and vineyards. Two or three farmhouses with assorted farm buildings were noted on the southeast portion of the Project area during the site reconnaissance. Several water diversions, canals, lift stations, and groundwater wells were noted during the site reconnaissance as being located within the Project area. In addition, electrical and natural gas distribution lines and water pipelines lie within the Project area.

#### 2.3 PHYSICAL SETTING

Topographic coverage of the area is provided by the USGS 7.5-minute series topographic quadrangle map of Mendota Dam, dated 1984, and the USGS 15-minute series topographic quadrangle map of Firebaugh, dated 1962. According to URS' review of the USGS topographic map, the surface elevation of the Project area ranges from approximately 175 feet above mean sea level (msl) at the Chowchilla Bifurcation Structures, to 155 above msl at the Mendota Dam. Area topography has an overall slope to the west. Local groundwater flow direction beneath the

**SECTION**TWO **Site Description** 

subject property may vary, but is inferred to be predominantly to the west. According to the EDR database report, the Project area is located within a 100-year flood zone.

Shallow groundwater flow direction can be influenced by various parameters, including topography, soil characteristics, and proximity to surface water such as lakes, rivers, streams, and drainage ditches. Based upon a review of the topographic map, groundwater flow direction is likely to the west. However, it should be noted that the relatively flat topography of the subject property and surrounding areas add to the difficulty of establishing likely subsurface conditions, including groundwater flow direction.

#### 2.4 **CURRENT SUBJECT PROPERTY USE**

As previously noted, the California Department of Water Resources uses the Chowchilla Bifurcation Structure to control and route flood releases from Friant Dam and the upstream watershed into Reach 2B and the Chowchilla Bypass, a flood protection project on the San Joaquin River. At the downstream end of the Project area, the Mendota Dam dams the San Joaquin River to create the Mendota Pool (Pool). During flood releases, the boards are removed at the dam, allowing the backwatered Pool to become part of the flowing river.

Portions of the existing river corridor in Reach 2B are privately owned. Land use surrounding the project area is primarily agriculture with the exception of the water management facilities at the Pool. Agricultural uses in the Project area include row crops, orchards and vineyards.

#### 2.5 DESCRIPTIONS OF STRUCTURES, ROADS AND OTHER IMPROVEMENTS

Two or three farmhouses with assorted farm buildings were noted on the southeast portion of the Project area. Several water diversions, canals, lift stations, and groundwater wells are located within the Project area. In addition, electrical and natural gas distribution lines and water pipelines lie within the Project area.

#### 2.6 **CURRENT ADJOINING PROPERTY USES**

Land use surrounding the Project area is primarily agriculture with the exception of the water management facilities at the Mendota Pool. Mendota Airport is located within a half mile of the southwestern boundary of the Project area, and the town of Mendota is located about a mile from the Project area.

URS did not identify adjacent properties representing a potential environmental concern during the site reconnaissance or review of the environmental databases (discussed in Section 4.0).

As part of AAI, additional inquiries are required to be conducted by the purchaser of the property. These inquiries include:

- Identification of environmental cleanup liens against the subject property;
- Specialized knowledge or experience regarding the subject property;
- Relationship of the purchase price to the fair market value if the subject property was not contaminated;
- Commonly known or reasonably ascertainable information regarding the subject property;
- Degree of obviousness of the presence or likely presence of contamination at the subject property.

The SJRRP Team provided information on the current and historical uses of the subject property. Information provided by the SJRRP Team is included throughout the report.

URS requested information from SJRRP regarding environmental liens or activity and use limitations; specialized knowledge; knowledge of valuation reduction for environmental issues; owner, site manager, and occupant information; reason for conducting the Phase I ESA; and any other information pertinent to the conducting a Phase I ESA (including previous environmental assessments) for the subject property.

#### TITLE RECORDS 3.1

A title report was not provided to URS for the subject property, nor was obtaining a title report within URS' scope of work.

#### 3.2 ENVIRONMENTAL LIENS OR ACTIVITY AND USE LIMITATIONS

No information regarding the existence of environmental liens or activity and use limitations associated with the subject property was provided to URS by SJRRP. URS ordered an environmental liens and activity and use limitations report from EDR for the Project area. The information received from EDR indicated that there are no environmental liens or activity and use limitations reported for the Project area. A copy of the environmental liens and activity and use limitations report is included in Attachment A.

#### 3.3 SPECIALIZED KNOWLEDGE

No specialized knowledge, beyond what is discussed throughout this report, was conveyed to URS during the preparation of this report.

#### 3.4 VALUATION REDUCTION FOR ENVIRONMENTAL ISSUES

No information was conveyed to URS that the property value of the subject property has been reduced due to environmental issues.

#### 3.5 OWNER, SITE MANAGER AND OCCUPANT INFORMATION

The Project area along the San Joaquin River between the Chowchilla Bifurcation Structures and the Mendota Dam is owned by the United States Bureau of Reclamation and the California Department of Water Resources. Portions of the existing river corridor in Reach 2B are privately owned.

#### REASON FOR CONDUCTING PHASE I ESA 3.6

The SJRRP Team indicated that this Phase I ESA was requested in connection with the San Joaquin River Restoration Project Alternatives EIR.

#### 3.7 OTHER USER-PROVIDED INFORMATION

URS reviewed the "San Joaquin River Restoration Program Draft Program Environmental Impact Statement/Report" prepared by SJRRP, dated April 2011. The report indicated the following:

One site in Reach 2 is listed in the State Water Resources Control Board (SWRCB) Geotracker database. The Mendota Landfill is considered by SWRCB to have open status and potential volatile organic compound contamination.

The open status and potential contamination of the Mendota Landfill was not confirmed EDR, which states that the Mendota Solid Waste Disposal facility was a permitted solid waste disposal site that was clean closed on December 31, 1981. Since the landfill is not within the boundaries of the Project area, and it is downgradient of the Project area, the Mendota Landfill is not considered a potential REC.

No sites listed in the Department of Toxic Substances Control Board (DTSC) Cortese List, SWRCB Geotracker and Environmental Protection Agency (EPA) Environmental atabases are located in the Chowchilla Bypass portion of the Project area. Contaminated sites, however, are likely to occur near tributaries of the Chowchilla Bypass.

#### 4.1 STANDARD ENVIRONMENTAL RECORDS

A regulatory database search report was prepared for the subject property by EDR on October 31, 2011 in accordance with the ASTM recommended guidelines, and is presented in Attachment A in electronic format. EDR reviews databases compiled by federal, state, and local governmental agencies. URS reviewed the EDR database to evaluate whether activities on or near the subject property have the potential to create a REC on the subject property. The EDR report searches properties within a specified distance that in some instances extends beyond the ASTM standard search radii.

The regional topography in the vicinity of the subject property has an overall slope to the west per the USGS topographic map. Therefore, as shallow groundwater flow would be expected to generally follow the topographic gradient, groundwater is expected to predominantly flow to the west. Therefore, sites located east of the Project area are considered to be topographically and hydrologically upgradient.

The goal of reviewing the database report is to identify facilities that have known and documented environmental problems that may negatively impact the subject property. Subject property and adjacent property listings are discussed below. Other listed facilities, which are not listed in the database as "closed" or "no further action" (including "No Further Remedial Action Planned" or NFRAP), or are located topographically upgradient of the subject property, within the database search distances are discussed below.

The following sites within the Project area, or on the boundary of the specified Project area, were identified in the database report:

- Paramount Farming Company, 10317 Eastside Drive, Firebaugh, CA
- Mendota Solid Waste Disposal, ½ mile east of Bass Avenue, Mendota, CA
- Frank A Logoluso Farms, 2369 San Mateo Avenue, Mendota, CA
- AES Mendota/Covanta Mendota LP, 400 Guillen Parkway, Mendota, CA

Paramount Farming Company at 10317 Eastside Drive in Firebaugh, CA, is located on the northern boundary of the Project area. The site was listed in the HAZNET database, a DTSC database of hazardous waste manifests. The site has been identified as having 2.4 tons of asbestos containing waste, and the disposal method is listed as landfill or surface impoundment that will be closed as a landfill (to include on-site treatment and/or stabilization). The site represents a potential environmental concern to the Project area due to the presence of asbestos containing waste.

Mendota Solid Waste Disposal is located half a mile east of Bass Avenue, near the Fresno Slough in Mendota, CA. The site is located on the southwestern boundary of the Project area, near the Mendota Pool. The site was listed in the Integrated Waste Management Board's Solid Waste Information System (SWIS) database as a Solid Waste Facility/Landfill (SWF/LF) site. The Mendota Solid Waste Disposal facility was a permitted solid waste disposal site that was clean closed on December 31, 1981. The site is not expected to represent an environmental concern to the Project area.

SECTIONFOUR Records Review

Frank A. Logoluso Farms at 2369 San Mateo Avenue in Mendota, CA, is located within the Project area, south of the San Joaquin River. The site was listed in the HAZNET database, a DTSC database of hazardous waste manifests. The site has been identified as having 0.3753 tons of waste oil and mixed oil. The site is not expected to represent an environmental concern to the Project area.

AES Mendota/Covanta Mendota LP at 400 Guillen Parkway in Mendota, CA, is located on the western boundary of the Project area, near Mendota Airport. The biomass power plant was listed in several federal and California databases, as described below:

## 1. Federal Records

- Resource Conservation and Recovery Act (RCRA) Small Quantity Generator (RCRA-SQG) with no violations.
- Facility Index System (FINDS).

## 2. State and Local Records

- California Water Resources Control Board (SWRCB) Waste Management Unit Database System (WMUDS/SWAT) -- The facility generates waste as part of the industrial/manufacturing process.
- SWRCB Waste Discharge System (WDS) -- The facility treats and/or disposes of liquid or semisolid wastes as part of its industrial/manufacturing process, and has an Active status to have a continuous or seasonal discharge that is under Waste Discharge Requirements.
- SWRCB Spills, Leaks, Investigations and Cleanup (SLIC) program The facility has
  had an open site assessment status with the Central Valley RWQCB since April 20,
  2010, due to an unauthorized release from an underground storage tank. Corrective
  action is underway.
- CUPA Fresno The facility is listed as a large hazardous materials handler and large quantity hazardous waste generator; contaminated site; and has aboveground storage tank (AST) capacity of 1,320 to 9,999 gallons.
- AST The facility has an AST capacity of 1,320 gallons.
- SWRCB Enforcement Actions (ENF) Notice of violation (NOV) issued on April 12, 2004 for numerous violations of Waste Discharge Requirements, including freeboard level being less than 2 feet, primary liner leaking, and unauthorized discharge to land from sprayer. An unknown NOV was issued on September 15, 2000. An additional NOV was issued on August 24, 2000, in regards to a workplan by Geological Technics, Inc. to address an NOV received on June 26, 2000. The NOV requested additional documentation of a concrete cover. The June 26, 2000 NOV was in regards to WDR violations in which electrical conductance, total dissolved solids, chloride, and sulfate concentrations in downgradient well MW-2 had increased to above background levels. An NOV issued on June 12, 2000 indicated that there were five violations of the WDR Order No. 97-135.
- HAZNET -- The facility was listed in the HAZNET database, a DTSC database of hazardous waste manifests. In 2000, the facility was identified as having 1.2718 tons

of waste oil and mixed oil. In 1999, the facility was identified as having 0.3336 tons of waste oil and mixed oil; 0.6545 tons of aqueous solution with total organic residues less than 10 percent; 0.1328 tons of liquids with halogenated organic compounds; and 0.0417 tons of hydrocarbon solvents (benzene, hexane, Stoddard, etc.).

Toxics and criteria pollutant emissions data collected by the Air Resources Board (ARB) and local air pollution agencies (EMI) – The facility was listed as having annual air emissions of total organic hydrocarbon gases, reactive organic gases, carbon monoxide emissions, oxides of nitrogen, oxides of sulphur, particulate matter, and particulate matter less than 10 micrometers.

The AES Mendota/Covanta Mendota LP facility is located downgradient of the Project area and on the southwestern boundary. The site is not expected to represent a potential environmental concern to the Project area.

The following sites adjacent to the Project area were identified in the database report:

Mendota Junior High School Site, 1200 Belmont Avenue, Mendota, CA

The Mendota Junior High School Site at 1200 Belmont Avenue in Mendota, CA is located approximately 0.75 miles downgradient of the southwestern corner of the Project area. The site was listed in the state school (SCH) database containing proposed and existing school sites that are being evaluated by DTSC for possible hazardous materials contamination. The site was also listed in DTSC's ENVIROSTOR database of sites that have known contamination. The past use of the site was agricultural, row crops. A Preliminary Endangerment Assessment Report was prepared on May 22, 2006. The site received a No Further Action status on May 22, 2006. Since the site is 0.75 miles downgradient of the southwestern corner of the Project area, the site is not expected to represent an environmental concern to the Project area.

Forty unmappable/orphan sites were listed in the EDR report. Due to poor or inadequate address information they could not be accurately located by EDR. Based on URS' review of available address information, approximately 3 of the 40 unmappable/orphan sites may be located within one mile of the Project area. These sites include the following:

- Ray Baldridge, 6353 Road 8 1/2, Firebaugh, CA
- Silver Creek Packing Company Shop, 2158 Bass Avenue, Mendota, CA
- Mendota Site, 1 mile northeast of Highway 33

Ray Baldridge at 6353 Road 8 ½ in Firebaugh, CA is located within one mile northwest and downgradient of the Project area. This site is listed in the state SWEEPS underground storage tank (UST) database maintained by the SWRCB, because it has an UST. Since the site is downgradient of the northwestern corner of the Project area, the site is not expected to represent an environmental concern to the Project area.

Silver Creek Packing Company Shop at 2158 Bass Avenue in Mendota, CA is located within one mile west and downgradient of the Project area. The site is listed in the HIST CORTESE, LUST and HIST LUST databases because it had a leaking UST (LUST), according to the EDR report. Since the site is downgradient of the western boundary of the Project area, the site is not expected to represent an environmental concern to the Project area.

**SECTION**FOUR **Records Review** 

The Mendota Site located one mile northeast of Highway 33 in Mendota, CA is located within one mile west and downgradient of the Project area. The site is listed in the CERC-NFRAP database, a federal database of Comprehensive Environmental Response, Compensation, and Liability Information System (CERCLIS) No Further Remedial Action Planned sites. Since the site is downgradient of the western boundary of the Project area, the site is not expected to represent an environmental concern to the Project area.

#### 4.2 ADDITIONAL ENVIRONMENTAL RECORD SOURCES

URS reviewed the SWRCB GeoTracker, DTSC Envirostor and EPA Envirofacts databases for additional site information. The SWRCB GeoTracker database listed several other LUST sites within 1 mile of the southwestern boundary of the Project area; however, these sites are downgradient and sufficiently far enough away from the project area that they are not expected to represent an environmental concern to the Project area.

URS did not attempt to contact public agencies for this Phase I ESA.

#### 4.3 HISTORICAL USE INFORMATION

Based on a review of the available historical documentation, the Project area was undeveloped land used for agricultural purposes from at least 1925 until the 1950s. From the late 1950s until the present, the Project area was developed with the Mendota Dam, the Mendota Pool, the Chowchilla Bifurcation Structures, sewage treatment plant, levees, marshlands, and farmland.

Copies of pertinent portions of historical research documents reviewed and discussed below are presented in Attachment B in electronic format.

#### 4.4 **AERIAL PHOTOGRAPHS**

URS ordered historical aerial photographs covering the subject property from EDR for the years 1937, 1955, 1965, 1974, 1981, 1987, 1998, 2009 and 2010. The aerial photographs were reviewed to identify potential sources of visible contamination at the time the photographs were taken. A summary evaluation of the above referenced aerial photographs follows:

- Review of the 1937 aerial photo revealed that the Project area and adjacent properties were undeveloped and agricultural/ranch land. State Highways 130 and 180 were present near the slough. In addition, unimproved roads criss-crossed the Project area.
- Many changes to the Project area occurred between 1937 and 1955. The Mendota Dam 1955 – was depicted in the photo, and a sewage disposal facility with one building and two ponds had been built adjacent to the Fresno Slough. The Fresno Slough was larger than in 1937, and areas that were once shrublands along the Slough were shown as being covered in water. Mowry Lake was no longer visible. Levees were built along the eastside of the Slough and on the north and south banks of the San Joaquin River. Willow Slough was now evident north of the river, and linked to the river near a gaging station. Shrublands were more evident on the banks of the river, and the inundated areas south of the river appear to have been converted to farms. Ranches and farms were evident in the Project area.

**SECTION**FOUR Records Review

1965 – The Mendota Pool was depicted, and the sewage disposal facility had one building and two pools adjacent to the Fresno Slough, south of Mendota Pool. The city of Mendota is shown, as is the small reservoir/water tank just east of the city, and gas and water wells were scattered north of the San Joaquin River. The inundated areas east of the Slough had become much smaller, and most of it had been converted to farmland. Ranches and farms were evident in the Project area. No other major changes were depicted to the Project area or adjacent properties from 1955.

- 1974 The sewage disposal facility grew much larger between 1965 and 1974. In 1974, the facility had two buildings, and four ponds, and two to three marshland areas. The Mendota Pool had also been made larger, and the Mowry Canal was gone. Willow Slough/Chowchilla Canal north of the river had become much larger and appeared to be used as a bypass, with levees on both sides of the Canal, and a gaging station at the San Joaquin River. Formerly inundated areas east of the Fresno Slough appeared dry, and converted to farmland. A large lake/pond is shown just south of a bend in the San Joaquin River. A portion of the Mendota Airport runway is shown west of the Fresno Slough. Ranches and farmland are depicted on both sides of the river, and in the Project area.
- 1981 The sewage disposal plant had grown much larger, and now had nine to ten ponds, and no buildings. According to the EDR report, the Mendota Solid Waste Disposal Facility (depicted in the same location as the sewage disposal plant) was closed in 1981. The Mendota Airport runway and buildings are shown west of the Fresno Slough. The Chowchilla Canal north of the river was shown and appeared to be used as a bypass, with levees on both sides of the Canal, and a gaging station at the San Joaquin River. Marshlands were still present east of the Fresno Slough, but the ponds were much smaller, if not converted to farmland. The large lake/pond shown just south of a bend in the San Joaquin River, appeared smaller and drier. Ranches and farmland are depicted on both sides of the river, and in the Project area.
- 1987 The Mendota Solid Waste Disposal Facility (depicted in the same location as the sewage disposal plant) still had 10 ponds, but four of them were smaller, possibly buried with soil. Some kind of stadium-like structure was constructed east of the Fresno Slough and south of the Project area. The lake/pond shown just south of a bend in the San Joaquin River had nearly disappeared. No other major changes were depicted to the Project area or adjacent properties from 1981.
- 1998 AES Mendota/Covanta Mendota LP biomass plant and associated buildings is shown west of the Fresno Slough, near Mendota Airport. The area of the former sewage disposal plant/Mendota Solid Waste Disposal Facility had undergone changes, and appeared to have numerous ponds and plots of land in the vicinity. Lines, possibly transmission lines, could be seen near the biomass plant west of the Fresno Slough. Ranches and farms were scattered throughout the Project area, and an area south of the river appeared to have been converted to vineyards. Some inundated areas were visible, but most of the land around the Fresno Slough, San Joaquin River and Chowchilla Bypass appeared to be used as farmland.
- **2009** No other major changes were depicted to the Project area or adjacent properties from 1998.

2010 -More development is evident in the area of the former sewage disposal plant/Mendota Solid Waste Disposal Facility. Some areas of inundation are shown east of the Fresno Slough, but no other major changes were depicted to the Project area or adjacent properties from 2009.

Based on a review of the historical aerial photographs, no RECs were identified.

#### 4.5 TOPOGRAPHIC MAPS

URS reviewed USGS 15-minute series topographic maps of the Tranquility, California quadrangle dated 1946, and the Firebaugh, California quadrangle provided by EDR dated 1948, 1959 and 1962; and 7.5-minute series topographic maps of the Tranquility, California quadrangle dated 1924, 1947, 1948, 1956 and 1984; the Firebaugh, California quadrangle dated 1956 and 1984; and the Mendota Dam, California quadrangle dated 1924, 1947, 1948, 1956, 1984. A summary evaluation of the topographic maps follows:

- 1924 The Project area and adjacent properties were depicted as undeveloped and agricultural/ranch land. The Fresno Slough was named the Kings River Slough in 1924. An unnamed dam was located in the same location as the present Mendota Dam, and was at an elevation of 160 feet above mls. Ponds and lakes are shown east of the Slough, and sandy soil is shown on the banks of the San Joaquin River north of the dam. State Highways 130 and 180 were present near the Kings River Slough, and the Southern Pacific Railroad crossed over the Kings River Slough south of the Project area. The Southern Pacific Railroad route ran north and south and east and west through the Project area. In addition, unimproved roads criss-crossed the Project area. Pomona Ranch and White House Ranch were depicted north of the San Joaquin River, likely within the Project area. Herminghaus Ranch was depicted southeast of the Project area, but north of State Highway 180. Mowry Lake was shown just south of the San Joaquin River, and the Columbia Canal and the Mowry Canal were shown north and south and of the river, respectively.
- 1946 The Project area and adjacent properties were still depicted as undeveloped and agricultural/ranch land. Kings River Slough name was changed to the Fresno Slough. The town of Tranquility had been built, and many unimproved roads criss-crossed the area south of Whites Bridge Road/State Highway 180 and north of Tranquility. The city street blocks of Tranquility are evident south of the Fresno Slough. The Fresno Slough By-Pass was depicted south of Southern Pacific Railroad, near the town of Tranquility. Levees were built south and north of the Fresno Slough. Heminghuas Ranch had two buildings in 1946.
- The dam on the San Joaquin River was labeled the Mendota Dam. The town of 1947 – Mendota had been built, and the Chowchilla Canal was depicted north of the San Joaquin River. The Pomona Ranch north of the river had grown and increased the number of buildings, and the Mowry Ranch was shown on the southern bank of the San Joaquin River, east of the Fresno Slough. Small levees are evident between the Mowry Ranch and the Mowry Canal. Ponds and lakes are depicted east of the Slough and south of the river. Gas wells are shown north of the Project area.

**SECTION**FOUR Records Review

1948 – Levees were built on both the north and south banks of the San Joaquin River. Shrubland was depicted around the San Joaquin River and the Fresno Slough. Sandy soil is shown on the banks of the San Joaquin River north of the Mendota Dam. Lakes and ponds were present east of the Fresno Slough and south of the San Joaquin River. Little else had changed from 1947.

- Many changes to the Project area occurred between 1948 and 1956. The Mendota Pool 1956 – was depicted, and a gaging station had been installed on the Mendota Dam. The Mendota Dam elevation had decreased to 155 ft above mls. A sewage disposal facility with one building and two ponds had been built adjacent to the Fresno Slough, south of Mendota Pool. The Fresno Slough was larger than in previous years, and areas that were once shrublands along the Slough were shown as being covered in water. The lakes/ponds that were adjacent to the east of the Slough had become larger, and channels were evident linking the Slough to the lakes/ponds. Mowry Lake was no longer visible. Levees were built along the eastside of the Slough and on the north and south banks of the San Joaquin River. Shrublands were more evident on the banks of the river, and the inundated areas east of the Slough and south of the river were gone. The levees had pumps, and the levees joined east of the Slough and south of the river. A flume pump was added to the Columbia Canal on the north bank of the river. The Delta-Mendota Canal with a lock was depicted southwest of the Mendota Pool. Helm Ditch was constructed west of the river and north of Mendota Dam near Helm Ranch. Willow Slough was now evident north of the river, and linked to the river near the gaging station. Mowry Ranch was still present, and Pomona Ranch had grown and added more buildings. Yearout Ranch was shown north of State Highway 180 and east of the Slough. The town of Mendota grew larger, and a reservoir was located east of the town. Gas and water wells were scattered north of the San Joaquin River. The land south of Whites Bridge Road/State Highway 180 and east of the Fresno Slough near the town of Tranquility had been converted into marshland and ponds. The land north of State Highway 180 and east of the Slough had been turned into fish rearing ponds and marshland.
- 1962 No major changes were depicted to the Project area or adjacent properties. The town of Mendota had grown larger. Pomona Ranch had downsized, and Mowry Ranch was still present.
- 1984 The sewage disposal plant had grown much larger, and now had nine to ten ponds. According to the EDR report, the Mendota Solid Waste Disposal (depicted in the same location as the sewage disposal plant) was closed in 1981. The Mendota Pool had also been made larger, and the Mowry Canal was gone. The Chowchilla Canal north of the river had become much larger and appeared to be used as a bypass. Mowry Ranch had grown to three buildings, Helm Ranch had grown larger and Pomona Ranch had gotten smaller. The fish rearing ponds north of State Highway 180 had grown much larger than in 1962, and it appears that vineyards had been planted near Yearout Ranch and on both sides of Southern Pacific Railroad. Marshlands were still present east of the Fresno Slough, but the ponds were gone. The area east of Fresno Slough and south of State Highway 180 had been designated Alkali Sink Ecological Reserve.

Based on a review of the historical topographic maps, no RECs were identified.

**SECTION**FOUR **Records Review** 

#### SANBORN FIRE INSURANCE MAPS 4.6

URS ordered Sanborn Fire Insurance Maps (Sanborns) for the Project area from EDR. EDR's response indicated that Sanborn map coverage is not available for the subject property and its vicinity.

#### **CITY DIRECTORIES** 4.7

URS did not request historical city directory information from EDR for the Project area, since the Project area is so large, and no cities are present within the Project area.

#### 5.1 METHODOLOGY AND LIMITING CONDITIONS

Mr. Joe Morgan of URS' Oakland office toured the Site on August 2, 2011 as part of an EIR team tour. The tour was conducted by the team leaders from Bureau of Reclamation, Cardno Entrix and URS. The weather was clear and hot.

The tour started at the Mendota Dam/Pool. The team observed the Mendota Dam and the Mendota Pool. The team also observed the nearby downstream portion of the San Joaquin River past the Dam with riverine vegetation along the riverbank, a public access point, and the surrounding agricultural land devoted to row crops. The team also observed a small residential community downgradient of the Mendota Dam.

The team then drove to the Chowchilla Bifurcation Structure and observed: the two dams, the up- and down-stream portion of the river, and the Chowchilla By-Pass. The Chowchilla By-Pass was dry during the tour, as it is only used for flood control purposes. The banks of the river were lined with riverine vegetation. All three Dams within the project area are within fenced enclosures with locked gates, and are not open to the public.

The surrounding land is used for agricultural purposes, including: row crops, orchards, and vineyards. Two to three farmhouses with assorted farm buildings were noted on the southeast portion of the project site. One outbuilding was constructed of older style sheet metal, likely painted with lead containing paint. The same farmstead may have an underground storage tank.

#### INTERIOR AND EXTERIOR OBSERVATIONS 5.2

The Mendota Dam dams the San Joaquin River and creates the Mendota Pool, which is used to support the surrounding agricultural land uses. Chowchilla Bifurcation Structures are used for flood control purposes by the California Department of Water Resources. The normal San Joaquin river flow is released into the San Joaquin river channel. Under flood conditions, the bifurcation dam is opened to spilt the flow between the San Joaquin River channel and the normally dry Chowchilla by-pass channel.

Visual observations were made of the surrounding properties to identify potential sources of environmental concern. Properties in the immediate vicinity of the subject property were observed during the site tour. Land uses in the immediate vicinity of the subject property were mostly agricultural. A small cluster of homes was noted across the road downstream from the Mendota Dam. A public park was noted upstream from the Mendota Dam.

#### 5.3 HAZARDOUS SUBSTANCES AND PETROLEUM PRODUCTS

Potential hazardous materials likely stored and used within the project area include the following categories:

- Historical and currently used herbicides and pesticides.
- Fuels, such as diesel and gasoline.
- Lead-based paint.
- Asbestos containing materials.

**SECTION**FIVE Site Reconnaissance

- Solvents for solvent plastic-pipe welding.
- Anti-freeze and lubricants for farm equipment and family vehicles.
- Lead acid batteries.
- Fertilizers and other soil amendments.
- Electronic equipment: transformers, transformer oils.

## 5.4 UNDERGROUND/ABOVEGROUND STORAGE TANKS

URS observed one potential underground storage tank (USTs) vent pipe. The Project area is not listed in the environmental databases as having registered USTs.

## 5.5 PCB-CONTAINING AND HYDRAULIC EQUIPMENT

One transformer was noted by the farmhouses on the eastern end of the project site. No other transformers were observed by URS on the subject property. A number of electrical service lines were noted on the subject property to service the bifurcation structure, farm houses, and irrigation pumps. No high-tension power lines, utility transmission equipment, or substations were observed on or adjacent to the subject property. Pacific Gas and Electric (PG&E) has removed all PCBs from their system, so only privately-owned old electrical equipment is suspect for PCB containing di-electric fluids.

## 5.6 SOLID AND HAZARDOUS WASTES

Solid wastes generated by the families that live in the Project area are disposed of by the local garbage company, Madera Disposal Inc.

## 5.7 DRAINS AND SUMPS

No drains or sumps were observed. Stormwater ditches were observed alongside the roads in the area.

## 5.8 WASTEWATER

Sanitary wastewater is likely discharged to the homeowners' septic tanks.

## 5.9 UTILITIES

URS assumes that farm houses use wells for domestic and agricultural water supply. Electric services are provided by PG&E. Most homes in the agricultural area are likely serviced by propane gas for home heating.

## **5.10 WELLS**

A number of agricultural water wells were observed during the site tour. URS assumes that the two to three farm houses are served by wells for drinking water. URS ordered a Well Search

Report from EDR (Attachment C). Numerous state water wells and two state oil and gas wells identified as being located within the Project area. An additional six state oil and gas wells are located within a one mile radius of the Project area.

#### PITS, PONDS, AND LAGOONS 5.11

No pits, ponds or lagoons were observed on the subject property during the property visit.

## OTHER PHYSICAL EVIDENCE OF CONTAMINATION

No physical evidence of contamination was observed on the subject property during URS' site reconnaissance.

**SECTIONS IX Conclusions** 

URS has performed a Phase I ESA in conformance with the scope and limitations of ASTM Practice E 1527-05 of the Mendota Pool Bypass and Reach 2B Improvements Project located in the area of the Chowchilla Bifurcation Structures and downstream to Mendota Dam in Mendota, Fresno and Madera Counties, California (subject property). Any exceptions to, or deletions from, this practice are described in Section 1.4 of this report. This assessment has revealed two RECs or HRECs in connection with the subject property:

- Paramount Farming Company at 10317 Eastside Drive in Firebaugh, CA, is located on the northern boundary of the Project area. The site has been identified as having 2.4 tons of asbestos containing waste, and the disposal method is listed as landfill or surface impoundment that will be closed as a landfill (to include on-site treatment and/or stabilization). The site represents a potential environmental concern to the Project area due to the presence of asbestos containing waste.
- Because the Project area was historically used as farmland, pesticide/herbicide residuals may be present in the soil. However, features were not identified (e.g., impoundments, bulk storage facilities or crop dusting air strips) that suggested the handling or storage of significant quantities of pesticides and/or herbicides in the Project area. The Project area represents a historical potential environmental concern to the Project area due to potential for pesticide/herbicide residuals may be present in the soil.

During this assessment, URS identified no significant data gaps in reasonably ascertainable information reviewed and described in this report regarding the Project area, which would be expected to impact our conclusions.

## **SECTIONSEVEN**

## **Signatures of Environmental Professionals**

We declare that, to the best of our professional knowledge and belief, we meet the definition of Environmental Professional as defined in §312.10 of 40 CFR 312 and we have the specific qualifications based on education, training, and experience to assess a property of the nature, history, and setting of the subject property. We have developed and performed the all appropriate inquiries in conformance with the standards and practices set forth in 40 CFR Part 312.

April Ann Giangerelli Joe Morgan Senior Environmental Engineer Senior Project Manager/Senior Reviewer

- ASTM, Standard Practice Environmental Site Assessments: Phase I Environmental Site Assessment Process, Standard E 1527-05. November 2005.
- EDR, The EDR Aerial Photo Decade Package, Inquiry Number 3217783.1s, dated December 8, 2011.
- EDR, The EDR Historical Topographic Map Report, Inquiry Number 3196001.2, dated October 31, 2011.
- EDR, The EDR DataMap<sup>TM</sup> Area Study, Inquiry Number 3196001.1s, dated October 31, 2011.
- EDR, The EDR DataMap<sup>TM</sup> Well Search Report, Inquiry Number 3196001.1w, dated December 1, 2011.
- EDR, The EDR Sanborn® Map Report No Coverage, Inquiry Number 3217246.1, dated December 1, 2011.

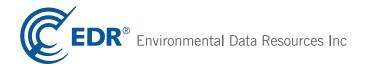
# Attachment A Regulatory Records Documentation

# San Joaquin River Restoration Project Alternatives Mendota, CA 93640

Inquiry Number: 3196001.1s

October 31, 2011

## **EDR DataMap™ Area Study**



**Thank you for your business.** Please contact EDR at 1-800-352-0050 with any questions or comments.

## **Disclaimer - Copyright and Trademark Notice**

This Report contains certain information obtained from a variety of public and other sources reasonably available to Environmental Data Resources, Inc. It cannot be concluded from this Report that coverage information for the target and surrounding properties does not exist from other sources. NO WARRANTY EXPRESSED OR IMPLIED, IS MADE WHATSOEVER IN CONNECTION WITH THIS REPORT. ENVIRONMENTAL DATA RESOURCES, INC. SPECIFICALLY DISCLAIMS THE MAKING OF ANY SUCH WARRANTIES, INCLUDING WITHOUT LIMITATION, MERCHANTABILITY OR FITNESS FOR A PARTICULAR USE OR PURPOSE. ALL RISK IS ASSUMED BY THE USER. IN NO EVENT SHALL ENVIRONMENTAL DATA RESOURCES, INC. BE LIABLE TO ANYONE, WHETHER ARISING OUT OF ERRORS OR OMISSIONS, NEGLIGENCE, ACCIDENT OR ANY OTHER CAUSE, FOR ANY LOSS OF DAMAGE, INCLUDING, WITHOUT LIMITATION, SPECIAL, INCIDENTAL, CONSEQUENTIAL, OR EXEMPLARY DAMAGES. ANY LIABILITY ON THE PART OF ENVIRONMENTAL DATA RESOURCES, INC. IS STRICTLY LIMITED TO A REFUND OF THE AMOUNT PAID FOR THIS REPORT. Purchaser accepts this Report "AS IS". Any analyses, estimates, ratings, environmental risk levels or risk codes provided in this Report are provided for illustrative purposes only, and are not intended to provide, nor should they be interpreted as providing any facts regarding, or prediction or forecast of, any environmental risk for any property. Only a Phase I Environmental Site Assessment performed by an environmental professional can provide information regarding the environmental risk for any property. Additionally, the information provided in this Report is not to be construed as legal advice.

Copyright 2006 by Environmental Data Resources, Inc. All rights reserved. Reproduction in any media or format, in whole or in part, of any report or map of Environmental Data Resources, Inc., or its affiliates, is prohibited without prior written permission.

EDR and its logos (including Sanborn and Sanborn Map) are trademarks of Environmental Data Resources, Inc. or its affiliates. All other trademarks used herein are the property of their respective owners.

## TARGET PROPERTY INFORMATION

## **ADDRESS**

MENDOTA, CA 93640 MENDOTA, CA 93640

## **DATABASES WITH NO MAPPED SITES**

No mapped sites were found in EDR's search of available ("reasonably ascertainable ") government records within the requested search area for the following databases:

## **FEDERAL RECORDS**

NPL	National Priority List
	Proposed National Priority List Sites
	National Priority List Deletions
NPL LIENS	Federal Superfund Liens
CERCLIS	Comprehensive Environmental Response, Compensation, and Liability Information System
CERC-NFRAP	CERCLIS No Further Remedial Action Planned
LIENS 2	. CERCLA Lien Information
CORRACTS	Corrective Action Report
RCRA-TSDF	RCRA - Treatment, Storage and Disposal
RCRA-LQG	RCRA - Large Quantity Generators
RCRA-CESQG	RCRA - Conditionally Exempt Small Quantity Generator
RCRA-NonGen	RCRA - Non Generators
US ENG CONTROLS	. Engineering Controls Sites List
US INST CONTROL	Sites with Institutional Controls
ERNS	Emergency Response Notification System
HMIRS	Hazardous Materials Information Reporting System
DOT OPS	Incident and Accident Data
US CDL	. Clandestine Drug Labs
US BROWNFIELDS	A Listing of Brownfields Sites

DOD...... Department of Defense Sites FUDS..... Formerly Used Defense Sites LUCIS.....Land Use Control Information System CONSENT..... Superfund (CERCLA) Consent Decrees ROD...... Records Of Decision

UMTRA...... Uranium Mill Tailings Sites
DEBRIS REGION 9...... Torres Martinez Reservation Illegal Dump Site Locations

ODI...... Open Dump Inventory MINES..... Mines Master Index File

TRIS...... Toxic Chemical Release Inventory System

TSCA..... Toxic Substances Control Act

FTTS......FIFRA/ TSCA Tracking System - FIFRA (Federal Insecticide, Fungicide, & Rodenticide

Act)/TSCA (Toxic Substances Control Act)

HIST FTTS..... FIFRA/TSCA Tracking System Administrative Case Listing

SSTS..... Section 7 Tracking Systems

ICIS...... Integrated Compliance Information System

PADS..... PCB Activity Database System MLTS..... Material Licensing Tracking System RADINFO...... Radiation Information Database

RAATS......RCRA Administrative Action Tracking System

SCRD DRYCLEANERS...... State Coalition for Remediation of Drycleaners Listing US HIST CDL..... National Clandestine Laboratory Register

PCB TRANSFORMER...... PCB Transformer Registration Database FEDERAL FACILITY..... Federal Facility Site Information listing COAL ASH DOE...... Sleam-Electric Plan Operation Data FEMA UST..... Underground Storage Tank Listing

COAL ASH EPA..... Coal Combustion Residues Surface Impoundments List

## STATE AND LOCAL RECORDS

HIST Cal-Sites \_\_\_\_\_ Historical Calsites Database CA BOND EXP. PLAN..... Bond Expenditure Plan Toxic Pits...... Toxic Pits Cleanup Act Sites NPDES Permits Listing

Cortese "Cortese" Hazardous Waste & Substances Sites List HIST CORTESE Hazardous Waste & Substance Site List

SWRCY..... Recycler Database

LUST..... Geotracker's Leaking Underground Fuel Tank Report

CA FID UST..... Facility Inventory Database UST\_\_\_\_\_ Active UST Facilities

HIST UST..... Hazardous Substance Storage Container Database

LIENS..... Environmental Liens Listing SWEEPS UST..... SWEEPS UST Listing

CHMIRS...... California Hazardous Material Incident Report System

LDS..... Land Disposal Sites Listing MCS..... Military Cleanup Sites Listing Notify 65..... Proposition 65 Records DEED..... Deed Restriction Listing

VCP...... Voluntary Cleanup Program Properties

DRYCLEANERS..... Cleaner Facilities

WIP..... Well Investigation Program Case List

CDL...... Clandestine Drug Labs RESPONSE...... State Response Sites

HAULERS..... Registered Waste Tire Haulers Listing HWP..... EnviroStor Permitted Facilities Listing MWMP..... Medical Waste Management Program Listing

PROC..... Certified Processors Database

HWT...... Registered Hazardous Waste Transporter Database

## TRIBAL RECORDS

INDIAN RESERV..... Indian Reservations

INDIAN ODI...... Report on the Status of Open Dumps on Indian Lands INDIAN LUST..... Leaking Underground Storage Tanks on Indian Land

INDIAN UST...... Underground Storage Tanks on Indian Land

INDIAN VCP..... Voluntary Cleanup Priority Listing

## **EDR PROPRIETARY RECORDS**

Manufactured Gas Plants\_\_\_\_ EDR Proprietary Manufactured Gas Plants

## **SURROUNDING SITES: SEARCH RESULTS**

Surrounding sites were identified.

Page numbers and map identification numbers refer to the EDR Radius Map report where detailed data on individual sites can be reviewed.

Sites listed in **bold italics** are in multiple databases.

Unmappable (orphan) sites are not considered in the foregoing analysis.

## **FEDERAL RECORDS**

RCRA-SQG: RCRAInfo is EPA's comprehensive information system, providing access to data supporting the Resource Conservation and Recovery Act (RCRA) of 1976 and the Hazardous and Solid Waste Amendments (HSWA) of 1984. The database includes selective information on sites which generate, transport, store, treat and/or dispose of hazardous waste as defined by the Resource Conservation and Recovery Act (RCRA). Small quantity generators (SQGs) generate between 100 kg and 1,000 kg of hazardous waste per month.

A review of the RCRA-SQG list, as provided by EDR, and dated 06/15/2011 has revealed that there is 1 RCRA-SQG site within the searched area.

Site	Address	Map ID	Page
AES MENDOTA	400 GUILLEN PARKWAY	4	5

FINDS: The Facility Index System contains both facility information and "pointers" to other sources of information that contain more detail. These include: RCRIS; Permit Compliance System (PCS); Aerometric Information Retrieval System (AIRS); FATES (FIFRA [Federal Insecticide Fungicide Rodenticide Act] and TSCA Enforcement System, FTTS [FIFRA/TSCA Tracking System]; CERCLIS; DOCKET (Enforcement Docket used to manage and track information on civil judicial enforcement cases for all environmental statutes); Federal Underground Injection Control (FURS); Federal Reporting Data System (FRDS); Surface Impoundments (SIA); TSCA Chemicals in Commerce Information System (CICS); PADS; RCRA-J (medical waste transporters/disposers); TRIS; and TSCA. The source of this database is the U.S. EPA/NTIS.

A review of the FINDS list, as provided by EDR, and dated 04/14/2010 has revealed that there is 1 FINDS site within the searched area.

Site	Address	Map ID	Page
AES MENDOTA	400 GUILLEN PARKWAY	4	5

#### STATE AND LOCAL RECORDS

SCH: This category contains proposed and existing school sites that are being evaluated by DTSC for possible hazardous materials contamination. In some cases, these properties may be listed in the CalSites category, depending on the level of threat to public health and safety or the, environment they pose.

A review of the SCH list, as provided by EDR, and dated 09/13/2011 has revealed that there is 1 SCH site within the searched area.

Site	Address	Map ID	Page
MENDOTA JUNIOR HIGH SCHOOL SIT	1200 BELMONT AVENUE	5	22

SWF/LF: The Solid Waste Facilities/Landfill Sites records typically contain an inventory of solid waste disposal facilities or landfills in a particular state. The data come from the Integrated Waste Management Board's Solid Waste Information System (SWIS) database.

A review of the SWF/LF list, as provided by EDR, and dated 08/22/2011 has revealed that there is 1 SWF/LF site within the searched area.

Site	Address	Map ID	Page
MENDOTA SOLID WASTE DISPOSAL	1/2 MI E/O BASS AVE BY	2	3

WDS: California Water Resources Control Board - Waste Discharge System.

A review of the WDS list, as provided by EDR, and dated 06/19/2007 has revealed that there is 1 WDS site within the searched area.

Site	Address	Map ID	Page
AES MENDOTA	400 GUILLEN PARKWAY	4	5

WMUDS/SWAT: The Waste Management Unit Database System is used for program tracking and inventory of waste management units. The source is the State Water Resources Control Board.

A review of the WMUDS/SWAT list, as provided by EDR, and dated 04/01/2000 has revealed that there is 1 WMUDS/SWAT site within the searched area.

Site	Address	Map ID	Page
AES MENDOTA	400 GUILLEN PARKWAY	4	5

SLIC: SLIC Region comes from the California Regional Water Quality Control Board.

A review of the SLIC list, as provided by EDR, and dated 09/19/2011 has revealed that there is 1 SLIC site within the searched area.

Site	Address	Map ID	Page
AES MENDOTA	400 GUILLEN PARKWAY	4	5
Facility Status: Open - Site Assessment			

AST: The Aboveground Storage Tank database contains registered ASTs. The data come from the State Water Resources Control Board's Hazardous Substance Storage Container Database.

A review of the AST list, as provided by EDR, and dated 08/01/2009 has revealed that there is 1 AST site within the searched area.

Site	Address	Map ID	Page
AES MENDOTA	400 GUILLEN PARKWAY	4	5

## **EXECUTIVE SUMMARY**

ENF: A listing of Water Board Enforcement Actions. Formal is everything except Oral/Verbal Communication, Notice of Violation, Expedited Payment Letter, and Staff Enforcement Letter.

A review of the ENF list, as provided by EDR, and dated 08/15/2011 has revealed that there is 1 ENF site within the searched area.

Site	Address	Map ID	Page
AES MENDOTA	400 GUILLEN PARKWAY	4	5

HAZNET: The data is extracted from the copies of hazardous waste manifests received each year by the DTSC. The annual volume of manifests is typically 700,000-1,000,000 annually, representing approximately 350,000-500,000 shipments. Data from non-California manifests & continuation sheets are not included at the present time. Data are from the manifests submitted without correction, and therefore many contain some invalid values for data elements such as generator ID, TSD ID, waste category, & disposal method. The source is the Department of Toxic Substance Control is the agency

A review of the HAZNET list, as provided by EDR, and dated 12/31/2010 has revealed that there are 3 HAZNET sites within the searched area.

Site	Address	Map ID	Page
PARAMOUNT FARMING COMPANY	10317 EASTSIDE DR	1	3
FRANK A LOGOLUSO FARMS	2369 SAN MATEO AVE	3	4
AES MENDOTA	400 GUILLEN PARKWAY	4	5

EMI: Toxics and criteria pollutant emissions data collected by the ARB and local air pollution agencies

A review of the EMI list, as provided by EDR, and dated 12/31/2008 has revealed that there is 1 EMI site within the searched area.

Site	Address	Map ID	Page
AES MENDOTA	400 GUILLEN PARKWAY	4	5

ENVIROSTOR: The Department of Toxic Substances Control's (DTSC's) Site Mitigation and Brownfields Reuse Program's (SMBRP's) EnviroStor database identifes sites that have known contamination or sites for which there may be reasons to investigate further. The database includes the following site types: Federal Superfund sites (National Priorities List (NPL)); State Response, including Military Facilities and State Superfund; Voluntary Cleanup; and School sites. EnviroStor provides similar information to the information that was available in CalSites, and provides additional site information, including, but not limited to, identification of formerly-contaminated properties that have been released for reuse, properties where environmental deed restrictions have been recorded to prevent inappropriate land uses, and risk characterization information that is used to assess potential impacts to public health and the environment at contaminated sites.

A review of the ENVIROSTOR list, as provided by EDR, and dated 09/13/2011 has revealed that there is 1 ENVIROSTOR site within the searched area.

Site	Address	Map ID	Page
MENDOTA JUNIOR HIGH SCHOOL SIT	1200 BELMONT AVENUE	5	22
Status: No Further Action			

# **EXECUTIVE SUMMARY**

Please refer to the end of the findings report for unmapped orphan sites due to poor or inadequate address information.

## MAP FINDINGS SUMMARY

	Database	Total Plotted
FEDERAL RECORDS		
FEDERAL RECORDS	NPL Proposed NPL Delisted NPL NPL LIENS CERCLIS CERC-NFRAP LIENS 2 CORRACTS RCRA-TSDF RCRA-LQG RCRA-SQG RCRA-CESQG RCRA-NonGen US ENG CONTROLS US INST CONTROL ERNS HMIRS DOT OPS US CDL US BROWNFIELDS DOD FUDS LUCIS CONSENT ROD UMTRA DEBRIS REGION 9 ODI MINES TRIS TSCA FTTS HIST FTTS SSTS ICIS PADS MLTS RADINFO FINDS RAATS SCRD DRYCLEANERS	000000001000000000000000000000000000000
	US HIST CDL PCB TRANSFORMER FEDERAL FACILITY COAL ASH DOE FEMA UST	0 0 0 0
STATE AND LOCAL RECO	COAL ASH EPA	0

HIST Cal-Sites

0

## MAP FINDINGS SUMMARY

	Database	Total Plotted
	CA BOND EXP. PLAN SCH Toxic Pits SWF/LF WDS WMUDS/SWAT NPDES	0 1 0 1 1 1 0
	Cortese HIST CORTESE SWRCY LUST CA FID UST	0 0 0 0 0
	SLIC UST HIST UST LIENS SWEEPS UST CHMIRS	1 0 0 0 0
	LDS MCS AST Notify 65 DEED	0 0 0 1 0
	VCP DRYCLEANERS WIP CDL ENF	0 0 0 0 0
	RESPONSE HAZNET EMI ENVIROSTOR HAULERS	0 3 1 1 0
	HWP MWMP PROC HWT	0 0 0 0
TRIBAL RECORDS		
	INDIAN RESERV INDIAN ODI INDIAN LUST INDIAN UST INDIAN VCP	0 0 0 0
EDR PROPRIETARY RECOR	RDS	
	Manufactured Gas Plants	0

## NOTES:

Sites may be listed in more than one database

Map ID Direction Distance Distance (ft.)Site

2

Direction EDR ID Number
Distance

1 PARAMOUNT FARMING COMPANY 10317 EASTSIDE DR Database(s)

**HAZNET** 

EPA ID Number

S109931342

N/A

FIREBAUGH, CA 93622

HAZNET: Year:

2008

Gepaid: CAC002635016
Contact: ROY CATANIA
Telephone: 5596591483
Mailing Name: Not reported
Mailing Address: 10302 AVENUE 7 1/2
Mailing City,St,Zip: FIREBAUGH, CA 936229611

Gen County: Fresno
TSD EPA ID: CAL000190080
TSD County: San Joaquin

Waste Category: Asbestos containing waste

Disposal Method: LANDFILL OR SURFACE IMPOUNDMENT THAT WILL BE CLOSED AS LANDFILL (TO

INCLUDE ON-SITE TREATMENT AND/OR STABILIZATION)

Tons: 2.4 Facility County: Fresno

MENDOTA SOLID WASTE DISPOSAL

SWF/LF S102359954 N/A

1/2 MI E/O BASS AVE BY SLOUGH MENDOTA, CA

SWF/LF (SWIS):

Region: STATE Facility ID: 10-AA-0008

Lat/Long: 36.4636100 / -120.22168

Owner Name: County of Fresno Planning & Res. Mgmt.

Owner Telephone: 5592624259 Owner Address: Not reported

Owner Address2: 2220 Tulare Street, Sixth Floor

Owner City, St, Zip: Fresno, CA 93721

Operator: County of Fresno Planning & Res. Mgmt.

Operator Phone: 5592624259
Operator Address: Not reported

Operator Address2: 2220 Tulare Street, Sixth Floor

Operator City,St,Zip: Fresno, CA 93721
Operator's Status: Clean Closed
Permit Date: Not reported
Permit Status: Not reported

Permitted Acreage: 0

Activity: Solid Waste Disposal Site

Regulation Status: Permitted Landuse Name: Not reported GIS Source: Мар Category: Disposal 01 Unit Number: Inspection Frequency: None Accepted Waste: Not reported Closure Date: 12/31/1981 Closure Type: Estimated

Disposal Acreage: 0

SWIS Num: 10-AA-0008
Waste Discharge Requirement Num: Not reported
Program Type: Not reported
Permitted Throughput with Units: Not reported
Actual Throughput with Units: Not reported
Permitted Capacity with Units: Not reported

Distance (ft.)Site Database(s) EPA ID Number

## MENDOTA SOLID WASTE DISPOSAL (Continued)

S102359954

**EDR ID Number** 

Remaining Capacity: Not reported Remaining Capacity with Units: Not reported

Region: STATE Facility ID: 10-AA-0008

Lat/Long: 36.4636100 / -120.22168

Owner Name: County of Fresno Planning & Res. Mgmt.

Owner Telephone: 5592624259 Owner Address: Not reported

Owner Address2: 2220 Tulare Street, Sixth Floor

Owner City, St, Zip: Fresno, CA 93721

Operator: County of Fresno Planning & Res. Mgmt.

Operator Phone: 5592624259
Operator Address: Not reported

Operator Address2: 2220 Tulare Street, Sixth Floor

Operator City,St,Zip: Fresno, CA 93721

Operator's Status: Closed
Permit Date: Not reported
Permit Status: Not reported

Permitted Acreage: 0

Activity: Large Volume Transfer/Proc Facility

Regulation Status: Surrendered Landuse Name: Not reported

GIS Source: Map

Category: Transfer/Processing

Unit Number: 02 Inspection Frequency: None Accepted Waste: Not reported Closure Date: Not reported Closure Type: Not reported Disposal Acreage: Not reported SWIS Num: 10-AA-0008 Waste Discharge Requirement Num: Not reported Program Type: Not reported

Permitted Throughput with Units: 0

Actual Throughput with Units: Not reported

Permitted Capacity with Units: 0

Remaining Capacity: Not reported Remaining Capacity with Units: Not reported

3 FRANK A LOGOLUSO FARMS 2369 SAN MATEO AVE MENDOTA, CA 93640 HAZNET \$103644753 N/A

HAZNET:

Year: 1996

Gepaid: CAL000124122

Contact: FRANK A LOGOLUSO FARMS

Telephone: 2096748897
Mailing Name: Not reported
Mailing Address: 7567 ROAD 28
Mailing City St Zip: MAPERA CAS

Mailing City, St, Zip: MADERA, CA 936379129

Gen County: Fresno

TSD EPA ID: CAD980887418

TSD County:

Waste Category: Waste oil and mixed oil

Disposal Method: R01 Tons: .3753

Map ID Direction Distance

Direction EDR ID Number

Distance (ft.)Site Database(s) EPA ID Number

## FRANK A LOGOLUSO FARMS (Continued)

S103644753

Facility County: Fresno

4 AES MENDOTA 400 GUILLEN PARKWAY MENDOTA, CA 93640 RCRA-SQG 1000191755 FINDS CAD982397606

WMUDS/SWAT
WDS
SLIC
CUPA Listings
AST
ENF
HAZNET

RCRA-SQG:

Date form received by agency: 09/01/1996

Facility name: MENDOTA BIOMASS POWER

Facility address: 400 GUILLEN PKWY

MENDOTA, CA 93640

EPA ID: CAD982397606

Mailing address: PO BOX 99

MENDOTA, CA 93640

Contact: Not reported Contact address: Not reported

Not reported

Contact country: Not reported Contact telephone: Not reported Contact email: Not reported

EPA Region: 09

Classification: Small Small Quantity Generator

Description: Handler: generates more than 100 and less than 1000 kg of hazardous

waste during any calendar month and accumulates less than 6000 kg of hazardous waste at any time; or generates 100 kg or less of hazardous waste during any calendar month, and accumulates more than 1000 kg of

hazardous waste at any time

Owner/Operator Summary:

Owner/operator name: THERMO-ELECTRON Owner/operator address: NOT REQUIRED

NOT REQUIRED, ME 99999

Owner/operator country: Not reported
Owner/operator telephone: (415) 555-1212
Legal status: Private

Owner/Operator Type: Owner
Owner/Op start date: Not reported
Owner/Op end date: Not reported

Owner/operator name: NOT REQUIRED Owner/operator address: NOT REQUIRED

NOT REQUIRED, ME 99999

Owner/operator country:

Owner/operator telephone:

Legal status:

Owner/Operator Type:

Owner/Op start date:

Owner/Op end date:

Not reported

Not reported

Map ID
Direction
Distance
Distance (ft )Sit

Distance (ft.)Site Database(s) EPA ID Number

### **AES MENDOTA (Continued)**

1000191755

**EDR ID Number** 

Handler Activities Summary:

U.S. importer of hazardous waste: No Mixed waste (haz. and radioactive): No Recycler of hazardous waste: No Transporter of hazardous waste: No Treater, storer or disposer of HW: No Underground injection activity: No On-site burner exemption: No Furnace exemption: No Used oil fuel burner: No Used oil processor: No User oil refiner: Nο Used oil fuel marketer to burner: No Used oil Specification marketer: No Used oil transfer facility: No Used oil transporter: No

### **Historical Generators:**

Date form received by agency: 04/24/1990

Facility name: MENDOTA BIOMASS POWER Classification: Large Quantity Generator

Violation Status: No violations found

FINDS:

Registry ID: 110000524077

Environmental Interest/Information System

Not reported

AFS (Aerometric Information Retrieval System (AIRS) Facility Subsystem) replaces the former Compliance Data System (CDS), the National Emission Data System (NEDS), and the Storage and Retrieval of Aerometric Data (SAROAD). AIRS is the national repository for information concerning airborne pollution in the United States. AFS is used to track emissions and compliance data from industrial plants. AFS data are utilized by states to prepare State Implementation Plans to comply with regulatory programs and by EPA as an input for the estimation of total national emissions. AFS is undergoing a major redesign to support facility operating permits required under Title V of the Clean Air Act.

The NEI (National Emissions Inventory) database contains information on stationary and mobile sources that emit criteria air pollutants and their precursors, as well as hazardous air pollutants (HAPs).

US Emissions & Generation Resource Database (EGRID) contains data on emissions and resource mix for virtually every power plant and company that generates electricity in the United States.

RCRAInfo is a national information system that supports the Resource Conservation and Recovery Act (RCRA) program through the tracking of events and activities related to facilities that generate, transport, and treat, store, or dispose of hazardous waste. RCRAInfo allows RCRA program staff to track the notification, permit, compliance, and corrective action activities required under RCRA.

Map ID Direction Distance Distance (ft.)Site

Distance
Distance (ft.)Site Database(s) EPA ID Number

### **AES MENDOTA (Continued)**

1000191755

**EDR ID Number** 

US EPA Risk Management Plan (RMP) database stores the risk management plans reported by companies that handle, manufacture, use, or store certain flammable or toxic substances, as required under section 112(r) of the Clean Air Act (CAA).

WMUDS/SWAT:

Edit Date: Not reported

Complexity: Category B - Any facility having a physical, chemical, or biological

waste treatment system (except for septic systems with subsurface disposal), or any Class II or III disposal site, or facilities without treatment systems that are complex, such as marinas with petroleum

products, solid wastes, and sewage pump out facilities.

Primary Waste: Process Waste (Waste produced as part of the industrial/manufacturing

process)

Primary Waste Type: Designated/Influent or Solid Wastes that pose a significant threat to

water quality because of their high concentrations (E.G., BOD, Hardness, TRF, Chloride). 'Manageable' hazardous wastes (E.G., inorganic salts and heavy metals) are included in this category.

Secondary Waste: Not reported Secondary Waste Type: Not reported Base Meridian: Not reported NPID: Not reported

Tonnage: 0

Regional Board ID:
Municipal Solid Waste:
Superorder:
Open To Public:
Waste List:
Agency Type:
Not reported
False
False
False
False
Private

Agency Name: MENDOTA BIOMASS POWER, LTD

Agency Department: Not reported Agency Address: PO BOX 99

Agency City,St,Zip: MENDOTA CA 93640

Agency Contact: GLENN SIZEMORE

Agency Telephone: 5596554921
Land Owner Name: Not reported
Land Owner Address: Not reported
Land Owner City,St,Zip: Not reported
Land Owner Contact: Not reported
Land Owner Phone: Not reported

Region: 5F

Facility Type: Industrial - Facility that treats and/or disposes of liquid or

semisolid wastes from any servicing, producing, manufacturing or processing operation of whatever nature, including mining, gravel washing, geothermal operations, air conditioning, ship building and repairing, oil production, storage and disposal operations, water

pumping.

Facility Description:

Facility Telephone:

SWAT Facility Name:

Primary SIC:

Not reported

Not reported

4931

Secondary SIC: Not reported
Comments: Not reported
Last Facility Editors: Not reported

Waste Discharge System: True

Solid Waste Assessment Test Program: False

Map ID Direction Distance Distance (ft.)Site

**EDR ID Number** 

**AES MENDOTA (Continued)** 1000191755

Database(s)

**EPA ID Number** 

Toxic Pits Cleanup Act Program: False Resource Conservation Recovery Act: False Department of Defence: False Solid Waste Assessment Test Program:

Not reported

Threat to Water Quality: Moderate Threat to Water Quality. A violation could have a major adverse impact on receiving biota, can cause aesthetic impairment to a significant human population, or render unusable a potential domestic or municipal water supply. Awsthetic impairment would include nuisance

from a waste treatment facility.

Sub Chapter 15: True **ESB** Regional Board Project Officer: Number of WMUDS at Facility:

Section Range: Not reported

RCRA Facility:

Waste Discharge Requirements: Active - Any facility with a continuous or seasonal discharge that is

under Waste Discharge Requirements.

Monthly Submittal Self-Monitoring Rept. Frequency: Waste Discharge System ID: 5D100137001 Solid Waste Information ID: Not reported

CA WDS:

Facility ID: Tulare Lake 100137001

Facility Type: Industrial - Facility that treats and/or disposes of liquid or

> semisolid wastes from any servicing, producing, manufacturing or processing operation of whatever nature, including mining, gravel washing, geothermal operations, air conditioning, ship building and repairing, oil production, storage and disposal operations, water

pumping.

Facility Status: Active - Any facility with a continuous or seasonal discharge that is

under Waste Discharge Requirements.

NPDES Number: Not reported

Subregion: 0

Facility Telephone: Not reported Facility Contact: **DOUG TOMISON** AES MENDOTA INC Agency Name:

Agency Address: PO BOX 99 Agency City, St, Zip: MENDOTA 93640 Agency Contact: **GLENN SIZEMORE** Agency Telephone: Not reported

Private Agency Type: SIC Code: 4931 SIC Code 2: Not reported

Primary Waste: Process Waste (Waste produced as part of the industrial/manufacturing

process)

Designated/Influent or Solid Wastes that pose a significant threat to Primary Waste Type:

> water quality because of their high concentrations (E.G., BOD, Hardness, TRF, Chloride). 'Manageable' hazardous wastes (E.G., inorganic salts and heavy metals) are included in this category.

Secondary Waste: Not reported Secondary Waste Type: Not reported

Design Flow: Baseline Flow:

Reclamation: No reclamation requirements associated with this facility.

POTW: The facility is not a POTW.

Treat To Water: Moderate Threat to Water Quality. A violation could have a major

> adverse impact on receiving biota, can cause aesthetic impairment to a significant human population, or render unusable a potential domestic

Map ID Direction Distance

Distance (ft.)Site Database(s) EPA ID Number

### **AES MENDOTA (Continued)**

1000191755

**EDR ID Number** 

or municipal water supply. Awsthetic impairment would include nuisance

from a waste treatment facility.

Complexity: Category B - Any facility having a physical, chemical, or biological

waste treatment system (except for septic systems with subsurface disposal), or any Class II or III disposal site, or facilities without treatment systems that are complex, such as marinas with petroleum

products, solid wastes, and sewage pump out facilities.

SLIC:

Region: STATE

Facility Status: Open - Site Assessment

 Status Date:
 04/20/2010

 Global Id:
 SLT5FS604625

Lead Agency: CENTRAL VALLEY RWQCB (REGION 5F)

Lead Agency Case Number: Not reported Latitude: 36.7548 Longitude: -120.379

Case Type: Cleanup Program Site

Case Worker: GJI

Local Agency: Not reported RB Case Number: SLT5FS060 File Location: Not reported Potential Media Affected: Not reported Potential Contaminants of Concern: Not reported

Site History: The case was opened following an unauthorized release from an

underground storage tank system at the subject site. Corrective

action is underway as directed by the CVRWQCB. Corrective action may

consist of preliminary site investigation, planning and

implementation of remedial action, verification monitoring, or a combination thereof. A summary of the site history is available by clicking on either the "Cleanup Status History", "Regulatory Activities" or the "Site Maps/Documents" tab. For a complete site history the case file at the CVRWQCB should be consulted.

Click here to access the California GeoTracker records for this facility:

CUPA FRESNO:

Region: FRESNO

Cross Street: BELMONT ALLIGNMENT

Facility ID: FA0271781 APM Number: 013-030-61S

Owner Name: COVANTA MENDOTA LP

Program Element: LARGE HAZARDOUS MATERIALS HANDLER

Region: FRESNO

Cross Street: BELMONT ALLIGNMENT

Facility ID: FA0271781 APM Number: 013-030-61S

Owner Name: COVANTA MENDOTA LP

Program Element: CONTAMINATED SITE - MISC/RWQCB LEAD

Region: FRESNO

Cross Street: BELMONT ALLIGNMENT

Facility ID: FA0271781 APM Number: 013-030-61S

Owner Name: COVANTA MENDOTA LP

Map ID Direction Distance

Distance (ft.)Site Database(s) EPA ID Number

AES MENDOTA (Continued) 1000191755

Program Element: EXTREMELY HAZARDOUS SUBSTANCE HANDLER (EPCRA)

Region: FRESNO

Cross Street: BELMONT ALLIGNMENT

Facility ID: FA0271781 APM Number: 013-030-61S

Owner Name: COVANTA MENDOTA LP

Program Element: AST STORAGE CAPACITY 1,320 TO 9,999 GAL

Region: FRESNO

Cross Street: BELMONT ALLIGNMENT

Facility ID: FA0271781 APM Number: 013-030-61S

Owner Name: COVANTA MENDOTA LP

Program Element: HAZARDOUS WASTE GENERATOR (LQG)

Region: FRESNO

Cross Street: BELMONT ALLIGNMENT

Facility ID: FA0271781 APM Number: 013-030-61S

Owner Name: COVANTA MENDOTA LP Program Element: CALARP RMP FACILITY

AST:

Owner: COVANTA MENDOTA LP

Total Gallons: 1,320 Certified Unified Program Agencies: Fresno

ENF:

Region: 5F Facility Id: 204599

Agency Name: AES MENDOTA, INC

Place Type: Facility
Place Subtype: Not reported
Facility Type: Industrial

Agency Type: Privately-Owned Business

# Of Agencies: 1

Place Latitude: Not reported Place Longitude: Not reported SIC Code 1: 4931

SIC Desc 1: Electric and Other Services Combined

SIC Code 2: Not reported Not reported SIC Desc 2: SIC Code 3: Not reported SIC Desc 3: Not reported NAICS Code 1: Not reported NAICS Desc 1: Not reported NAICS Code 2: Not reported NAICS Desc 2: Not reported NAICS Code 3: Not reported NAICS Desc 3: Not reported # Of Places:

Source Of Facility: Reg Meas
Design Flow: 7.00000000

Threat To Water Quality: 2
Complexity: B

Distance (ft.)Site Database(s) EPA ID Number

AES MENDOTA (Continued) 1000191755

Pretreatment: X - Facility is not a POTW Facility Waste Type: Designated process waste

Facility Waste Type 2: Not reported Facility Waste Type 3: Not reported Facility Waste Type 4: Not reported Program: LNDISP # Of Programs: 1

WDID: 5D100137001 Reg Measure Id: 146331 Reg Measure Type: **WDR** Region: 5F Order #: 97-135 Npdes# CA#: Not reported Major-Minor: Not reported Npdes Type: Not reported N - No Reclamation: Dredge Fill Fee: Not reported 301H: Not reported Application Fee Amt Received: Not reported Status: Active Status Date: 03/02/2010 Effective Date: 06/20/1997 06/18/2007 Expiration/Review Date: Termination Date: Not reported WDR Review - Amend: Not reported WDR Review - Revise/Renew: Not reported WDR Review - Rescind: Not reported WDR Review - No Action Required: Not reported WDR Review - Pending: Not reported WDR Review - Planned: Not reported

Status Enrollee: Notation Individual/General: Individual/General: Notation Individual/General: Notation

Fee Code: 59 - Land Disposal Site not paying tipping fee

Direction/Voice: Passive
Enforcement Id(EID): 252598
Region: 5F
Order / Resolution Number: Not report

Not reported **Enforcement Action Type:** Notice of Violation Effective Date: 04/12/2004 Adoption/Issuance Date: Not reported Achieve Date: Not reported Not reported Termination Date: ACL Issuance Date: Not reported EPL Issuance Date: Not reported Status: Historical

Title: NOV 04/12/2004 for AES Mendota Covanta Mendota LP

Description: NOV issued for numerous vilolations of the WDRs...freeboard level less

than 2 feet, primary liner leaking, and unautorized discharge to land

from sprayer.

Program: LNDISP
Latest Milestone Completion Date: Not reported

# Of Programs1: 1
Total Assessment Amount: 0
Initial Assessed Amount: 0
Liability \$ Amount: 0
Project \$ Amount: 0
Liability \$ Paid: 0

Distance (ft.)Site Database(s) EPA ID Number

AES MENDOTA (Continued) 1000191755

Project \$ Completed: 0
Total \$ Paid/Completed Amount: 0

Region: 5F Facility Id: 204599

Agency Name: AES MENDOTA, INC
Place Type: Facility
Place Subtype: Not reported
Facility Type: Industrial

Agency Type: Privately-Owned Business

# Of Agencies:

Place Latitude: Not reported
Place Longitude: Not reported
SIC Code 1: 4931

SIC Desc 1: Electric and Other Services Combined

SIC Code 2: Not reported SIC Desc 2: Not reported SIC Code 3: Not reported SIC Desc 3: Not reported NAICS Code 1: Not reported NAICS Desc 1: Not reported NAICS Code 2: Not reported NAICS Desc 2: Not reported NAICS Code 3: Not reported NAICS Desc 3: Not reported # Of Places:

Source Of Facility: Reg Meas
Design Flow: 7.00000000

Threat To Water Quality: 2
Complexity: B

Pretreatment: X - Facility is not a POTW Facility Waste Type: Designated process waste

Facility Waste Type 2: Not reported Facility Waste Type 3: Not reported Facility Waste Type 4: Not reported Program: LNDISP # Of Programs: 1

5D100137001 WDID: Reg Measure Id: 146331 Reg Measure Type: **WDR** Region: 5F Order #: 97-135 Npdes# CA#: Not reported Not reported Major-Minor: Not reported Npdes Type: N - No Reclamation: Dredge Fill Fee: Not reported 301H: Not reported Application Fee Amt Received: Not reported Status: Active 03/02/2010 Status Date: Effective Date: 06/20/1997

Status Date: 03/02/2010

Effective Date: 06/20/1997

Expiration/Review Date: 06/18/2007

Termination Date: Not reported

WDR Review - Amend: Not reported

WDR Review - Revise/Renew: Not reported

WDR Review - Rescind: Not reported

Distance (ft.)Site

irection EDR ID Number

Database(s) EPA ID Number

## **AES MENDOTA (Continued)**

1000191755

WDR Review - No Action Required:
WDR Review - Pending:
WDR Review - Planned:
Not reported
Not reported

Status Enrollee: N Individual/General: I

Fee Code: 59 - Land Disposal Site not paying tipping fee

Direction/Voice: Passive
Enforcement Id(EID): 229976
Region: 5F
Order / Resolution Number: UNKNOWN
Enforcement Action Type: Notice of Violation

Effective Date: 09/15/2000
Adoption/Issuance Date: Not reported
Achieve Date: Not reported
Termination Date: 09/15/2000
ACL Issuance Date: Not reported
EPL Issuance Date: Not reported
Status: Historical

Title: Enforcement - 5D100137001

Description: NOV ON 8/24/2000 REPORT "WORKPLAN TO ADDRESS NOV 6/26/00 BY GEOLOGICAL

TECHNICS, INC" REQUESTING ADDITIONAL DOCUMENTATION FOR CONCRETE COVE

Program: LNDISP
Latest Milestone Completion Date: Not reported

# Of Programs1: 1
Total Assessment Amount: 0
Initial Assessed Amount: 0
Liability \$ Amount: 0
Project \$ Amount: 0
Liability \$ Paid: 0
Project \$ Completed: 0
Total \$ Paid/Completed Amount: 0

Region: 5F

Facility Id: 204599
Agency Name: AES MENDOTA, INC

Place Type: Facility
Place Subtype: Not reported
Facility Type: Industrial

Agency Type: Privately-Owned Business

# Of Agencies: 1

Place Latitude: Not reported
Place Longitude: Not reported
SIC Code 1: 4931

SIC Desc 1: Electric and Other Services Combined

SIC Code 2: Not reported SIC Desc 2: Not reported SIC Code 3: Not reported SIC Desc 3: Not reported NAICS Code 1: Not reported NAICS Desc 1: Not reported NAICS Code 2: Not reported NAICS Desc 2: Not reported NAICS Code 3: Not reported NAICS Desc 3: Not reported # Of Places:

Source Of Facility: Reg Meas
Design Flow: 7.00000000

Distance (ft.)Site Database(s) EPA ID Number

**AES MENDOTA (Continued)** 

1000191755

**EDR ID Number** 

Threat To Water Quality: 2
Complexity: B

Pretreatment: X - Facility is not a POTW Facility Waste Type: Designated process waste

Facility Waste Type 2: Not reported
Facility Waste Type 3: Not reported
Facility Waste Type 4: Not reported
Program: LNDISP
# Of Programs: 1

WDID: 5D100137001 Reg Measure Id: 146331 Reg Measure Type: **WDR** Region: 5F Order #: 97-135 Npdes# CA#: Not reported Major-Minor: Not reported Npdes Type: Not reported Reclamation: N - No Dredge Fill Fee: Not reported 301H: Not reported Application Fee Amt Received: Not reported Status: Active Status Date: 03/02/2010 Effective Date: 06/20/1997 Expiration/Review Date: 06/18/2007 Not reported Termination Date: WDR Review - Amend: Not reported WDR Review - Revise/Renew: Not reported WDR Review - Rescind: Not reported WDR Review - No Action Required: Not reported WDR Review - Pending: Not reported WDR Review - Planned: Not reported

Status Enrollee: N Individual/General: I

Fee Code: 59 - Land Disposal Site not paying tipping fee

Direction/Voice: Passive
Enforcement Id(EID): 229488
Region: 5F
Order / Resolution Number: UNIKNOW

Order / Resolution Number: UNKNOWN
Enforcement Action Type: Notice of Violation
Effective Date: 06/26/2000

Adoption/Issuance Date:
Achieve Date:
9/15/2000
Termination Date:
06/26/2000
ACL Issuance Date:
PL Issuance Date:
Status:
Not reported
Not reported
Not reported

Title: Enforcement - 5D100137001

Description: Since June 1999, electrical conductance, total dissolved solids, chloride, and sulfate concentrations in a downgradient well (MW-2)

have increased (doubled) to above background levels. This violates

sections A.2, B.2 and B.6 of the WDRs.

Program: LNDISP Latest Milestone Completion Date: 09/15/2000

# Of Programs1: 1
Total Assessment Amount: 0
Initial Assessed Amount: 0

Distance (ft.)Site Database(s) EPA ID Number

**AES MENDOTA (Continued)** 

**EDR ID Number** 

1000191755

Liability \$ Amount:0Project \$ Amount:0Liability \$ Paid:0Project \$ Completed:0Total \$ Paid/Completed Amount:0

 Region:
 5F

 Facility Id:
 204599

Agency Name: AES MENDOTA, INC

Place Type: Facility
Place Subtype: Not reported
Facility Type: Industrial

Agency Type: Privately-Owned Business

# Of Agencies: 1

Place Latitude: Not reported
Place Longitude: Not reported
SIC Code 1: 4931

SIC Desc 1: Electric and Other Services Combined

SIC Code 2: Not reported Not reported SIC Desc 2: SIC Code 3: Not reported SIC Desc 3: Not reported NAICS Code 1: Not reported NAICS Desc 1: Not reported Not reported NAICS Code 2: NAICS Desc 2: Not reported NAICS Code 3: Not reported NAICS Desc 3: Not reported

# Of Places:

Source Of Facility: Reg Meas
Design Flow: 7.00000000

Threat To Water Quality: 2
Complexity: B

Pretreatment: X - Facility is not a POTW Facility Waste Type: Designated process waste

Facility Waste Type 2: Not reported
Facility Waste Type 3: Not reported
Facility Waste Type 4: Not reported
Program: LNDISP
# Of Programs: 1

5D100137001 WDID: Reg Measure Id: 146331 Reg Measure Type: **WDR** Region: 5F Order #: 97-135 Npdes# CA#: Not reported Major-Minor: Not reported Npdes Type: Not reported Reclamation: N - No Dredge Fill Fee: Not reported 301H: Not reported Application Fee Amt Received: Not reported Status: Active Status Date: 03/02/2010 Effective Date: 06/20/1997 Expiration/Review Date: 06/18/2007

Not reported

Termination Date:

Distance (ft.)Site Database(s) EPA ID Number

**AES MENDOTA (Continued)** 

1000191755

**EDR ID Number** 

WDR Review - Amend:
WDR Review - Revise/Renew:
WDR Review - Rescind:
WDR Review - No Action Required:
WDR Review - Pending:
WDR Review - Planned:
Not reported
Not reported
Not reported

Status Enrollee: N Individual/General: I

Fee Code: 59 - Land Disposal Site not paying tipping fee

Direction/Voice: Passive
Enforcement Id(EID): 228786
Region: 5F

Order / Resolution Number: UNKNOWN
Enforcement Action Type: Notice of Violation
Effective Date: 06/12/2000

Adoption/Issuance Date:
Achieve Date:
Achieve Date:
9/15/2000
Termination Date:
ACL Issuance Date:
EPL Issuance Date:
Not reported
EPL Issuance Date:
Not reported
Status:
Historical

Title: Enforcement - 5D100137001

Description: There were five violations of the WDR Order No. 97-135.

Program: LNDISP Latest Milestone Completion Date: 09/15/2000

# Of Programs1: 1
Total Assessment Amount: 0
Initial Assessed Amount: 0
Liability \$ Amount: 0
Project \$ Amount: 0
Liability \$ Paid: 0
Project \$ Completed: 0
Total \$ Paid/Completed Amount: 0

HAZNET:

Year: 2000

Gepaid: CAD982397606

Contact: MENDOTA BIOMASS POWER

Telephone: 0000000000
Mailing Name: Not reported
Mailing Address: PO BOX 99

Mailing City, St, Zip: MENDOTA, CA 936400099

Gen County: Fresno CAD980673842

TSD County: Fresno

Waste Category: Waste oil and mixed oil

Disposal Method: R01
Tons: 1.2718
Facility County: Fresno

Year: 1999

Gepaid: CAD982397606

Contact: MENDOTA BIOMASS POWER

Telephone: 0000000000
Mailing Name: Not reported
Mailing Address: PO BOX 99

Mailing City, St, Zip: MENDOTA, CA 936400099

Distance (ft.)Site Database(s) EPA ID Number

## **AES MENDOTA (Continued)**

1000191755

**EDR ID Number** 

Gen County: Fresno

TSD EPA ID: CAD980673842

TSD County: Fresno

Waste Category: Waste oil and mixed oil

Disposal Method: R01
Tons: 0.3336
Facility County: Fresno

Year: 1999

Gepaid: CAD982397606

Contact: MENDOTA BIOMASS POWER

Telephone: 0000000000
Mailing Name: Not reported
Mailing Address: PO BOX 99

Mailing City, St, Zip: MENDOTA, CA 936400099

Gen County: Fresno
TSD EPA ID: CAD093459485

TSD County: Fresno

Waste Category: Aqueous solution with total organic residues less than 10 percent

Disposal Method: T01
Tons: 0.6545
Facility County: Fresno

Year: 1999

Gepaid: CAD982397606

Contact: MENDOTA BIOMASS POWER

Telephone: 0000000000 Mailing Name: Not reported Mailing Address: PO BOX 99

Mailing City, St, Zip: MENDOTA, CA 936400099

Gen County: Fresno CAD066113465

TSD County: Fresno

Waste Category: Liquids with halogenated organic compounds >= 1,000 Mg./L

Disposal Method: H01
Tons: 0.1328
Facility County: Fresno

Year: 1999

Gepaid: CAD982397606

Contact: MENDOTA BIOMASS POWER

Telephone: 0000000000
Mailing Name: Not reported
Mailing Address: PO BOX 99

Mailing City, St, Zip: MENDOTA, CA 936400099

Gen County: Fresno

TSD EPA ID: CAD066113465

TSD County: Fresno

Waste Category: Hydrocarbon solvents (benzene, hexane, Stoddard, Etc.)

Disposal Method: H01
Tons: 0.0417
Facility County: Fresno

Click this hyperlink while viewing on your computer to access 16 additional CA\_HAZNET: record(s) in the EDR Site Report.

Distance (ft.)Site Database(s) EPA ID Number

**AES MENDOTA (Continued)** 

1000191755

**EDR ID Number** 

EMI: Ye

 Year:
 1990

 County Code:
 10

 Air Basin:
 SJV

 Facility ID:
 132

 Air District Name:
 SJU

 SIC Code:
 4911

Air District Name: SAN JOAQUIN VALLEY UNIFIED APCD

Community Health Air Pollution Info System: Not reported Consolidated Emission Reporting Rule: Not reported Total Organic Hydrocarbon Gases Tons/Yr: 1

Reactive Organic Gases Tons/Yr:

Carbon Monoxide Emissions Tons/Yr:

NOX - Oxides of Nitrogen Tons/Yr:

SOX - Oxides of Sulphur Tons/Yr:

Particulate Matter Tons/Yr:

Part. Matter 10 Micrometers & Smllr Tons/Yr:

4

 Year:
 1995

 County Code:
 10

 Air Basin:
 SJV

 Facility ID:
 825

 Air District Name:
 SJU

 SIC Code:
 4911

Air District Name: SAN JOAQUIN VALLEY UNIFIED APCD

Community Health Air Pollution Info System: Not reported Consolidated Emission Reporting Rule: Not reported

Total Organic Hydrocarbon Gases Tons/Yr:

Reactive Organic Gases Tons/Yr:

Carbon Monoxide Emissions Tons/Yr:

5

NOX - Oxides of Nitrogen Tons/Yr:

74

SOX - Oxides of Sulphur Tons/Yr:

Particulate Matter Tons/Yr:

4

Part. Matter 10 Micrometers & Smllr Tons/Yr:

4

 Year:
 1996

 County Code:
 10

 Air Basin:
 SJV

 Facility ID:
 825

 Air District Name:
 SJU

 SIC Code:
 4911

Air District Name: SAN JOAQUIN VALLEY UNIFIED APCD

Community Health Air Pollution Info System: Not reported Consolidated Emission Reporting Rule: Not reported

Total Organic Hydrocarbon Gases Tons/Yr:

Reactive Organic Gases Tons/Yr:

Carbon Monoxide Emissions Tons/Yr:

NOX - Oxides of Nitrogen Tons/Yr:

5OX - Oxides of Sulphur Tons/Yr:

Particulate Matter Tons/Yr:

Part. Matter 10 Micrometers & Smllr Tons/Yr:

23

 Year:
 1997

 County Code:
 10

 Air Basin:
 SJV

 Facility ID:
 825

 Air District Name:
 SJU

Distance (ft.)Site Database(s) EPA ID Number

AES MENDOTA (Continued) 1000191755

SIC Code: 4911

Air District Name: SAN JOAQUIN VALLEY UNIFIED APCD

Community Health Air Pollution Info System: Not reported Consolidated Emission Reporting Rule: Not reported

Total Organic Hydrocarbon Gases Tons/Yr: 0
Reactive Organic Gases Tons/Yr: 0
Carbon Monoxide Emissions Tons/Yr: 7
NOX - Oxides of Nitrogen Tons/Yr: 176
SOX - Oxides of Sulphur Tons/Yr: 7
Particulate Matter Tons/Yr: 23
Part. Matter 10 Micrometers & Smllr Tons/Yr: 23

 Year:
 1998

 County Code:
 10

 Air Basin:
 SJV

 Facility ID:
 825

 Air District Name:
 SJU

 SIC Code:
 4911

Air District Name: SAN JOAQUIN VALLEY UNIFIED APCD

Community Health Air Pollution Info System: Not reported Consolidated Emission Reporting Rule: Not reported

Total Organic Hydrocarbon Gases Tons/Yr:

Reactive Organic Gases Tons/Yr:

Carbon Monoxide Emissions Tons/Yr:

NOX - Oxides of Nitrogen Tons/Yr:

SOX - Oxides of Sulphur Tons/Yr:

Particulate Matter Tons/Yr:

Part. Matter 10 Micrometers & Smllr Tons/Yr:

10

 Year:
 1999

 County Code:
 10

 Air Basin:
 SJV

 Facility ID:
 825

 Air District Name:
 SJU

 SIC Code:
 4911

Air District Name: SAN JOAQUIN VALLEY UNIFIED APCD

Community Health Air Pollution Info System: Not reported Consolidated Emission Reporting Rule: Not reported

Total Organic Hydrocarbon Gases Tons/Yr: 0
Reactive Organic Gases Tons/Yr: 0
Carbon Monoxide Emissions Tons/Yr: 1
NOX - Oxides of Nitrogen Tons/Yr: 89
SOX - Oxides of Sulphur Tons/Yr: 7
Particulate Matter Tons/Yr: 24
Part. Matter 10 Micrometers & Smllr Tons/Yr: 10

 Year:
 2000

 County Code:
 10

 Air Basin:
 SJV

 Facility ID:
 825

 Air District Name:
 SJU

 SIC Code:
 4911

Air District Name: SAN JOAQUIN VALLEY UNIFIED APCD

Community Health Air Pollution Info System: Not reported Consolidated Emission Reporting Rule: Not reported

Total Organic Hydrocarbon Gases Tons/Yr: 0 Reactive Organic Gases Tons/Yr: 0

Map ID Direction Distance Distance (ft.)Site

rection EDR ID Number

AES MENDOTA (Continued) 1000191755

Database(s)

**EPA ID Number** 

Carbon Monoxide Emissions Tons/Yr: 1
NOX - Oxides of Nitrogen Tons/Yr: 83
SOX - Oxides of Sulphur Tons/Yr: 7
Particulate Matter Tons/Yr: 22
Part. Matter 10 Micrometers & Smllr Tons/Yr: 9

 Year:
 2001

 County Code:
 10

 Air Basin:
 SJV

 Facility ID:
 825

 Air District Name:
 SJU

 SIC Code:
 4911

Air District Name: SAN JOAQUIN VALLEY UNIFIED APCD

Community Health Air Pollution Info System: Not reported Consolidated Emission Reporting Rule: Not reported

Total Organic Hydrocarbon Gases Tons/Yr:

Reactive Organic Gases Tons/Yr:

Carbon Monoxide Emissions Tons/Yr:

NOX - Oxides of Nitrogen Tons/Yr:

SOX - Oxides of Sulphur Tons/Yr:

Particulate Matter Tons/Yr:

O

Part. Matter 10 Micrometers & Smllr Tons/Yr:

0

 Year:
 2002

 County Code:
 10

 Air Basin:
 SJV

 Facility ID:
 825

 Air District Name:
 SJU

 SIC Code:
 4911

Air District Name: SAN JOAQUIN VALLEY UNIFIED APCD

Community Health Air Pollution Info System: Not reported Consolidated Emission Reporting Rule: Not reported

Total Organic Hydrocarbon Gases Tons/Yr:

Reactive Organic Gases Tons/Yr:

Carbon Monoxide Emissions Tons/Yr:

NOX - Oxides of Nitrogen Tons/Yr:

86
SOX - Oxides of Sulphur Tons/Yr:

Particulate Matter Tons/Yr:

52
Part. Matter 10 Micrometers & Smllr Tons/Yr:

52

 Year:
 2003

 County Code:
 10

 Air Basin:
 SJV

 Facility ID:
 825

 Air District Name:
 SJU

 SIC Code:
 4911

Air District Name: SAN JOAQUIN VALLEY UNIFIED APCD

Community Health Air Pollution Info System: Not reported Consolidated Emission Reporting Rule: Not reported

Total Organic Hydrocarbon Gases Tons/Yr: 0
Reactive Organic Gases Tons/Yr: 0
Carbon Monoxide Emissions Tons/Yr: 62
NOX - Oxides of Nitrogen Tons/Yr: 83
SOX - Oxides of Sulphur Tons/Yr: 77
Part. Matter 10 Micrometers & Smllr Tons/Yr: 71

Distance (ft.)Site Database(s) EPA ID Number

**AES MENDOTA (Continued)** 

1000191755

**EDR ID Number** 

 Year:
 2004

 County Code:
 10

 Air Basin:
 SJV

 Facility ID:
 825

 Air District Name:
 SJU

 SIC Code:
 4911

Air District Name: SAN JOAQUIN VALLEY UNIFIED APCD

Community Health Air Pollution Info System: Not reported Consolidated Emission Reporting Rule: Not reported Total Organic Hydrocarbon Gases Tons/Yr: 0.276114422 Reactive Organic Gases Tons/Yr: 0.12177605 Carbon Monoxide Emissions Tons/Yr: 55.73815284 NOX - Oxides of Nitrogen Tons/Yr: 75.48011792 SOX - Oxides of Sulphur Tons/Yr: 27.9003685 Particulate Matter Tons/Yr: 68.72582068 Part. Matter 10 Micrometers & Smllr Tons/Yr: 63.89397491

 Year:
 2005

 County Code:
 10

 Air Basin:
 SJV

 Facility ID:
 825

 Air District Name:
 SJU

 SIC Code:
 4911

Air District Name: SAN JOAQUIN VALLEY UNIFIED APCD

Community Health Air Pollution Info System: Not reported Consolidated Emission Reporting Rule: Not reported

 Total Organic Hydrocarbon Gases Tons/Yr:
 .2345698687225337741

 Reactive Organic Gases Tons/Yr:
 .1042701997248530028

 Carbon Monoxide Emissions Tons/Yr:
 51.96744619305074169

 NOX - Oxides of Nitrogen Tons/Yr:
 69.85207737469226256

 SOX - Oxides of Sulphur Tons/Yr:
 26.1267281000302732

 Particulate Matter Tons/Yr:
 64.18002994927866003

 Part. Matter 10 Micrometers & Smllr Tons/Yr:
 59.71721785946688412

 Year:
 2006

 County Code:
 10

 Air Basin:
 SJV

 Facility ID:
 825

 Air District Name:
 SJU

 SIC Code:
 4911

Air District Name: SAN JOAQUIN VALLEY UNIFIED APCD

Community Health Air Pollution Info System: Not reported Consolidated Emission Reporting Rule: Not reported

 Total Organic Hydrocarbon Gases Tons/Yr:
 .2715960105555591717

 Reactive Organic Gases Tons/Yr:
 .1220018361385613667

 Carbon Monoxide Emissions Tons/Yr:
 60.1928263620197769

 NOX - Oxides of Nitrogen Tons/Yr:
 80.86750666298329347

 SOX - Oxides of Sulphur Tons/Yr:
 30.26499244974881405

 Particulate Matter Tons/Yr:
 75.29595526847092773

 Part. Matter 10 Micrometers & Smllr Tons/Yr:
 69.74724560940672398

 Year:
 2007

 County Code:
 10

 Air Basin:
 SJV

 Facility ID:
 825

 Air District Name:
 SJU

 SIC Code:
 4911

Map ID
Direction
EDR ID Number
Distance

Distance (ft.)Site Database(s) EPA ID Number

## AES MENDOTA (Continued)

1000191755

Air District Name: SAN JOAQUIN VALLEY UNIFIED APCD

Community Health Air Pollution Info System:

Consolidated Emission Reporting Rule: Not reported

 Total Organic Hydrocarbon Gases Tons/Yr:
 .2367910684810350593

 Reactive Organic Gases Tons/Yr:
 .1045024150999560645

 Carbon Monoxide Emissions Tons/Yr:
 58.36940225311964723

 NOX - Oxides of Nitrogen Tons/Yr:
 77.90412926190018612

 SOX - Oxides of Sulphur Tons/Yr:
 29.47646494990810751

 Particulate Matter Tons/Yr:
 75.30802889770689987

 Part. Matter 10 Micrometers & Smllr Tons/Yr:
 69.13831059024175644

 Year:
 2007

 County Code:
 10

 Air Basin:
 SJV

 Facility ID:
 825

 Air District Name:
 SJU

 SIC Code:
 4911

Air District Name: SAN JOAQUIN VALLEY UNIFIED APCD

Community Health Air Pollution Info System: Y

Consolidated Emission Reporting Rule: Not reported

 Total Organic Hydrocarbon Gases Tons/Yr:
 .2555474599032630680

 Reactive Organic Gases Tons/Yr:
 .1169080102593750096

 Carbon Monoxide Emissions Tons/Yr:
 60.94248887153267912

 NOX - Oxides of Nitrogen Tons/Yr:
 81.35514172959387212

 SOX - Oxides of Sulphur Tons/Yr:
 30.77307991488784551

 Particulate Matter Tons/Yr:
 75.21064274262712088

 Part. Matter 10 Micrometers & Smllr Tons/Yr:
 70.10691789553342343

## 5 MENDOTA JUNIOR HIGH SCHOOL SITE 1200 BELMONT AVENUE MENDOTA, CA 93640

SCH S107736720 ENVIROSTOR N/A

SCH:

Facility ID: 70000137

Site Type: School Investigation

Site Type Detail: School

Site Mgmt. Req.: NONE SPECIFIED

Acres: 23
National Priorities List: NO
Cleanup Oversight Agencies: SMBRP
Lead Agency: SMBRP

Lead Agency Description: DTSC - Site Mitigation And Brownfield Reuse Program

Project Manager: Not reported Supervisor: Javier Hinojosa

Division Branch: Northern California Schools & Santa Susana

 Site Code:
 104514

 Assembly:
 31

 Senate:
 16

Special Program Status: EPA - Target Site Investigation

Status: No Further Action
Status Date: 05/22/2006
Restricted Use: NO
Funding: EPA Grant
Latitude: 36.7475
Longitude: -120.3812
APN: 019-06-103

Past Use: AGRICULTURAL - ROW CROPS

Distance (ft.)Site Database(s) EPA ID Number

## MENDOTA JUNIOR HIGH SCHOOL SITE (Continued)

S107736720

**EDR ID Number** 

Potential COC: 30181, 30440
Confirmed COC: NONE SPECIFIED
Potential Description: IA, SOIL, SV
Alias Name: 019-06-103
Alias Type: APN
Alias Name: 104514

Alias Type: Project Code (Site Code)

Alias Name: 70000122

Alias Type: Envirostor ID Number

Alias Name: 70000137

Alias Type: Envirostor ID Number

Completed Info:

Completed Area Name: PROJECT WIDE Completed Sub Area Name: Not reported

Completed Document Type: Preliminary Endangerment Assessment Workplan

Completed Date: 2006-02-24 00:00:00 Comments: Not reported

Completed Area Name: PROJECT WIDE Completed Sub Area Name: Not reported

Completed Sub Area Name: Not reported
Completed Document Type: Preliminary Endangerment Assessment Report

Completed Date: 2006-05-22 00:00:00
Comments: Approval of final PEA report.

Completed Area Name: PROJECT WIDE Completed Sub Area Name: Not reported

Completed Document Type: Cost Recovery Closeout Memo

Completed Date: 2006-12-07 00:00:00

Comments: Not reported

Future Area Name: Not reported Future Sub Area Name: Not reported Future Document Type: Not reported Not reported Future Due Date: Not reported Schedule Area Name: Schedule Sub Area Name: Not reported Schedule Document Type: Not reported Schedule Due Date: Not reported Schedule Revised Date: Not reported

**ENVIROSTOR:** 

Site Type: School Investigation

Site Type Detailed: School
Acres: 23
NPL: NO
Regulatory Agencies: SMBRP
Lead Agency: SMBRP
Program Manager: Not reported
Supervisor: Javier Hinojosa

Division Branch: Northern California Schools & Santa Susana

 Facility ID:
 70000137

 Site Code:
 104514

 Assembly:
 31

 Senate:
 16

Special Program: EPA - Target Site Investigation

Status: No Further Action

Map ID Direction Distance

Distance (ft.)Site Database(s) EPA ID Number

## MENDOTA JUNIOR HIGH SCHOOL SITE (Continued)

S107736720

**EDR ID Number** 

Status Date: 05/22/2006

Restricted Use: NO

Site Mgmt. Req.: NONE SPECIFIED Funding: EPA Grant Latitude: 36.7475 Longitude: -120.3812 APN: 019-06-103

Past Use: AGRICULTURAL - ROW CROPS

Potential COC: 30181, 30440
Confirmed COC: NONE SPECIFIED
Potential Description: IA, SOIL, SV
Alias Name: 019-06-103
Alias Type: APN
Alias Name: 104514

Alias Type: Project Code (Site Code)

Alias Name: 70000122

Alias Type: Envirostor ID Number

Alias Name: 70000137

Alias Type: Envirostor ID Number

Completed Info:

Completed Area Name: PROJECT WIDE Completed Sub Area Name: Not reported

Completed Document Type: Preliminary Endangerment Assessment Workplan

Completed Date: 2006-02-24 00:00:00

Comments: Not reported

Completed Area Name: PROJECT WIDE Completed Sub Area Name: Not reported

Completed Document Type: Preliminary Endangerment Assessment Report

Completed Date: 2006-05-22 00:00:00
Comments: Approval of final PEA report.

Completed Area Name: PROJECT WIDE Completed Sub Area Name: Not reported

Completed Document Type: Cost Recovery Closeout Memo

Completed Date: 2006-12-07 00:00:00

Comments: Not reported

Future Area Name: Not reported Not reported Future Sub Area Name: Not reported Future Document Type: Future Due Date: Not reported Schedule Area Name: Not reported Schedule Sub Area Name: Not reported Not reported Schedule Document Type: Schedule Due Date: Not reported Schedule Revised Date: Not reported Count: 40 records ORPHAN SUMMARY

City	EDR ID	Site Name	Site Address	Zip	Database(s)
FIREBAUGH	S106953228	CIRCLE G FARMS	I 5 & CALIFORNIA	93622	CUPA Listings
FIREBAUGH	S111212236	EXCAVATION OF SAN JOAQUIN	8TH ST	93622	ENF
FIREBAUGH	U001588158	RAMON ECHEVESTE	1888 8TH ST	93622	HIST UST
FIREBAUGH	S104868555	ECHEVESTE PROPERTY	1888 8TH	93622	CUPA Listings
FIREBAUGH	S106091369	PARAMOUNT FARMING COMPANY	AVE 71 & 2ND	93622	CUPA Listings, HAZNET
FIREBAUGH	S110816237	COLUMBIA CANAL COMPANY	AVE 71 & 2ND	93622	CUPA Listings
FIREBAUGH	S105023760	NEW COLUMBIA RANCH	AVE 71 & 2ND	93622	HIST CORTESE, LUST
FIREBAUGH	S106952945	TRI FARMS/JESS TELLERS	W BELMONT & WASHOE NW CORN	93622	CUPA Listings
FIREBAUGH	S106924720	CLIFF'S EXXON	1307 N HIGHWAY 33	93622	SWEEPS UST
FIREBAUGH	S103650124	SAN LUIS WATER DISTRICT	29315 POLELINE RD	93622	HAZNET
FIREBAUGH	S106926555	GARY & JESS ALLEN GRAIN HARVES	9502 ROAD 5 1-2	93622	SWEEPS UST
FIREBAUGH	S106931161	RAY BALDRIDGE	6353 ROAD 8 1-2	93622	SWEEPS UST
FIREBAUGH	S109457151	SAN JOAQUIN VILLAS	N ST CLYDE FANNON AVE NW	93622	NPDES
KERMAN	S107140968	SAN JOAQUIN VALLEY RAILROAD	APN 023	93630	HAZNET
KERMAN	S109693648	S GOLDENROD AVE ST PROJECT	S GOLDENROD AVENUE OF KEARNEY BLVD N	93630	NPDES
KERMAN	S106927210	HELM BEAN AND SEED	1100 S HWY 145	93630	SWEEPS UST
KERMAN	1003878610	TEXACO INC RAISIN CITY FLD KERMAN	8 MI SO OF	93630	CERC-NFRAP
KERMAN	S106353080	AT&T MOBILITY-SAN JOAQUIN 27316	3449 S STATE	93630	CUPA Listings
MENDOTA	S106922365	ABANDONED READY MIX PLANT	HWY 180	93640	SWEEPS UST
MENDOTA	S106175826	MENDOTA UNIFIED SCHOOL DIST	6TH & WHITESBRIDGE	93640	CUPA Listings
MENDOTA	S106929325	MENDOTA UNION SCHOOL DISTRICT	6TH / WHITBRIDGE RD	93640	SWEEPS UST
MENDOTA	S104870381	SOUTHERN PACIFIC TRANS CO	9TH & RR TRACK	93640	CUPA Listings
MENDOTA	8714861	1/2 S ADAMS AVE & SAN DIEGO AVE	1/2 S ADAMS AVE & SAN DIEGO AVE		ERNS
MENDOTA	S104867298	MENDOTA SOLID WASTE DISPOSAL	BASS	93640	CUPA Listings
MENDOTA	S107257300	MENDOTA TRANSFER STATION	BASS	93640	CUPA Listings
MENDOTA	S106924969	COUNTY OF FRESNO	BASS PARK MENDOTA	93640	SWEEPS UST
MENDOTA	U001589630	SILVER CREEK PACKING CO. SHOP	2158 BASS AVE.	93640	HIST CORTESE, LUST, HIST UST
MENDOTA	S106176374	SILVER CREEK PACKING	2158 BASS AVE	93640	LUST, CUPA Listings
MENDOTA	S100925074	SUMNER PECK RANCH	P.O. BOX 507	93640	Toxic Pits
MENDOTA	S111212868	MENDOTA COIT COTTON RECLAMATION PROJECT	37480 JENSEN	93640	ENF
MENDOTA	S104869947	MCI WORLDCOM-MENDOTA SITE 682	W KAMM & SAN DIEGO N OF	93640	CUPA Listings
MENDOTA	S108277090	VERIZON WIRELESS - WEST KAMM	W KAMM & 15	93640	CUPA Listings
MENDOTA	S109431296	SAN LUIS & DELTA MENDOTA WATER AUTHORITY	LAT 3676460N LONG 12036868W	93640	HAZNET
MENDOTA	S108536878	JJ AUTO REPAIR	485 W NAPLES	93640	CUPA Listings
MENDOTA	1003877975	MENDOTA SITE	1 MI NE HWY 33	93640	CERC-NFRAP
MENDOTA	1010313866	MENDOTA DISPOSAL SITE	OFF BASS AVE	93640	RCRA-LQG
MENDOTA	S104870859	SAN MATEO RANCH	643 N SAN MATEO	93640	CUPA Listings
MENDOTA	S109148563	WESTERN SUN PRODUCTS	1455 N SAN MATEO RD	93640	CUPA Listings
MENDOTA	S109457946	SEWER INTERCEPTOR PROJECT	STHY 33 BASS AVE	93640	NPDES
MENDOTA	S101480055	SPRECKELS SUGAR COMPANY, INC.	WHITEBRIDGE RD & SAN MATEO	93640	ENVIROSTOR

To maintain currency of the following federal and state databases, EDR contacts the appropriate governmental agency on a monthly or quarterly basis, as required.

**Number of Days to Update:** Provides confirmation that EDR is reporting records that have been updated within 90 days from the date the government agency made the information available to the public.

## **FEDERAL RECORDS**

NPL: National Priority List

National Priorities List (Superfund). The NPL is a subset of CERCLIS and identifies over 1,200 sites for priority cleanup under the Superfund Program. NPL sites may encompass relatively large areas. As such, EDR provides polygon coverage for over 1,000 NPL site boundaries produced by EPA's Environmental Photographic Interpretation Center (EPIC) and regional EPA offices.

Date of Government Version: 06/30/2011 Source: EPA
Date Data Arrived at EDR: 07/12/2011 Telephone: N/A
Date Made Active in Reports: 09/29/2011 Last EDR Contact: 10/12/2011

Number of Days to Update: 79 Next Scheduled EDR Contact: 01/23/2012
Data Release Frequency: Quarterly

**NPL Site Boundaries** 

Sources:

EPA's Environmental Photographic Interpretation Center (EPIC)

Telephone: 202-564-7333

EPA Region 1 EPA Region 6

Telephone 617-918-1143 Telephone: 214-655-6659

EPA Region 3 EPA Region 7

Telephone 215-814-5418 Telephone: 913-551-7247

EPA Region 4 EPA Region 8

Telephone 404-562-8033 Telephone: 303-312-6774

EPA Region 5 EPA Region 9

Telephone 312-886-6686 Telephone: 415-947-4246

EPA Region 10

Telephone 206-553-8665

Proposed NPL: Proposed National Priority List Sites

A site that has been proposed for listing on the National Priorities List through the issuance of a proposed rule in the Federal Register. EPA then accepts public comments on the site, responds to the comments, and places on the NPL those sites that continue to meet the requirements for listing.

Date of Government Version: 06/30/2011 Source: EPA
Date Data Arrived at EDR: 07/12/2011 Telephone: N/A

Number of Days to Update: 79 Next Scheduled EDR Contact: 01/23/2012
Data Release Frequency: Quarterly

**DELISTED NPL: National Priority List Deletions** 

The National Oil and Hazardous Substances Pollution Contingency Plan (NCP) establishes the criteria that the EPA uses to delete sites from the NPL. In accordance with 40 CFR 300.425.(e), sites may be deleted from the NPL where no further response is appropriate.

Date of Government Version: 06/30/2011 Source: EPA
Date Data Arrived at EDR: 07/12/2011 Telephone: N/A

Number of Days to Update: 79 Next Scheduled EDR Contact: 01/23/2012
Data Release Frequency: Quarterly

#### NPL LIENS: Federal Superfund Liens

Federal Superfund Liens. Under the authority granted the USEPA by CERCLA of 1980, the USEPA has the authority to file liens against real property in order to recover remedial action expenditures or when the property owner received notification of potential liability. USEPA compiles a listing of filed notices of Superfund Liens.

Date of Government Version: 10/15/1991 Date Data Arrived at EDR: 02/02/1994 Date Made Active in Reports: 03/30/1994

Number of Days to Update: 56

Source: EPA

Telephone: 202-564-4267 Last EDR Contact: 08/15/2011

Next Scheduled EDR Contact: 11/28/2011 Data Release Frequency: No Update Planned

#### CERCLIS: Comprehensive Environmental Response, Compensation, and Liability Information System

CERCLIS contains data on potentially hazardous waste sites that have been reported to the USEPA by states, municipalities, private companies and private persons, pursuant to Section 103 of the Comprehensive Environmental Response, Compensation, and Liability Act (CERCLA). CERCLIS contains sites which are either proposed to or on the National Priorities List (NPL) and sites which are in the screening and assessment phase for possible inclusion on the NPL.

Date of Government Version: 02/25/2011 Date Data Arrived at EDR: 03/01/2011 Date Made Active in Reports: 05/02/2011

Number of Days to Update: 62

Source: EPA

Telephone: 703-412-9810 Last EDR Contact: 09/01/2011

Next Scheduled EDR Contact: 12/12/2011 Data Release Frequency: Quarterly

#### CERCLIS-NFRAP: CERCLIS No Further Remedial Action Planned

Archived sites are sites that have been removed and archived from the inventory of CERCLIS sites. Archived status indicates that, to the best of EPA's knowledge, assessment at a site has been completed and that EPA has determined no further steps will be taken to list this site on the National Priorities List (NPL), unless information indicates this decision was not appropriate or other considerations require a recommendation for listing at a later time. This decision does not necessarily mean that there is no hazard associated with a given site; it only means that, based upon available information, the location is not judged to be a potential NPL site.

Date of Government Version: 02/25/2011 Date Data Arrived at EDR: 03/01/2011 Date Made Active in Reports: 05/02/2011

Number of Days to Update: 62

Source: EPA

Telephone: 703-412-9810 Last EDR Contact: 09/01/2011

Next Scheduled EDR Contact: 12/12/2011 Data Release Frequency: Quarterly

### LIENS 2: CERCLA Lien Information

A Federal CERCLA ('Superfund') lien can exist by operation of law at any site or property at which EPA has spent Superfund monies. These monies are spent to investigate and address releases and threatened releases of contamination. CERCLIS provides information as to the identity of these sites and properties.

Date of Government Version: 09/09/2011 Date Data Arrived at EDR: 09/16/2011 Date Made Active in Reports: 09/29/2011

Number of Days to Update: 13

Source: Environmental Protection Agency

Telephone: 202-564-6023 Last EDR Contact: 08/12/2011

Next Scheduled EDR Contact: 11/14/2011 Data Release Frequency: Varies

### CORRACTS: Corrective Action Report

CORRACTS identifies hazardous waste handlers with RCRA corrective action activity.

Date of Government Version: 03/09/2011 Date Data Arrived at EDR: 03/15/2011 Date Made Active in Reports: 06/14/2011

Number of Days to Update: 91

Source: EPA

Telephone: 800-424-9346 Last EDR Contact: 08/15/2011

Next Scheduled EDR Contact: 11/28/2011 Data Release Frequency: Quarterly

#### RCRA-TSDF: RCRA - Treatment, Storage and Disposal

RCRAInfo is EPA's comprehensive information system, providing access to data supporting the Resource Conservation and Recovery Act (RCRA) of 1976 and the Hazardous and Solid Waste Amendments (HSWA) of 1984. The database includes selective information on sites which generate, transport, store, treat and/or dispose of hazardous waste as defined by the Resource Conservation and Recovery Act (RCRA). Transporters are individuals or entities that move hazardous waste from the generator offsite to a facility that can recycle, treat, store, or dispose of the waste. TSDFs treat, store, or dispose of the waste.

Date of Government Version: 06/15/2011 Date Data Arrived at EDR: 07/07/2011 Date Made Active in Reports: 08/08/2011

Number of Days to Update: 32

Source: Environmental Protection Agency

Telephone: (415) 495-8895 Last EDR Contact: 10/05/2011

Next Scheduled EDR Contact: 01/16/2012 Data Release Frequency: Quarterly

### RCRA-LQG: RCRA - Large Quantity Generators

RCRAInfo is EPA's comprehensive information system, providing access to data supporting the Resource Conservation and Recovery Act (RCRA) of 1976 and the Hazardous and Solid Waste Amendments (HSWA) of 1984. The database includes selective information on sites which generate, transport, store, treat and/or dispose of hazardous waste as defined by the Resource Conservation and Recovery Act (RCRA). Large quantity generators (LQGs) generate over 1,000 kilograms (kg) of hazardous waste, or over 1 kg of acutely hazardous waste per month.

Date of Government Version: 06/15/2011 Date Data Arrived at EDR: 07/07/2011 Date Made Active in Reports: 08/08/2011

Number of Days to Update: 32

Source: Environmental Protection Agency

Telephone: (415) 495-8895 Last EDR Contact: 10/05/2011

Next Scheduled EDR Contact: 01/16/2012 Data Release Frequency: Quarterly

### RCRA-SQG: RCRA - Small Quantity Generators

RCRAInfo is EPA's comprehensive information system, providing access to data supporting the Resource Conservation and Recovery Act (RCRA) of 1976 and the Hazardous and Solid Waste Amendments (HSWA) of 1984. The database includes selective information on sites which generate, transport, store, treat and/or dispose of hazardous waste as defined by the Resource Conservation and Recovery Act (RCRA). Small quantity generators (SQGs) generate between 100 kg and 1,000 kg of hazardous waste per month.

Date of Government Version: 06/15/2011 Date Data Arrived at EDR: 07/07/2011 Date Made Active in Reports: 08/08/2011

Number of Days to Update: 32

Source: Environmental Protection Agency

Telephone: (415) 495-8895 Last EDR Contact: 10/05/2011

Next Scheduled EDR Contact: 01/16/2012 Data Release Frequency: Quarterly

### RCRA-CESQG: RCRA - Conditionally Exempt Small Quantity Generators

RCRAInfo is EPA's comprehensive information system, providing access to data supporting the Resource Conservation and Recovery Act (RCRA) of 1976 and the Hazardous and Solid Waste Amendments (HSWA) of 1984. The database includes selective information on sites which generate, transport, store, treat and/or dispose of hazardous waste as defined by the Resource Conservation and Recovery Act (RCRA). Conditionally exempt small quantity generators (CESQGs) generate less than 100 kg of hazardous waste, or less than 1 kg of acutely hazardous waste per month.

Date of Government Version: 06/15/2011 Date Data Arrived at EDR: 07/07/2011 Date Made Active in Reports: 08/08/2011

Number of Days to Update: 32

Source: Environmental Protection Agency

Telephone: (415) 495-8895 Last EDR Contact: 10/05/2011

Next Scheduled EDR Contact: 01/16/2012 Data Release Frequency: Varies

### RCRA-NonGen: RCRA - Non Generators

RCRAInfo is EPA's comprehensive information system, providing access to data supporting the Resource Conservation and Recovery Act (RCRA) of 1976 and the Hazardous and Solid Waste Amendments (HSWA) of 1984. The database includes selective information on sites which generate, transport, store, treat and/or dispose of hazardous waste as defined by the Resource Conservation and Recovery Act (RCRA). Non-Generators do not presently generate hazardous waste.

Date of Government Version: 06/15/2011 Date Data Arrived at EDR: 07/07/2011 Date Made Active in Reports: 08/08/2011

Number of Days to Update: 32

Source: Environmental Protection Agency Telephone: (415) 495-8895

Last EDR Contact: 10/05/2011 Next Scheduled EDR Contact: 01/16/2012

Data Release Frequency: Varies

### US ENG CONTROLS: Engineering Controls Sites List

A listing of sites with engineering controls in place. Engineering controls include various forms of caps, building foundations, liners, and treatment methods to create pathway elimination for regulated substances to enter environmental media or effect human health.

Date of Government Version: 03/16/2011 Date Data Arrived at EDR: 03/25/2011 Date Made Active in Reports: 06/14/2011

Number of Days to Update: 81

Source: Environmental Protection Agency

Telephone: 703-603-0695 Last EDR Contact: 09/12/2011

Next Scheduled EDR Contact: 12/26/2011 Data Release Frequency: Varies

#### US INST CONTROL: Sites with Institutional Controls

A listing of sites with institutional controls in place. Institutional controls include administrative measures, such as groundwater use restrictions, construction restrictions, property use restrictions, and post remediation care requirements intended to prevent exposure to contaminants remaining on site. Deed restrictions are generally required as part of the institutional controls.

Date of Government Version: 03/16/2011 Date Data Arrived at EDR: 03/25/2011 Date Made Active in Reports: 06/14/2011

Number of Days to Update: 81

Source: Environmental Protection Agency

Telephone: 703-603-0695 Last EDR Contact: 09/12/2011

Next Scheduled EDR Contact: 12/26/2011 Data Release Frequency: Varies

## ERNS: Emergency Response Notification System

Emergency Response Notification System. ERNS records and stores information on reported releases of oil and hazardous substances.

Date of Government Version: 07/05/2011 Date Data Arrived at EDR: 07/05/2011 Date Made Active in Reports: 09/29/2011

Number of Days to Update: 86

Source: National Response Center, United States Coast Guard

Telephone: 202-267-2180 Last EDR Contact: 10/04/2011

Next Scheduled EDR Contact: 01/16/2012 Data Release Frequency: Annually

#### HMIRS: Hazardous Materials Information Reporting System

Hazardous Materials Incident Report System. HMIRS contains hazardous material spill incidents reported to DOT.

Date of Government Version: 07/05/2011 Date Data Arrived at EDR: 07/05/2011 Date Made Active in Reports: 09/30/2011

Number of Days to Update: 87

Source: U.S. Department of Transportation

Telephone: 202-366-4555 Last EDR Contact: 10/04/2011

Next Scheduled EDR Contact: 01/16/2012 Data Release Frequency: Annually

## DOT OPS: Incident and Accident Data

Department of Transporation, Office of Pipeline Safety Incident and Accident data.

Date of Government Version: 01/12/2011 Date Data Arrived at EDR: 02/11/2011 Date Made Active in Reports: 05/02/2011

Number of Days to Update: 80

Source: Department of Transporation, Office of Pipeline Safety

Telephone: 202-366-4595 Last EDR Contact: 08/09/2011

Next Scheduled EDR Contact: 11/21/2011 Data Release Frequency: Varies

#### US CDL: Clandestine Drug Labs

A listing of clandestine drug lab locations. The U.S. Department of Justice ("the Department") provides this web site as a public service. It contains addresses of some locations where law enforcement agencies reported they found chemicals or other items that indicated the presence of either clandestine drug laboratories or dumpsites. In most cases, the source of the entries is not the Department, and the Department has not verified the entry and does not guarantee its accuracy. Members of the public must verify the accuracy of all entries by, for example, contacting local law enforcement and local health departments.

Date of Government Version: 06/08/2011 Date Data Arrived at EDR: 09/16/2011 Date Made Active in Reports: 09/29/2011

Number of Days to Update: 13

Source: Drug Enforcement Administration

Telephone: 202-307-1000 Last EDR Contact: 09/07/2011

Next Scheduled EDR Contact: 12/19/2011 Data Release Frequency: Quarterly

### US BROWNFIELDS: A Listing of Brownfields Sites

Included in the listing are brownfields properties addresses by Cooperative Agreement Recipients and brownfields properties addressed by Targeted Brownfields Assessments. Targeted Brownfields Assessments-EPA's Targeted Brownfields Assessments (TBA) program is designed to help states, tribes, and municipalities--especially those without EPA Brownfields Assessment Demonstration Pilots--minimize the uncertainties of contamination often associated with brownfields. Under the TBA program, EPA provides funding and/or technical assistance for environmental assessments at brownfields sites throughout the country. Targeted Brownfields Assessments supplement and work with other efforts under EPA's Brownfields Initiative to promote cleanup and redevelopment of brownfields. Cooperative Agreement Recipients-States, political subdivisions, territories, and Indian tribes become Brownfields Cleanup Revolving Loan Fund (BCRLF) cooperative agreement recipients when they enter into BCRLF cooperative agreements with the U.S. EPA selects BCRLF cooperative agreement recipients based on a proposal and application process. BCRLF cooperative agreement recipients must use EPA funds provided through BCRLF cooperative agreement for specified brownfields-related cleanup activities.

Date of Government Version: 06/27/2011 Date Data Arrived at EDR: 06/27/2011 Date Made Active in Reports: 09/13/2011

Number of Days to Update: 78

Source: Environmental Protection Agency

Telephone: 202-566-2777 Last EDR Contact: 09/28/2011

Next Scheduled EDR Contact: 01/09/2012 Data Release Frequency: Semi-Annually

## DOD: Department of Defense Sites

This data set consists of federally owned or administered lands, administered by the Department of Defense, that have any area equal to or greater than 640 acres of the United States, Puerto Rico, and the U.S. Virgin Islands.

Date of Government Version: 12/31/2005 Date Data Arrived at EDR: 11/10/2006 Date Made Active in Reports: 01/11/2007

Number of Days to Update: 62

Source: USGS Telephone: 888-275-8747 Last EDR Contact: 10/20/2011

Next Scheduled EDR Contact: 01/30/2012 Data Release Frequency: Semi-Annually

### FUDS: Formerly Used Defense Sites

The listing includes locations of Formerly Used Defense Sites properties where the US Army Corps of Engineers is actively working or will take necessary cleanup actions.

Date of Government Version: 12/31/2009 Date Data Arrived at EDR: 08/12/2010 Date Made Active in Reports: 12/02/2010

Number of Days to Update: 112

Source: U.S. Army Corps of Engineers Telephone: 202-528-4285

Last EDR Contact: 09/12/2011

Next Scheduled EDR Contact: 12/26/2011 Data Release Frequency: Varies

#### LUCIS: Land Use Control Information System

LUCIS contains records of land use control information pertaining to the former Navy Base Realignment and Closure properties.

Date of Government Version: 12/09/2005 Date Data Arrived at EDR: 12/11/2006 Date Made Active in Reports: 01/11/2007

Number of Days to Update: 31

Source: Department of the Navy Telephone: 843-820-7326 Last EDR Contact: 07/11/2011

Next Scheduled EDR Contact: 09/05/2011 Data Release Frequency: Varies

## CONSENT: Superfund (CERCLA) Consent Decrees

Major legal settlements that establish responsibility and standards for cleanup at NPL (Superfund) sites. Released periodically by United States District Courts after settlement by parties to litigation matters.

Date of Government Version: 06/01/2011 Date Data Arrived at EDR: 08/19/2011 Date Made Active in Reports: 09/29/2011

Number of Days to Update: 41

Source: Department of Justice, Consent Decree Library

Telephone: Varies

Last EDR Contact: 10/03/2011

Next Scheduled EDR Contact: 01/16/2012 Data Release Frequency: Varies

ROD: Records Of Decision

Record of Decision. ROD documents mandate a permanent remedy at an NPL (Superfund) site containing technical

and health information to aid in the cleanup.

Date of Government Version: 07/31/2011 Date Data Arrived at EDR: 09/14/2011 Date Made Active in Reports: 09/29/2011

Number of Days to Update: 15

Source: EPA

Telephone: 703-416-0223 Last EDR Contact: 09/14/2011

Next Scheduled EDR Contact: 12/26/2011 Data Release Frequency: Annually

UMTRA: Uranium Mill Tailings Sites

Uranium ore was mined by private companies for federal government use in national defense programs. When the mills shut down, large piles of the sand-like material (mill tailings) remain after uranium has been extracted from the ore. Levels of human exposure to radioactive materials from the piles are low; however, in some cases tailings were used as construction materials before the potential health hazards of the tailings were recognized.

Date of Government Version: 09/14/2010 Date Data Arrived at EDR: 10/21/2010 Date Made Active in Reports: 01/28/2011

Number of Days to Update: 99

Source: Department of Energy Telephone: 505-845-0011 Last EDR Contact: 08/31/2011

Next Scheduled EDR Contact: 12/12/2011 Data Release Frequency: Varies

DEBRIS REGION 9: Torres Martinez Reservation Illegal Dump Site Locations

A listing of illegal dump sites location on the Torres Martinez Indian Reservation located in eastern Riverside County and northern Imperial County, California.

Date of Government Version: 01/12/2009 Date Data Arrived at EDR: 05/07/2009 Date Made Active in Reports: 09/21/2009

Number of Days to Update: 137

Source: EPA, Region 9 Telephone: 415-947-4219 Last EDR Contact: 09/26/2011

Next Scheduled EDR Contact: 01/09/2012 Data Release Frequency: No Update Planned

ODI: Open Dump Inventory

An open dump is defined as a disposal facility that does not comply with one or more of the Part 257 or Part 258 Subtitle D Criteria.

Date of Government Version: 06/30/1985 Date Data Arrived at EDR: 08/09/2004 Date Made Active in Reports: 09/17/2004

Number of Days to Update: 39

Source: Environmental Protection Agency

Telephone: 800-424-9346 Last EDR Contact: 06/09/2004 Next Scheduled EDR Contact: N/A

Data Release Frequency: No Update Planned

MINES: Mines Master Index File

Contains all mine identification numbers issued for mines active or opened since 1971. The data also includes violation information.

Date of Government Version: 08/18/2011 Date Data Arrived at EDR: 09/08/2011 Date Made Active in Reports: 09/29/2011

Number of Days to Update: 21

Source: Department of Labor, Mine Safety and Health Administration

Telephone: 303-231-5959 Last EDR Contact: 09/08/2011

Next Scheduled EDR Contact: 12/19/2011 Data Release Frequency: Semi-Annually

TRIS: Toxic Chemical Release Inventory System

Toxic Release Inventory System. TRIS identifies facilities which release toxic chemicals to the air, water and land in reportable quantities under SARA Title III Section 313.

Date of Government Version: 12/31/2009 Date Data Arrived at EDR: 12/17/2010 Date Made Active in Reports: 03/21/2011

Number of Days to Update: 94

Source: EPA

Telephone: 202-566-0250 Last EDR Contact: 09/01/2011

Next Scheduled EDR Contact: 12/12/2011 Data Release Frequency: Annually

TSCA: Toxic Substances Control Act

Toxic Substances Control Act. TSCA identifies manufacturers and importers of chemical substances included on the TSCA Chemical Substance Inventory list. It includes data on the production volume of these substances by plant

Date of Government Version: 12/31/2006 Date Data Arrived at EDR: 09/29/2010 Date Made Active in Reports: 12/02/2010

Number of Days to Update: 64

Source: EPA

Telephone: 202-260-5521 Last EDR Contact: 09/27/2011

Next Scheduled EDR Contact: 01/09/2012 Data Release Frequency: Every 4 Years

FTTS: FIFRA/ TSCA Tracking System - FIFRA (Federal Insecticide, Fungicide, & Rodenticide Act)/TSCA (Toxic Substances Control Act) FTTS tracks administrative cases and pesticide enforcement actions and compliance activities related to FIFRA,

TSCA and EPCRA (Emergency Planning and Community Right-to-Know Act). To maintain currency, EDR contacts the

Agency on a quarterly basis.

Date of Government Version: 04/09/2009 Date Data Arrived at EDR: 04/16/2009 Date Made Active in Reports: 05/11/2009

Number of Days to Update: 25

Source: EPA/Office of Prevention, Pesticides and Toxic Substances

Telephone: 202-566-1667 Last EDR Contact: 08/31/2011

Next Scheduled EDR Contact: 12/12/2011 Data Release Frequency: Quarterly

FTTS INSP: FIFRA/ TSCA Tracking System - FIFRA (Federal Insecticide, Fungicide, & Rodenticide Act)/TSCA (Toxic Substances Control Act) A listing of FIFRA/TSCA Tracking System (FTTS) inspections and enforcements.

Date of Government Version: 04/09/2009 Date Data Arrived at EDR: 04/16/2009 Date Made Active in Reports: 05/11/2009

Number of Days to Update: 25

Source: EPA

Telephone: 202-566-1667 Last EDR Contact: 08/31/2011

Next Scheduled EDR Contact: 12/12/2011 Data Release Frequency: Quarterly

HIST FTTS: FIFRA/TSCA Tracking System Administrative Case Listing

A complete administrative case listing from the FIFRA/TSCA Tracking System (FTTS) for all ten EPA regions. The information was obtained from the National Compliance Database (NCDB). NCDB supports the implementation of FIFRA (Federal Insecticide, Fungicide, and Rodenticide Act) and TSCA (Toxic Substances Control Act). Some EPA regions are now closing out records. Because of that, and the fact that some EPA regions are not providing EPA Headquarters with updated records, it was decided to create a HIST FTTS database. It included records that may not be included in the newer FTTS database updates. This database is no longer updated.

Date of Government Version: 10/19/2006 Date Data Arrived at EDR: 03/01/2007 Date Made Active in Reports: 04/10/2007

Number of Days to Update: 40

Source: Environmental Protection Agency

Telephone: 202-564-2501 Last EDR Contact: 12/17/2007

Next Scheduled EDR Contact: 03/17/2008 Data Release Frequency: No Update Planned

HIST FTTS INSP: FIFRA/TSCA Tracking System Inspection & Enforcement Case Listing

A complete inspection and enforcement case listing from the FIFRA/TSCA Tracking System (FTTS) for all ten EPA regions. The information was obtained from the National Compliance Database (NCDB). NCDB supports the implementation of FIFRA (Federal Insecticide, Fungicide, and Rodenticide Act) and TSCA (Toxic Substances Control Act). Some EPA regions are now closing out records. Because of that, and the fact that some EPA regions are not providing EPA Headquarters with updated records, it was decided to create a HIST FTTS database. It included records that may not be included in the newer FTTS database updates. This database is no longer updated.

Date of Government Version: 10/19/2006 Date Data Arrived at EDR: 03/01/2007 Date Made Active in Reports: 04/10/2007

Number of Days to Update: 40

Source: Environmental Protection Agency

Telephone: 202-564-2501 Last EDR Contact: 12/17/2008

Next Scheduled EDR Contact: 03/17/2008 Data Release Frequency: No Update Planned

SSTS: Section 7 Tracking Systems

Section 7 of the Federal Insecticide, Fungicide and Rodenticide Act, as amended (92 Stat. 829) requires all registered pesticide-producing establishments to submit a report to the Environmental Protection Agency by March 1st each year. Each establishment must report the types and amounts of pesticides, active ingredients and devices being produced, and those having been produced and sold or distributed in the past year.

Date of Government Version: 12/31/2009 Date Data Arrived at EDR: 12/10/2010 Date Made Active in Reports: 02/25/2011

Number of Days to Update: 77

Source: EPA Telephone: 202-564-4203 Last EDR Contact: 08/18/2011

Next Scheduled EDR Contact: 11/14/2011 Data Release Frequency: Annually

ICIS: Integrated Compliance Information System

The Integrated Compliance Information System (ICIS) supports the information needs of the national enforcement and compliance program as well as the unique needs of the National Pollutant Discharge Elimination System (NPDES) program.

Date of Government Version: 01/07/2011 Date Data Arrived at EDR: 01/21/2011 Date Made Active in Reports: 03/21/2011

Number of Days to Update: 59

Source: Environmental Protection Agency

Telephone: 202-564-5088 Last EDR Contact: 09/26/2011

Next Scheduled EDR Contact: 01/09/2012 Data Release Frequency: Quarterly

PADS: PCB Activity Database System

PCB Activity Database. PADS Identifies generators, transporters, commercial storers and/or brokers and disposers of PCB's who are required to notify the EPA of such activities.

Date of Government Version: 11/01/2010 Date Data Arrived at EDR: 11/10/2010 Date Made Active in Reports: 02/16/2011

Number of Days to Update: 98

Source: EPA

Telephone: 202-566-0500 Last EDR Contact: 10/19/2011

Next Scheduled EDR Contact: 01/30/2012 Data Release Frequency: Annually

MLTS: Material Licensing Tracking System

MLTS is maintained by the Nuclear Regulatory Commission and contains a list of approximately 8,100 sites which possess or use radioactive materials and which are subject to NRC licensing requirements. To maintain currency, EDR contacts the Agency on a quarterly basis.

Date of Government Version: 06/21/2011 Date Data Arrived at EDR: 07/15/2011 Date Made Active in Reports: 09/13/2011

Number of Days to Update: 60

Source: Nuclear Regulatory Commission

Telephone: 301-415-7169 Last EDR Contact: 09/12/2011

Next Scheduled EDR Contact: 12/26/2011 Data Release Frequency: Quarterly

RADINFO: Radiation Information Database

The Radiation Information Database (RADINFO) contains information about facilities that are regulated by U.S. Environmental Protection Agency (EPA) regulations for radiation and radioactivity.

Date of Government Version: 01/11/2011 Date Data Arrived at EDR: 01/13/2011 Date Made Active in Reports: 02/16/2011

Number of Days to Update: 34

Source: Environmental Protection Agency

Telephone: 202-343-9775 Last EDR Contact: 10/13/2011

Next Scheduled EDR Contact: 01/23/2012 Data Release Frequency: Quarterly

### FINDS: Facility Index System/Facility Registry System

Facility Index System. FINDS contains both facility information and 'pointers' to other sources that contain more detail. EDR includes the following FINDS databases in this report: PCS (Permit Compliance System), AIRS (Aerometric Information Retrieval System), DOCKET (Enforcement Docket used to manage and track information on civil judicial enforcement cases for all environmental statutes), FURS (Federal Underground Injection Control), C-DOCKET (Criminal Docket System used to track criminal enforcement actions for all environmental statutes), FFIS (Federal Facilities Information System), STATE (State Environmental Laws and Statutes), and PADS (PCB Activity Data System).

Date of Government Version: 04/14/2010 Date Data Arrived at EDR: 04/16/2010 Date Made Active in Reports: 05/27/2010

Number of Days to Update: 41

Source: EPA

Telephone: (415) 947-8000 Last EDR Contact: 09/13/2011

Next Scheduled EDR Contact: 12/26/2011 Data Release Frequency: Quarterly

## RAATS: RCRA Administrative Action Tracking System

RCRA Administration Action Tracking System. RAATS contains records based on enforcement actions issued under RCRA pertaining to major violators and includes administrative and civil actions brought by the EPA. For administration actions after September 30, 1995, data entry in the RAATS database was discontinued. EPA will retain a copy of the database for historical records. It was necessary to terminate RAATS because a decrease in agency resources made it impossible to continue to update the information contained in the database.

Date of Government Version: 04/17/1995 Date Data Arrived at EDR: 07/03/1995 Date Made Active in Reports: 08/07/1995

Number of Days to Update: 35

Source: EPA

Telephone: 202-564-4104 Last EDR Contact: 06/02/2008

Next Scheduled EDR Contact: 09/01/2008 Data Release Frequency: No Update Planned

### BRS: Biennial Reporting System

The Biennial Reporting System is a national system administered by the EPA that collects data on the generation and management of hazardous waste. BRS captures detailed data from two groups: Large Quantity Generators (LQG) and Treatment, Storage, and Disposal Facilities.

Date of Government Version: 12/31/2009 Date Data Arrived at EDR: 03/01/2011 Date Made Active in Reports: 05/02/2011

Number of Days to Update: 62

Source: EPA/NTIS
Telephone: 800-424-9346
Last EDR Contact: 09/01/2011

Next Scheduled EDR Contact: 12/12/2011 Data Release Frequency: Biennially

#### FEDERAL FACILITY: Federal Facility Site Information listing

A listing of National Priority List (NPL) and Base Realignment and Closure (BRAC) sites found in the Comprehensive Environmental Response, Compensation and Liability Information System (CERCLIS) Database where EPAa??s Federal Facilities Restoration and Reuse Office is involved in cleanup activities.

Date of Government Version: 12/10/2010 Date Data Arrived at EDR: 01/11/2011 Date Made Active in Reports: 02/16/2011

Number of Days to Update: 36

Source: Environmental Protection Agency

Telephone: 703-603-8704 Last EDR Contact: 10/14/2011

Next Scheduled EDR Contact: 01/23/2012 Data Release Frequency: Varies

### US HIST CDL: National Clandestine Laboratory Register

A listing of clandestine drug lab locations. The U.S. Department of Justice ("the Department") provides this web site as a public service. It contains addresses of some locations where law enforcement agencies reported they found chemicals or other items that indicated the presence of either clandestine drug laboratories or dumpsites. In most cases, the source of the entries is not the Department, and the Department has not verified the entry and does not guarantee its accuracy. Members of the public must verify the accuracy of all entries by, for example, contacting local law enforcement and local health departments.

Date of Government Version: 09/01/2007 Date Data Arrived at EDR: 11/19/2008 Date Made Active in Reports: 03/30/2009

Number of Days to Update: 131

Source: Drug Enforcement Administration

Telephone: 202-307-1000 Last EDR Contact: 03/23/2009

Next Scheduled EDR Contact: 06/22/2009 Data Release Frequency: No Update Planned

PCB TRANSFORMER: PCB Transformer Registration Database

The database of PCB transformer registrations that includes all PCB registration submittals.

Date of Government Version: 01/01/2008 Date Data Arrived at EDR: 02/18/2009 Date Made Active in Reports: 05/29/2009

Number of Days to Update: 100

Source: Environmental Protection Agency

Telephone: 202-566-0517 Last EDR Contact: 10/19/2011

Next Scheduled EDR Contact: 11/14/2011 Data Release Frequency: Varies

COAL ASH DOE: Sleam-Electric Plan Operation Data

A listing of power plants that store ash in surface ponds.

Date of Government Version: 12/31/2005 Date Data Arrived at EDR: 08/07/2009 Date Made Active in Reports: 10/22/2009

Number of Days to Update: 76

Source: Department of Energy Telephone: 202-586-8719 Last EDR Contact: 10/18/2011

Next Scheduled EDR Contact: 01/30/2012 Data Release Frequency: Varies

FEMA UST: Underground Storage Tank Listing

A listing of all FEMA owned underground storage tanks.

Date of Government Version: 01/01/2010 Date Data Arrived at EDR: 02/16/2010 Date Made Active in Reports: 04/12/2010

Number of Days to Update: 55

Source: FEMA

Telephone: 202-646-5797 Last EDR Contact: 10/17/2011

Next Scheduled EDR Contact: 01/30/2012 Data Release Frequency: Varies

COAL ASH EPA: Coal Combustion Residues Surface Impoundments List

A listing of coal combustion residues surface impoundments with high hazard potential ratings.

Date of Government Version: 08/17/2010 Date Data Arrived at EDR: 01/03/2011 Date Made Active in Reports: 03/21/2011

Number of Days to Update: 77

Source: Environmental Protection Agency

Telephone: N/A

Last EDR Contact: 09/16/2011

Next Scheduled EDR Contact: 12/26/2011 Data Release Frequency: Varies

SCRD DRYCLEANERS: State Coalition for Remediation of Drycleaners Listing

The State Coalition for Remediation of Drycleaners was established in 1998, with support from the U.S. EPA Office of Superfund Remediation and Technology Innovation. It is comprised of representatives of states with established drycleaner remediation programs. Currently the member states are Alabama, Connecticut, Florida, Illinois, Kansas, Minnesota, Missouri, North Carolina, Oregon, South Carolina, Tennessee, Texas, and Wisconsin.

Date of Government Version: 03/07/2011 Date Data Arrived at EDR: 03/09/2011 Date Made Active in Reports: 05/02/2011

Number of Days to Update: 54

Source: Environmental Protection Agency

Telephone: 615-532-8599 Last EDR Contact: 10/24/2011

Next Scheduled EDR Contact: 02/06/2012 Data Release Frequency: Varies

# STATE AND LOCAL RECORDS

HIST CAL-SITES: Calsites Database

The Calsites database contains potential or confirmed hazardous substance release properties. In 1996, California EPA reevaluated and significantly reduced the number of sites in the Calsites database. No longer updated by the state agency. It has been replaced by ENVIROSTOR.

Date of Government Version: 08/08/2005 Date Data Arrived at EDR: 08/03/2006 Date Made Active in Reports: 08/24/2006

Number of Days to Update: 21

Source: Department of Toxic Substance Control

Telephone: 916-323-3400 Last EDR Contact: 02/23/2009

Next Scheduled EDR Contact: 05/25/2009 Data Release Frequency: No Update Planned

CA BOND EXP. PLAN: Bond Expenditure Plan

Department of Health Services developed a site-specific expenditure plan as the basis for an appropriation of

Hazardous Substance Cleanup Bond Act funds. It is not updated.

Date of Government Version: 01/01/1989 Date Data Arrived at EDR: 07/27/1994 Date Made Active in Reports: 08/02/1994

Number of Days to Update: 6

Source: Department of Health Services

Telephone: 916-255-2118 Last EDR Contact: 05/31/1994 Next Scheduled EDR Contact: N/A

Data Release Frequency: No Update Planned

SCH: School Property Evaluation Program

This category contains proposed and existing school sites that are being evaluated by DTSC for possible hazardous materials contamination. In some cases, these properties may be listed in the CalSites category depending on the level of threat to public health and safety or the environment they pose.

Date of Government Version: 09/13/2011 Date Data Arrived at EDR: 09/15/2011 Date Made Active in Reports: 10/24/2011

Number of Days to Update: 39

Source: Department of Toxic Substances Control

Telephone: 916-323-3400 Last EDR Contact: 09/15/2011

Next Scheduled EDR Contact: 11/21/2011 Data Release Frequency: Quarterly

TOXIC PITS: Toxic Pits Cleanup Act Sites

Toxic PITS Cleanup Act Sites. TOXIC PITS identifies sites suspected of containing hazardous substances where cleanup has not yet been completed.

Date of Government Version: 07/01/1995 Date Data Arrived at EDR: 08/30/1995 Date Made Active in Reports: 09/26/1995

Number of Days to Update: 27

Source: State Water Resources Control Board

Telephone: 916-227-4364 Last EDR Contact: 01/26/2009

Next Scheduled EDR Contact: 04/27/2009 Data Release Frequency: No Update Planned

SWF/LF (SWIS): Solid Waste Information System

Active, Closed and Inactive Landfills. SWF/LF records typically contain an inventory of solid waste disposal facilities or landfills. These may be active or inactive facilities or open dumps that failed to meet RCRA Section 4004 criteria for solid waste landfills or disposal sites.

Date of Government Version: 08/22/2011 Date Data Arrived at EDR: 08/24/2011 Date Made Active in Reports: 10/03/2011

Number of Days to Update: 40

Source: Department of Resources Recycling and Recovery

Telephone: 916-341-6320 Last EDR Contact: 08/24/2011

Next Scheduled EDR Contact: 12/05/2011 Data Release Frequency: Quarterly

WMUDS/SWAT: Waste Management Unit Database

Waste Management Unit Database System. WMUDS is used by the State Water Resources Control Board staff and the Regional Water Quality Control Boards for program tracking and inventory of waste management units. WMUDS is composed of the following databases: Facility Information, Scheduled Inspections Information, Waste Management Unit Information, SWAT Program Information, SWAT Report Summary Information, SWAT Report Summary Data, Chapter 15 (formerly Subchapter 15) Information, Chapter 15 Monitoring Parameters, TPCA Program Information, RCRA Program Information, Closure Information, and Interested Parties Information.

Date of Government Version: 04/01/2000 Date Data Arrived at EDR: 04/10/2000 Date Made Active in Reports: 05/10/2000

Number of Days to Update: 30

Source: State Water Resources Control Board

Telephone: 916-227-4448 Last EDR Contact: 08/15/2011

Next Scheduled EDR Contact: 11/28/2011 Data Release Frequency: No Update Planned

NPDES: NPDES Permits Listing

A listing of NPDES permits, including stormwater.

Date of Government Version: 08/23/2011 Date Data Arrived at EDR: 08/24/2011 Date Made Active in Reports: 10/03/2011

Number of Days to Update: 40

Source: State Water Resources Control Board

Telephone: 916-445-9379 Last EDR Contact: 08/24/2011

Next Scheduled EDR Contact: 12/05/2011 Data Release Frequency: Quarterly

WDS: Waste Discharge System

Sites which have been issued waste discharge requirements.

Date of Government Version: 06/19/2007 Date Data Arrived at EDR: 06/20/2007 Date Made Active in Reports: 06/29/2007

Number of Days to Update: 9

Source: State Water Resources Control Board

Telephone: 916-341-5227 Last EDR Contact: 08/31/2011

Next Scheduled EDR Contact: 12/12/2011 Data Release Frequency: Quarterly

CORTESE: "Cortese" Hazardous Waste & Substances Sites List

The sites for the list are designated by the State Water Resource Control Board (LUST), the Integrated Waste Board (SWF/LS), and the Department of Toxic Substances Control (Cal-Sites). This listing is no longer updated

by the state agency.

Date of Government Version: 10/03/2011 Date Data Arrived at EDR: 10/04/2011 Date Made Active in Reports: 10/25/2011

Number of Days to Update: 21

Source: CAL EPA/Office of Emergency Information

Telephone: 916-323-3400 Last EDR Contact: 10/04/2011

Next Scheduled EDR Contact: 01/16/2012 Data Release Frequency: Quarterly

HIST CORTESE: Hazardous Waste & Substance Site List

The sites for the list are designated by the State Water Resource Control Board [LUST], the Integrated Waste Board [SWF/LS], and the Department of Toxic Substances Control [CALSITES].

Date of Government Version: 04/01/2001 Date Data Arrived at EDR: 01/22/2009 Date Made Active in Reports: 04/08/2009

Number of Days to Update: 76

Source: Department of Toxic Substances Control

Telephone: 916-323-3400 Last EDR Contact: 01/22/2009 Next Scheduled EDR Contact: N/A

Data Release Frequency: No Update Planned

SWRCY: Recycler Database

A listing of recycling facilities in California.

Date of Government Version: 09/08/2011 Date Data Arrived at EDR: 09/20/2011 Date Made Active in Reports: 10/24/2011

Number of Days to Update: 34

Source: Department of Conservation

Telephone: 916-323-3836 Last EDR Contact: 09/20/2011

Next Scheduled EDR Contact: 01/02/2012 Data Release Frequency: Quarterly

LUST: Geotracker's Leaking Underground Fuel Tank Report

Leaking Underground Storage Tank Incident Reports. LUST records contain an inventory of reported leaking underground storage tank incidents. Not all states maintain these records, and the information stored varies by state. For more information on a particular leaking underground storage tank sites, please contact the appropriate regulatory agency.

Date of Government Version: 09/19/2011 Date Data Arrived at EDR: 09/20/2011 Date Made Active in Reports: 10/24/2011

Number of Days to Update: 34

Source: State Water Resources Control Board

Telephone: see region list Last EDR Contact: 09/20/2011

Next Scheduled EDR Contact: 01/02/2012 Data Release Frequency: Quarterly

LUST REG 1: Active Toxic Site Investigation

Del Norte, Humboldt, Lake, Mendocino, Modoc, Siskiyou, Sonoma, Trinity counties. For more current information, please refer to the State Water Resources Control Board's LUST database.

Date of Government Version: 02/01/2001 Date Data Arrived at EDR: 02/28/2001 Date Made Active in Reports: 03/29/2001

Number of Days to Update: 29

Source: California Regional Water Quality Control Board North Coast (1)

Telephone: 707-570-3769 Last EDR Contact: 08/01/2011

Next Scheduled EDR Contact: 11/14/2011 Data Release Frequency: No Update Planned

LUST REG 2: Fuel Leak List

Leaking Underground Storage Tank locations. Alameda, Contra Costa, Marin, Napa, San Francisco, San Mateo, Santa

Clara, Solano, Sonoma counties.

Date of Government Version: 09/30/2004 Date Data Arrived at EDR: 10/20/2004 Date Made Active in Reports: 11/19/2004

Number of Days to Update: 30

Source: California Regional Water Quality Control Board San Francisco Bay Region (2)

Telephone: 510-622-2433 Last EDR Contact: 09/19/2011

Next Scheduled EDR Contact: 01/02/2012 Data Release Frequency: Quarterly

LUST REG 3: Leaking Underground Storage Tank Database

Leaking Underground Storage Tank locations. Monterey, San Benito, San Luis Obispo, Santa Barbara, Santa Cruz counties.

Date of Government Version: 05/19/2003 Date Data Arrived at EDR: 05/19/2003 Date Made Active in Reports: 06/02/2003

Number of Days to Update: 14

Source: California Regional Water Quality Control Board Central Coast Region (3)

Telephone: 805-542-4786 Last EDR Contact: 07/18/2011

Next Scheduled EDR Contact: 10/31/2011 Data Release Frequency: No Update Planned

LUST REG 9: Leaking Underground Storage Tank Report

Orange, Riverside, San Diego counties. For more current information, please refer to the State Water Resources

Control Board's LUST database.

Date of Government Version: 03/01/2001 Date Data Arrived at EDR: 04/23/2001 Date Made Active in Reports: 05/21/2001

Number of Days to Update: 28

Source: California Regional Water Quality Control Board San Diego Region (9)

Telephone: 858-637-5595 Last EDR Contact: 09/26/2011

Next Scheduled EDR Contact: 01/09/2012
Data Release Frequency: No Update Planned

LUST REG 5: Leaking Underground Storage Tank Database

Leaking Underground Storage Tank locations. Alameda, Alpine, Amador, Butte, Colusa, Contra Costa, Calveras, El Dorado, Fresno, Glenn, Kern, Kings, Lake, Lassen, Madera, Mariposa, Merced, Modoc, Napa, Nevada, Placer, Plumas,

Sacramento, San Joaquin, Shasta, Solano, Stanislaus, Sutter, Tehama, Tulare, Tuolumne, Yolo, Yuba counties.

Date of Government Version: 07/01/2008 Date Data Arrived at EDR: 07/22/2008 Date Made Active in Reports: 07/31/2008

Number of Days to Update: 9

Source: California Regional Water Quality Control Board Central Valley Region (5)

Telephone: 916-464-4834 Last EDR Contact: 07/01/2011

Next Scheduled EDR Contact: 10/17/2011 Data Release Frequency: Quarterly

LUST REG 6L: Leaking Underground Storage Tank Case Listing

For more current information, please refer to the State Water Resources Control Board's LUST database.

Date of Government Version: 09/09/2003 Date Data Arrived at EDR: 09/10/2003 Date Made Active in Reports: 10/07/2003

Number of Days to Update: 27

Source: California Regional Water Quality Control Board Lahontan Region (6)

Telephone: 530-542-5572 Last EDR Contact: 09/12/2011

Next Scheduled EDR Contact: 12/26/2011 Data Release Frequency: No Update Planned

LUST REG 6V: Leaking Underground Storage Tank Case Listing

Leaking Underground Storage Tank locations. Inyo, Kern, Los Angeles, Mono, San Bernardino counties.

Date of Government Version: 06/07/2005 Date Data Arrived at EDR: 06/07/2005 Date Made Active in Reports: 06/29/2005

Number of Days to Update: 22

Source: California Regional Water Quality Control Board Victorville Branch Office (6)

Telephone: 760-241-7365 Last EDR Contact: 09/12/2011

Next Scheduled EDR Contact: 12/26/2011 Data Release Frequency: No Update Planned

LUST REG 7: Leaking Underground Storage Tank Case Listing

Leaking Underground Storage Tank locations. Imperial, Riverside, San Diego, Santa Barbara counties.

Date of Government Version: 02/26/2004 Date Data Arrived at EDR: 02/26/2004 Date Made Active in Reports: 03/24/2004

Number of Days to Update: 27

Source: California Regional Water Quality Control Board Colorado River Basin Region (7)

Telephone: 760-776-8943 Last EDR Contact: 08/01/2011

Next Scheduled EDR Contact: 11/14/2011 Data Release Frequency: No Update Planned

LUST REG 8: Leaking Underground Storage Tanks

California Regional Water Quality Control Board Santa Ana Region (8). For more current information, please refer to the State Water Resources Control Board's LUST database.

Date of Government Version: 02/14/2005 Date Data Arrived at EDR: 02/15/2005 Date Made Active in Reports: 03/28/2005

Number of Days to Update: 41

Source: California Regional Water Quality Control Board Santa Ana Region (8)

Telephone: 909-782-4496 Last EDR Contact: 08/15/2011

Next Scheduled EDR Contact: 11/28/2011

Data Release Frequency: Varies

LUST REG 4: Underground Storage Tank Leak List

Los Angeles, Ventura counties. For more current information, please refer to the State Water Resources Control Board's LUST database.

Date of Government Version: 09/07/2004 Date Data Arrived at EDR: 09/07/2004 Date Made Active in Reports: 10/12/2004

Number of Days to Update: 35

Source: California Regional Water Quality Control Board Los Angeles Region (4)

Telephone: 213-576-6710 Last EDR Contact: 09/06/2011

Next Scheduled EDR Contact: 12/19/2011 Data Release Frequency: No Update Planned

CA FID UST: Facility Inventory Database

The Facility Inventory Database (FID) contains a historical listing of active and inactive underground storage tank locations from the State Water Resource Control Board. Refer to local/county source for current data.

Date of Government Version: 10/31/1994 Date Data Arrived at EDR: 09/05/1995 Date Made Active in Reports: 09/29/1995

Number of Days to Update: 24

Source: California Environmental Protection Agency

Telephone: 916-341-5851 Last EDR Contact: 12/28/1998 Next Scheduled EDR Contact: N/A

Data Release Frequency: No Update Planned

SLIC: Statewide SLIC Cases

The SLIC (Spills, Leaks, Investigations and Cleanup) program is designed to protect and restore water quality from spills, leaks, and similar discharges.

Date of Government Version: 09/19/2011 Date Data Arrived at EDR: 09/20/2011 Date Made Active in Reports: 10/24/2011

Number of Days to Update: 34

Source: State Water Resources Control Board

Telephone: 866-480-1028 Last EDR Contact: 09/20/2011

Next Scheduled EDR Contact: 01/02/2012

Data Release Frequency: Varies

SLIC REG 1: Active Toxic Site Investigations

The SLIC (Spills, Leaks, Investigations and Cleanup) program is designed to protect and restore water quality from spills, leaks, and similar discharges.

Date of Government Version: 04/03/2003 Date Data Arrived at EDR: 04/07/2003 Date Made Active in Reports: 04/25/2003

Number of Days to Update: 18

Source: California Regional Water Quality Control Board, North Coast Region (1)

Telephone: 707-576-2220 Last EDR Contact: 08/01/2011

Next Scheduled EDR Contact: 11/14/2011 Data Release Frequency: No Update Planned

SLIC REG 2: Spills, Leaks, Investigation & Cleanup Cost Recovery Listing

The SLIC (Spills, Leaks, Investigations and Cleanup) program is designed to protect and restore water quality

from spills, leaks, and similar discharges.

Date of Government Version: 09/30/2004 Date Data Arrived at EDR: 10/20/2004 Date Made Active in Reports: 11/19/2004

Number of Days to Update: 30

Source: Regional Water Quality Control Board San Francisco Bay Region (2)

Telephone: 510-286-0457 Last EDR Contact: 09/19/2011

Next Scheduled EDR Contact: 01/02/2012 Data Release Frequency: Quarterly

SLIC REG 3: Spills, Leaks, Investigation & Cleanup Cost Recovery Listing

The SLIC (Spills, Leaks, Investigations and Cleanup) program is designed to protect and restore water quality

from spills, leaks, and similar discharges.

Date of Government Version: 05/18/2006 Date Data Arrived at EDR: 05/18/2006 Date Made Active in Reports: 06/15/2006

Number of Days to Update: 28

Source: California Regional Water Quality Control Board Central Coast Region (3)

Telephone: 805-549-3147 Last EDR Contact: 07/18/2011

Next Scheduled EDR Contact: 10/31/2011 Data Release Frequency: Semi-Annually

SLIC REG 4: Spills, Leaks, Investigation & Cleanup Cost Recovery Listing

The SLIC (Spills, Leaks, Investigations and Cleanup) program is designed to protect and restore water quality

from spills, leaks, and similar discharges.

Date of Government Version: 11/17/2004 Date Data Arrived at EDR: 11/18/2004 Date Made Active in Reports: 01/04/2005

Number of Days to Update: 47

Source: Region Water Quality Control Board Los Angeles Region (4)

Telephone: 213-576-6600 Last EDR Contact: 07/01/2011

Next Scheduled EDR Contact: 10/17/2011 Data Release Frequency: Varies

SLIC REG 5: Spills, Leaks, Investigation & Cleanup Cost Recovery Listing

The SLIC (Spills, Leaks, Investigations and Cleanup) program is designed to protect and restore water quality

from spills, leaks, and similar discharges.

Date of Government Version: 04/01/2005 Date Data Arrived at EDR: 04/05/2005 Date Made Active in Reports: 04/21/2005

Number of Days to Update: 16

Source: Regional Water Quality Control Board Central Valley Region (5)

Telephone: 916-464-3291 Last EDR Contact: 09/12/2011

Next Scheduled EDR Contact: 12/26/2011 Data Release Frequency: Semi-Annually

SLIC REG 6V: Spills, Leaks, Investigation & Cleanup Cost Recovery Listing

The SLIC (Spills, Leaks, Investigations and Cleanup) program is designed to protect and restore water quality

from spills, leaks, and similar discharges.

Date of Government Version: 05/24/2005 Date Data Arrived at EDR: 05/25/2005 Date Made Active in Reports: 06/16/2005

Number of Days to Update: 22

Source: Regional Water Quality Control Board, Victorville Branch

Telephone: 619-241-6583 Last EDR Contact: 08/15/2011

Next Scheduled EDR Contact: 11/28/2011 Data Release Frequency: Semi-Annually

SLIC REG 6L: SLIC Sites

The SLIC (Spills, Leaks, Investigations and Cleanup) program is designed to protect and restore water quality

from spills, leaks, and similar discharges.

Date of Government Version: 09/07/2004 Date Data Arrived at EDR: 09/07/2004 Date Made Active in Reports: 10/12/2004

Number of Days to Update: 35

Source: California Regional Water Quality Control Board, Lahontan Region

Telephone: 530-542-5574 Last EDR Contact: 08/15/2011

Next Scheduled EDR Contact: 11/28/2011 Data Release Frequency: No Update Planned

SLIC REG 7: SLIC List

The SLIC (Spills, Leaks, Investigations and Cleanup) program is designed to protect and restore water quality

from spills, leaks, and similar discharges.

Date of Government Version: 11/24/2004 Date Data Arrived at EDR: 11/29/2004 Date Made Active in Reports: 01/04/2005

Number of Days to Update: 36

Source: California Regional Quality Control Board, Colorado River Basin Region

Telephone: 760-346-7491 Last EDR Contact: 08/01/2011

Next Scheduled EDR Contact: 11/14/2011 Data Release Frequency: No Update Planned

SLIC REG 8: Spills, Leaks, Investigation & Cleanup Cost Recovery Listing

The SLIC (Spills, Leaks, Investigations and Cleanup) program is designed to protect and restore water quality

from spills, leaks, and similar discharges.

Date of Government Version: 04/03/2008 Date Data Arrived at EDR: 04/03/2008 Date Made Active in Reports: 04/14/2008

Number of Days to Update: 11

Source: California Region Water Quality Control Board Santa Ana Region (8)

Telephone: 951-782-3298 Last EDR Contact: 09/12/2011

Next Scheduled EDR Contact: 12/26/2011 Data Release Frequency: Semi-Annually

SLIC REG 9: Spills, Leaks, Investigation & Cleanup Cost Recovery Listing

The SLIC (Spills, Leaks, Investigations and Cleanup) program is designed to protect and restore water quality

from spills, leaks, and similar discharges.

Date of Government Version: 09/10/2007 Date Data Arrived at EDR: 09/11/2007 Date Made Active in Reports: 09/28/2007

Number of Days to Update: 17

Source: California Regional Water Quality Control Board San Diego Region (9)

Telephone: 858-467-2980 Last EDR Contact: 08/08/2011

Next Scheduled EDR Contact: 11/21/2011 Data Release Frequency: Annually

UST: Active UST Facilities

Active UST facilities gathered from the local regulatory agencies

Date of Government Version: 09/19/2011 Date Data Arrived at EDR: 09/20/2011 Date Made Active in Reports: 10/19/2011

Number of Days to Update: 29

Source: SWRCB Telephone: 916-480-1028 Last EDR Contact: 09/20/2011

Next Scheduled EDR Contact: 01/02/2012 Data Release Frequency: Semi-Annually

UST MENDOCINO: Mendocino County UST Database

A listing of underground storage tank locations in Mendocino County.

Date of Government Version: 09/23/2009 Date Data Arrived at EDR: 09/23/2009 Date Made Active in Reports: 10/01/2009

Number of Days to Update: 8

Source: Department of Public Health

Telephone: 707-463-4466 Last EDR Contact: 09/06/2011

Next Scheduled EDR Contact: 12/19/2011 Data Release Frequency: Annually

HIST UST: Hazardous Substance Storage Container Database

The Hazardous Substance Storage Container Database is a historical listing of UST sites. Refer to local/county

source for current data.

Date of Government Version: 10/15/1990 Date Data Arrived at EDR: 01/25/1991 Date Made Active in Reports: 02/12/1991 Number of Days to Update: 18 Source: State Water Resources Control Board Telephone: 916-341-5851

Last EDR Contact: 07/26/2001 Next Scheduled EDR Contact: N/A

Data Release Frequency: No Update Planned

LIENS: Environmental Liens Listing

A listing of property locations with environmental liens for California where DTSC is a lien holder.

Date of Government Version: 09/19/2011 Date Data Arrived at EDR: 09/20/2011 Date Made Active in Reports: 10/24/2011

Number of Days to Update: 34

Source: Department of Toxic Substances Control

Telephone: 916-323-3400 Last EDR Contact: 09/12/2011

Next Scheduled EDR Contact: 12/26/2011 Data Release Frequency: Varies

SWEEPS UST: SWEEPS UST Listing

Statewide Environmental Evaluation and Planning System. This underground storage tank listing was updated and maintained by a company contacted by the SWRCB in the early 1990's. The listing is no longer updated or maintained.

The local agency is the contact for more information on a site on the SWEEPS list.

Date of Government Version: 06/01/1994 Date Data Arrived at EDR: 07/07/2005 Date Made Active in Reports: 08/11/2005

Number of Days to Update: 35

Source: State Water Resources Control Board

Telephone: N/A

Last EDR Contact: 06/03/2005 Next Scheduled EDR Contact: N/A

Data Release Frequency: No Update Planned

CHMIRS: California Hazardous Material Incident Report System

California Hazardous Material Incident Reporting System. CHMIRS contains information on reported hazardous material

incidents (accidental releases or spills).

Date of Government Version: 12/31/2010 Date Data Arrived at EDR: 05/03/2011 Date Made Active in Reports: 06/15/2011

Number of Days to Update: 43

Source: Office of Emergency Services

Telephone: 916-845-8400 Last EDR Contact: 08/01/2011

Next Scheduled EDR Contact: 11/14/2011

Data Release Frequency: Varies

LDS: Land Disposal Sites Listing

The Land Disposal program regulates of waste discharge to land for treatment, storage and disposal in waste management

units.

Date of Government Version: 09/19/2011 Date Data Arrived at EDR: 09/20/2011 Date Made Active in Reports: 10/24/2011

Number of Days to Update: 34

Source: State Water Quality Control Board

Telephone: 866-480-1028 Last EDR Contact: 09/20/2011

Next Scheduled EDR Contact: 01/02/2012 Data Release Frequency: Quarterly

MCS: Military Cleanup Sites Listing

The State Water Resources Control Board and nine Regional Water Quality Control Boards partner with the Department of Defense (DoD) through the Defense and State Memorandum of Agreement (DSMOA) to oversee the investigation and remediation of water quality issues at military facilities.

Date of Government Version: 09/19/2011 Date Data Arrived at EDR: 09/20/2011

Date Made Active in Reports: 10/24/2011

Number of Days to Update: 34

Source: State Water Resources Control Board

Telephone: 866-480-1028 Last EDR Contact: 09/20/2011

Next Scheduled EDR Contact: 01/02/2012 Data Release Frequency: Quarterly

AST: Aboveground Petroleum Storage Tank Facilities

Registered Aboveground Storage Tanks.

Date of Government Version: 08/01/2009 Date Data Arrived at EDR: 09/10/2009 Date Made Active in Reports: 10/01/2009

Number of Days to Update: 21

Source: State Water Resources Control Board

Telephone: 916-341-5712 Last EDR Contact: 10/11/2011

Next Scheduled EDR Contact: 01/23/2012 Data Release Frequency: Quarterly

NOTIFY 65: Proposition 65 Records

Listings of all Proposition 65 incidents reported to counties by the State Water Resources Control Board and the

Regional Water Quality Control Board. This database is no longer updated by the reporting agency.

Date of Government Version: 10/21/1993 Date Data Arrived at EDR: 11/01/1993 Date Made Active in Reports: 11/19/1993

Number of Days to Update: 18

Source: State Water Resources Control Board

Telephone: 916-445-3846 Last EDR Contact: 09/26/2011

Next Scheduled EDR Contact: 01/09/2012 Data Release Frequency: No Update Planned

## **DEED: Deed Restriction Listing**

Site Mitigation and Brownfields Reuse Program Facility Sites with Deed Restrictions & Hazardous Waste Management Program Facility Sites with Deed / Land Use Restriction. The DTSC Site Mitigation and Brownfields Reuse Program (SMBRP) list includes sites cleaned up under the program's oversight and generally does not include current or former hazardous waste facilities that required a hazardous waste facility permit. The list represents deed restrictions that are active. Some sites have multiple deed restrictions. The DTSC Hazardous Waste Management Program (HWMP) has developed a list of current or former hazardous waste facilities that have a recorded land use restriction at the local county recorder's office. The land use restrictions on this list were required by the DTSC HWMP as a result of the presence of hazardous substances that remain on site after the facility (or part of the facility) has been closed or cleaned up. The types of land use restriction include deed notice, deed restriction, or a land use restriction that binds current and future owners.

Date of Government Version: 09/12/2011 Date Data Arrived at EDR: 09/13/2011 Date Made Active in Reports: 10/07/2011

Number of Days to Update: 24

Source: Department of Toxic Substances Control

Telephone: 916-323-3400 Last EDR Contact: 09/13/2011

Next Scheduled EDR Contact: 12/26/2011 Data Release Frequency: Semi-Annually

## VCP: Voluntary Cleanup Program Properties

Contains low threat level properties with either confirmed or unconfirmed releases and the project proponents have request that DTSC oversee investigation and/or cleanup activities and have agreed to provide coverage for DTSC's costs.

Date of Government Version: 09/13/2011 Date Data Arrived at EDR: 09/15/2011 Date Made Active in Reports: 10/24/2011 Number of Days to Update: 39

Source: Department of Toxic Substances Control

Telephone: 916-323-3400 Last EDR Contact: 09/15/2011

Next Scheduled EDR Contact: 11/21/2011 Data Release Frequency: Quarterly

#### **DRYCLEANERS: Cleaner Facilities**

A list of drycleaner related facilities that have EPA ID numbers. These are facilities with certain SIC codes: power laundries, family and commercial; garment pressing and cleaner's agents; linen supply; coin-operated laundries and cleaning; drycleaning plants, except rugs; carpet and upholster cleaning; industrial launderers; laundry and garment services.

Date of Government Version: 06/28/2011 Date Data Arrived at EDR: 07/21/2011 Date Made Active in Reports: 08/11/2011

Number of Days to Update: 21

Source: Department of Toxic Substance Control

Telephone: 916-327-4498 Last EDR Contact: 09/12/2011

Next Scheduled EDR Contact: 12/26/2011 Data Release Frequency: Annually

## WIP: Well Investigation Program Case List

Well Investigation Program case in the San Gabriel and San Fernando Valley area.

Date of Government Version: 07/03/2009 Date Data Arrived at EDR: 07/21/2009 Date Made Active in Reports: 08/03/2009

Number of Days to Update: 13

Source: Los Angeles Water Quality Control Board

Telephone: 213-576-6726 Last EDR Contact: 10/03/2011

Next Scheduled EDR Contact: 01/16/2012 Data Release Frequency: Varies

## **ENF: Enforcement Action Listing**

A listing of Water Board Enforcement Actions. Formal is everything except Oral/Verbal Communication, Notice of Violation, Expedited Payment Letter, and Staff Enforcement Letter.

Date of Government Version: 08/15/2011 Date Data Arrived at EDR: 08/23/2011 Date Made Active in Reports: 10/03/2011

Number of Days to Update: 41

Source: State Water Resoruces Control Board

Telephone: 916-445-9379 Last EDR Contact: 08/01/2011

Next Scheduled EDR Contact: 11/14/2011 Data Release Frequency: Varies

## CDL: Clandestine Drug Labs

A listing of drug lab locations. Listing of a location in this database does not indicate that any illegal drug lab materials were or were not present there, and does not constitute a determination that the location either requires or does not require additional cleanup work.

Date of Government Version: 06/30/2011 Date Data Arrived at EDR: 08/11/2011 Date Made Active in Reports: 09/09/2011

Number of Days to Update: 29

Source: Department of Toxic Substances Control

Telephone: 916-255-6504 Last EDR Contact: 10/03/2011

Next Scheduled EDR Contact: 01/16/2012 Data Release Frequency: Varies

## RESPONSE: State Response Sites

Identifies confirmed release sites where DTSC is involved in remediation, either in a lead or oversight capacity. These confirmed release sites are generally high-priority and high potential risk.

Date of Government Version: 09/13/2011 Date Data Arrived at EDR: 09/15/2011 Date Made Active in Reports: 10/24/2011

Number of Days to Update: 39

Source: Department of Toxic Substances Control

Telephone: 916-323-3400 Last EDR Contact: 09/15/2011

Next Scheduled EDR Contact: 11/21/2011 Data Release Frequency: Quarterly

#### HAZNET: Facility and Manifest Data

Facility and Manifest Data. The data is extracted from the copies of hazardous waste manifests received each year by the DTSC. The annual volume of manifests is typically 700,000 - 1,000,000 annually, representing approximately 350,000 - 500,000 shipments. Data are from the manifests submitted without correction, and therefore many contain some invalid values for data elements such as generator ID, TSD ID, waste category, and disposal method.

Date of Government Version: 12/31/2010 Date Data Arrived at EDR: 07/19/2011 Date Made Active in Reports: 08/16/2011

Number of Days to Update: 28

Source: California Environmental Protection Agency

Telephone: 916-255-1136 Last EDR Contact: 10/17/2011

Next Scheduled EDR Contact: 01/30/2012 Data Release Frequency: Annually

## EMI: Emissions Inventory Data

Toxics and criteria pollutant emissions data collected by the ARB and local air pollution agencies.

Date of Government Version: 12/31/2008 Date Data Arrived at EDR: 09/29/2010 Date Made Active in Reports: 10/18/2010

Number of Days to Update: 19

Source: California Air Resources Board

Telephone: 916-322-2990 Last EDR Contact: 09/30/2011

Next Scheduled EDR Contact: 01/09/2012 Data Release Frequency: Varies

## ENVIROSTOR: EnviroStor Database

The Department of Toxic Substances Control's (DTSC's) Site Mitigation and Brownfields Reuse Program's (SMBRP's) EnviroStor database identifes sites that have known contamination or sites for which there may be reasons to investigate further. The database includes the following site types: Federal Superfund sites (National Priorities List (NPL)); State Response, including Military Facilities and State Superfund; Voluntary Cleanup; and School sites. EnviroStor provides similar information to the information that was available in CalSites, and provides additional site information, including, but not limited to, identification of formerly-contaminated properties that have been released for reuse, properties where environmental deed restrictions have been recorded to prevent inappropriate land uses, and risk characterization information that is used to assess potential impacts to public health and the environment at contaminated sites.

Date of Government Version: 09/13/2011 Date Data Arrived at EDR: 09/15/2011 Date Made Active in Reports: 10/24/2011

Number of Days to Update: 39

Source: Department of Toxic Substances Control

Telephone: 916-323-3400 Last EDR Contact: 09/15/2011

Next Scheduled EDR Contact: 11/21/2011 Data Release Frequency: Quarterly

HAULERS: Registered Waste Tire Haulers Listing A listing of registered waste tire haulers.

Date of Government Version: 09/14/2011 Date Data Arrived at EDR: 09/15/2011 Date Made Active in Reports: 10/24/2011

Number of Days to Update: 39

Source: Integrated Waste Management Board

Telephone: 916-341-6422 Last EDR Contact: 09/06/2011

Next Scheduled EDR Contact: 12/05/2011 Data Release Frequency: Varies

HWP: EnviroStor Permitted Facilities Listing

Detailed information on permitted hazardous waste facilities and corrective action ("cleanups") tracked in EnviroStor.

Date of Government Version: 08/09/2010 Date Data Arrived at EDR: 08/11/2010 Date Made Active in Reports: 08/20/2010

Number of Days to Update: 9

Source: Department of Toxic Substances Control

Telephone: 916-323-3400 Last EDR Contact: 09/01/2011

Next Scheduled EDR Contact: 12/12/2011 Data Release Frequency: Quarterly

HWT: Registered Hazardous Waste Transporter Database

A listing of hazardous waste transporters. In California, unless specifically exempted, it is unlawful for any person to transport hazardous wastes unless the person holds a valid registration issued by DTSC. A hazardous waste transporter registration is valid for one year and is assigned a unique registration number.

Date of Government Version: 07/18/2011 Date Data Arrived at EDR: 07/19/2011 Date Made Active in Reports: 08/11/2011

Number of Days to Update: 23

Source: Department of Toxic Substances Control

Telephone: 916-440-7145 Last EDR Contact: 10/21/2011

Next Scheduled EDR Contact: 01/30/2012 Data Release Frequency: Quarterly

MWMP: Medical Waste Management Program Listing

The Medical Waste Management Program (MWMP) ensures the proper handling and disposal of medical waste by permitting and inspecting medical waste Offsite Treatment Facilities (PDF) and Transfer Stations (PDF) throughout the state. MWMP also oversees all Medical Waste Transporters.

Date of Government Version: 09/09/2011 Date Data Arrived at EDR: 09/13/2011 Date Made Active in Reports: 10/10/2011

Number of Days to Update: 27

Source: Department of Public Health

Telephone: 916-558-1784 Last EDR Contact: 09/12/2011

Next Scheduled EDR Contact: 12/26/2011 Data Release Frequency: Varies

PROC: Certified Processors Database A listing of certified processors.

Date of Government Version: 09/08/2011 Date Data Arrived at EDR: 09/20/2011 Date Made Active in Reports: 10/24/2011

Number of Days to Update: 34

Source: Department of Conservation

Telephone: 916-323-3836 Last EDR Contact: 09/20/2011

Next Scheduled EDR Contact: 01/02/2012 Data Release Frequency: Quarterly

## TRIBAL RECORDS

INDIAN RESERV: Indian Reservations

This map layer portrays Indian administered lands of the United States that have any area equal to or greater than 640 acres.

Date of Government Version: 12/31/2005 Date Data Arrived at EDR: 12/08/2006 Date Made Active in Reports: 01/11/2007

Number of Days to Update: 34

Source: USGS

Telephone: 202-208-3710 Last EDR Contact: 10/20/2011

Next Scheduled EDR Contact: 01/30/2012 Data Release Frequency: Semi-Annually

INDIAN ODI: Report on the Status of Open Dumps on Indian Lands

Location of open dumps on Indian land.

Date of Government Version: 12/31/1998 Date Data Arrived at EDR: 12/03/2007 Date Made Active in Reports: 01/24/2008

Number of Days to Update: 52

Source: Environmental Protection Agency

Telephone: 703-308-8245 Last EDR Contact: 08/08/2011

Next Scheduled EDR Contact: 11/21/2011 Data Release Frequency: Varies

INDIAN LUST R1: Leaking Underground Storage Tanks on Indian Land
A listing of leaking underground storage tank locations on Indian Land.

Date of Government Version: 05/05/2011 Date Data Arrived at EDR: 08/02/2011 Date Made Active in Reports: 09/13/2011

Number of Days to Update: 42

Source: EPA Region 1 Telephone: 617-918-1313 Last EDR Contact: 08/02/2011

Next Scheduled EDR Contact: 11/14/2011 Data Release Frequency: Varies

INDIAN LUST R9: Leaking Underground Storage Tanks on Indian Land LUSTs on Indian land in Arizona, California, New Mexico and Nevada

Date of Government Version: 01/31/2011 Date Data Arrived at EDR: 02/01/2011 Date Made Active in Reports: 03/21/2011

Number of Days to Update: 48

Source: Environmental Protection Agency

Telephone: 415-972-3372 Last EDR Contact: 08/01/2011

Next Scheduled EDR Contact: 11/14/2011 Data Release Frequency: Quarterly

INDIAN LUST R10: Leaking Underground Storage Tanks on Indian Land LUSTs on Indian land in Alaska, Idaho, Oregon and Washington.

Date of Government Version: 08/04/2011 Date Data Arrived at EDR: 08/05/2011 Date Made Active in Reports: 09/13/2011

Number of Days to Update: 39

Source: EPA Region 10 Telephone: 206-553-2857 Last EDR Contact: 08/01/2011

Next Scheduled EDR Contact: 11/14/2011 Data Release Frequency: Quarterly

INDIAN LUST R8: Leaking Underground Storage Tanks on Indian Land

LUSTs on Indian land in Colorado, Montana, North Dakota, South Dakota, Utah and Wyoming.

Date of Government Version: 08/18/2011 Date Data Arrived at EDR: 08/19/2011 Date Made Active in Reports: 09/13/2011

Number of Days to Update: 25

Source: EPA Region 8 Telephone: 303-312-6271 Last EDR Contact: 08/01/2011

Next Scheduled EDR Contact: 11/14/2011 Data Release Frequency: Quarterly

INDIAN LUST R7: Leaking Underground Storage Tanks on Indian Land LUSTs on Indian land in Iowa, Kansas, and Nebraska

Date of Government Version: 02/16/2011 Date Data Arrived at EDR: 06/02/2011 Date Made Active in Reports: 09/13/2011

Number of Days to Update: 103

Source: EPA Region 7 Telephone: 913-551-7003 Last EDR Contact: 08/02/2011

Next Scheduled EDR Contact: 11/14/2011 Data Release Frequency: Varies

INDIAN LUST R6: Leaking Underground Storage Tanks on Indian Land LUSTs on Indian land in New Mexico and Oklahoma.

EOOTS OF Indian land in New Mexico and Oki

Date of Government Version: 05/10/2011 Date Data Arrived at EDR: 05/11/2011 Date Made Active in Reports: 06/14/2011

Number of Days to Update: 34

Source: EPA Region 6 Telephone: 214-665-6597 Last EDR Contact: 08/01/2011

Next Scheduled EDR Contact: 11/14/2011 Data Release Frequency: Varies

INDIAN LUST R4: Leaking Underground Storage Tanks on Indian Land LUSTs on Indian land in Florida, Mississippi and North Carolina.

Date of Government Version: 08/11/2011 Date Data Arrived at EDR: 08/12/2011 Date Made Active in Reports: 09/13/2011

Number of Days to Update: 32

Source: EPA Region 4 Telephone: 404-562-8677 Last EDR Contact: 08/01/2011

Next Scheduled EDR Contact: 11/14/2011 Data Release Frequency: Semi-Annually

INDIAN UST R1: Underground Storage Tanks on Indian Land

The Indian Underground Storage Tank (UST) database provides information about underground storage tanks on Indian land in EPA Region 1 (Connecticut, Maine, Massachusetts, New Hampshire, Rhode Island, Vermont and ten Tribal Nations).

Date of Government Version: 05/05/2011 Date Data Arrived at EDR: 08/08/2011 Date Made Active in Reports: 09/13/2011

Number of Days to Update: 36

Source: EPA, Region 1 Telephone: 617-918-1313 Last EDR Contact: 08/02/2011

Next Scheduled EDR Contact: 11/14/2011 Data Release Frequency: Varies

INDIAN UST R6: Underground Storage Tanks on Indian Land

The Indian Underground Storage Tank (UST) database provides information about underground storage tanks on Indian land in EPA Region 6 (Louisiana, Arkansas, Oklahoma, New Mexico, Texas and 65 Tribes).

Date of Government Version: 05/10/2011 Date Data Arrived at EDR: 05/11/2011 Date Made Active in Reports: 06/14/2011

Number of Days to Update: 34

Source: EPA Region 6 Telephone: 214-665-7591 Last EDR Contact: 08/01/2011

Next Scheduled EDR Contact: 11/14/2011 Data Release Frequency: Semi-Annually

INDIAN UST R7: Underground Storage Tanks on Indian Land

The Indian Underground Storage Tank (UST) database provides information about underground storage tanks on Indian land in EPA Region 7 (Iowa, Kansas, Missouri, Nebraska, and 9 Tribal Nations).

Date of Government Version: 04/01/2011 Date Data Arrived at EDR: 06/01/2011 Date Made Active in Reports: 06/14/2011

Number of Days to Update: 13

Source: EPA Region 7 Telephone: 913-551-7003 Last EDR Contact: 08/02/2011

Next Scheduled EDR Contact: 11/14/2011 Data Release Frequency: Varies

INDIAN UST R8: Underground Storage Tanks on Indian Land

The Indian Underground Storage Tank (UST) database provides information about underground storage tanks on Indian land in EPA Region 8 (Colorado, Montana, North Dakota, South Dakota, Utah, Wyoming and 27 Tribal Nations).

Date of Government Version: 08/18/2011 Date Data Arrived at EDR: 08/19/2011 Date Made Active in Reports: 09/13/2011

Number of Days to Update: 25

Source: EPA Region 8 Telephone: 303-312-6137 Last EDR Contact: 08/01/2011

Next Scheduled EDR Contact: 11/14/2011 Data Release Frequency: Quarterly

INDIAN UST R9: Underground Storage Tanks on Indian Land

The Indian Underground Storage Tank (UST) database provides information about underground storage tanks on Indian land in EPA Region 9 (Arizona, California, Hawaii, Nevada, the Pacific Islands, and Tribal Nations).

Date of Government Version: 08/04/2011 Date Data Arrived at EDR: 08/05/2011 Date Made Active in Reports: 09/13/2011

Number of Days to Update: 39

Source: EPA Region 9 Telephone: 415-972-3368 Last EDR Contact: 08/01/2011

Next Scheduled EDR Contact: 11/14/2011 Data Release Frequency: Quarterly

INDIAN UST R4: Underground Storage Tanks on Indian Land

The Indian Underground Storage Tank (UST) database provides information about underground storage tanks on Indian land in EPA Region 4 (Alabama, Florida, Georgia, Kentucky, Mississippi, North Carolina, South Carolina, Tennessee and Tribal Nations)

Date of Government Version: 08/11/2011 Date Data Arrived at EDR: 08/12/2011 Date Made Active in Reports: 09/13/2011

Number of Days to Update: 32

Source: EPA Region 4 Telephone: 404-562-9424 Last EDR Contact: 08/01/2011

Next Scheduled EDR Contact: 11/14/2011 Data Release Frequency: Semi-Annually

INDIAN UST R5: Underground Storage Tanks on Indian Land

The Indian Underground Storage Tank (UST) database provides information about underground storage tanks on Indian land in EPA Region 5 (Michigan, Minnesota and Wisconsin and Tribal Nations).

Date of Government Version: 07/01/2011 Date Data Arrived at EDR: 08/26/2011 Date Made Active in Reports: 09/13/2011

Number of Days to Update: 18

Source: EPA Region 5 Telephone: 312-886-6136 Last EDR Contact: 08/01/2011

Next Scheduled EDR Contact: 11/14/2011 Data Release Frequency: Varies

INDIAN UST R10: Underground Storage Tanks on Indian Land

The Indian Underground Storage Tank (UST) database provides information about underground storage tanks on Indian land in EPA Region 10 (Alaska, Idaho, Oregon, Washington, and Tribal Nations).

Date of Government Version: 08/04/2011 Date Data Arrived at EDR: 08/05/2011 Date Made Active in Reports: 09/13/2011

Number of Days to Update: 39

Source: EPA Region 10 Telephone: 206-553-2857 Last EDR Contact: 08/01/2011

Next Scheduled EDR Contact: 11/14/2011 Data Release Frequency: Quarterly

INDIAN VCP R1: Voluntary Cleanup Priority Listing

A listing of voluntary cleanup priority sites located on Indian Land located in Region 1.

Date of Government Version: 05/05/2011 Date Data Arrived at EDR: 07/05/2011 Date Made Active in Reports: 09/13/2011

Number of Days to Update: 70

Source: EPA, Region 1 Telephone: 617-918-1102 Last EDR Contact: 10/04/2011

Next Scheduled EDR Contact: 01/16/2012 Data Release Frequency: Varies

INDIAN VCP R7: Voluntary Cleanup Priority Lisitng

A listing of voluntary cleanup priority sites located on Indian Land located in Region 7.

Date of Government Version: 03/20/2008 Date Data Arrived at EDR: 04/22/2008 Date Made Active in Reports: 05/19/2008

Number of Days to Update: 27

Source: EPA, Region 7 Telephone: 913-551-7365 Last EDR Contact: 04/20/2009

Next Scheduled EDR Contact: 07/20/2009 Data Release Frequency: Varies

#### **EDR PROPRIETARY RECORDS**

Manufactured Gas Plants: EDR Proprietary Manufactured Gas Plants

The EDR Proprietary Manufactured Gas Plant Database includes records of coal gas plants (manufactured gas plants) compiled by EDR's researchers. Manufactured gas sites were used in the United States from the 1800's to 1950's to produce a gas that could be distributed and used as fuel. These plants used whale oil, rosin, coal, or a mixture of coal, oil, and water that also produced a significant amount of waste. Many of the byproducts of the gas production, such as coal tar (oily waste containing volatile and non-volatile chemicals), sludges, oils and other compounds are potentially hazardous to human health and the environment. The byproduct from this process was frequently disposed of directly at the plant site and can remain or spread slowly, serving as a continuous source of soil and groundwater contamination.

Date of Government Version: N/A Source: EDR, Inc.

Date Data Arrived at EDR: N/A Telephone: N/A

Date Made Active in Reports: N/A Last EDR Contact: N/A

Number of Days to Update: N/A

Next Scheduled EDR Contact: N/A

Data Release Frequency: No Update Planned

**COUNTY RECORDS** 

## ALAMEDA COUNTY:

#### Contaminated Sites

A listing of contaminated sites overseen by the Toxic Release Program (oil and groundwater contamination from chemical releases and spills) and the Leaking Underground Storage Tank Program (soil and ground water contamination from leaking petroleum USTs).

Date of Government Version: 07/21/2011
Date Data Arrived at EDR: 07/21/2011
Date Made Active in Reports: 08/11/2011

Number of Days to Update: 21

Source: Alameda County Environmental Health Services

Telephone: 510-567-6700 Last EDR Contact: 10/03/2011

Next Scheduled EDR Contact: 01/16/2012 Data Release Frequency: Semi-Annually

## **Underground Tanks**

Underground storage tank sites located in Alameda county.

Date of Government Version: 07/21/2011 Date Data Arrived at EDR: 07/21/2011 Date Made Active in Reports: 08/11/2011

Number of Days to Update: 21

Source: Alameda County Environmental Health Services

Telephone: 510-567-6700 Last EDR Contact: 10/03/2011

Next Scheduled EDR Contact: 01/16/2012 Data Release Frequency: Semi-Annually

## **BUTTE COUNTY:**

CUPA Facility Listing
Cupa facility list.

Date of Government Version: 03/29/2011 Date Data Arrived at EDR: 04/20/2011 Date Made Active in Reports: 05/17/2011

Number of Days to Update: 27

Source: Public Health Department Telephone: 530-538-7149 Last EDR Contact: 10/17/2011

Next Scheduled EDR Contact: 01/30/2012

Data Release Frequency: Varies

## COLUSA COUNTY:

CUPA Facility List
Cupa facility list.

Date of Government Version: 12/01/2010 Date Data Arrived at EDR: 04/20/2011 Date Made Active in Reports: 05/17/2011

Number of Days to Update: 27

Source: Health & Human Services Telephone: 530-458-0396 Last EDR Contact: 10/17/2011

Next Scheduled EDR Contact: 10/31/2011 Data Release Frequency: Varies

## CONTRA COSTA COUNTY:

#### Site List

List includes sites from the underground tank, hazardous waste generator and business plan/2185 programs.

Date of Government Version: 08/30/2011 Date Data Arrived at EDR: 08/31/2011 Date Made Active in Reports: 09/19/2011

Number of Days to Update: 19

Source: Contra Costa Health Services Department

Telephone: 925-646-2286 Last EDR Contact: 08/09/2011

Next Scheduled EDR Contact: 11/21/2011 Data Release Frequency: Semi-Annually

## EL DORADO COUNTY:

CUPA Facility List CUPA facility list.

> Date of Government Version: 09/09/2011 Date Data Arrived at EDR: 09/09/2011 Date Made Active in Reports: 10/03/2011

Number of Days to Update: 24

Source: El Dorado County Environmental Management Department

Telephone: 530-621-6623 Last EDR Contact: 08/22/2011

Next Scheduled EDR Contact: 11/21/2011 Data Release Frequency: Varies

#### FRESNO COUNTY:

## **CUPA Resources List**

Certified Unified Program Agency. CUPA's are responsible for implementing a unified hazardous materials and hazardous waste management regulatory program. The agency provides oversight of businesses that deal with hazardous materials, operate underground storage tanks or aboveground storage tanks.

Date of Government Version: 07/18/2011 Date Data Arrived at EDR: 07/19/2011 Date Made Active in Reports: 08/11/2011

Number of Days to Update: 23

Source: Dept. of Community Health Telephone: 559-445-3271 Last EDR Contact: 10/17/2011

Next Scheduled EDR Contact: 01/30/2012 Data Release Frequency: Semi-Annually

## HUMBOLDT COUNTY:

CUPA Facility List CUPA facility list.

> Date of Government Version: 02/08/2011 Date Data Arrived at EDR: 03/03/2011 Date Made Active in Reports: 03/24/2011

Number of Days to Update: 21

Source: Humboldt County Environmental Health

Telephone: N/A

Last EDR Contact: 10/27/2011

Next Scheduled EDR Contact: 12/12/2011 Data Release Frequency: Varies

## INYO COUNTY:

**CUPA Facility List** 

Cupa facility list.

Date of Government Version: 09/12/2011 Date Data Arrived at EDR: 09/13/2011 Date Made Active in Reports: 10/03/2011

Number of Days to Update: 20

Source: Inyo County Environmental Health Services

Telephone: 760-878-0238 Last EDR Contact: 09/12/2011

Next Scheduled EDR Contact: 12/12/2011 Data Release Frequency: Varies

KERN COUNTY:

Underground Storage Tank Sites & Tank Listing Kern County Sites and Tanks Listing.

Date of Government Version: 08/31/2010 Date Data Arrived at EDR: 09/01/2010 Date Made Active in Reports: 09/30/2010

Number of Days to Update: 29

Source: Kern County Environment Health Services Department

Telephone: 661-862-8700 Last EDR Contact: 09/13/2011

Next Scheduled EDR Contact: 11/28/2011 Data Release Frequency: Quarterly

KINGS COUNTY:

**CUPA Facility List** 

A listing of sites included in the county?s Certified Unified Program Agency database. California?s Secretary for Environmental Protection established the unified hazardous materials and hazardous waste regulatory program as required by chapter 6.11 of the California Health and Safety Code. The Unified Program consolidates the administration, permits, inspections, and enforcement activities.

Date of Government Version: 06/09/2011 Date Data Arrived at EDR: 06/09/2011 Date Made Active in Reports: 07/08/2011

Number of Days to Update: 29

Source: Kings County Department of Public Health

Telephone: 559-584-1411 Last EDR Contact: 09/26/2011

Next Scheduled EDR Contact: 12/12/2011 Data Release Frequency: Varies

LOS ANGELES COUNTY:

San Gabriel Valley Areas of Concern

San Gabriel Valley areas where VOC contamination is at or above the MCL as designated by region 9 EPA office.

Date of Government Version: 03/30/2009 Date Data Arrived at EDR: 03/31/2009 Date Made Active in Reports: 10/23/2009

Number of Days to Update: 206

Source: EPA Region 9 Telephone: 415-972-3178 Last EDR Contact: 09/26/2011

Next Scheduled EDR Contact: 01/09/2012
Data Release Frequency: No Update Planned

HMS: Street Number List

Industrial Waste and Underground Storage Tank Sites.

Date of Government Version: 07/28/2011 Date Data Arrived at EDR: 09/13/2011 Date Made Active in Reports: 10/07/2011

Number of Days to Update: 24

Source: Department of Public Works

Telephone: 626-458-3517 Last EDR Contact: 10/17/2011

Next Scheduled EDR Contact: 01/30/2012 Data Release Frequency: Semi-Annually

List of Solid Waste Facilities

Solid Waste Facilities in Los Angeles County.

Date of Government Version: 07/25/2011 Date Data Arrived at EDR: 07/27/2011 Date Made Active in Reports: 08/11/2011

Number of Days to Update: 15

Source: La County Department of Public Works

Telephone: 818-458-5185 Last EDR Contact: 10/25/2011

Next Scheduled EDR Contact: 11/07/2011 Data Release Frequency: Varies

## City of Los Angeles Landfills

Landfills owned and maintained by the City of Los Angeles.

Date of Government Version: 03/05/2009 Date Data Arrived at EDR: 03/10/2009 Date Made Active in Reports: 04/08/2009

Number of Days to Update: 29

Source: Engineering & Construction Division

Telephone: 213-473-7869 Last EDR Contact: 08/23/2011

Next Scheduled EDR Contact: 12/05/2011 Data Release Frequency: Varies

## Site Mitigation List

Industrial sites that have had some sort of spill or complaint.

Date of Government Version: 02/09/2011 Date Data Arrived at EDR: 02/09/2011 Date Made Active in Reports: 03/04/2011

Number of Days to Update: 23

Source: Community Health Services

Telephone: 323-890-7806 Last EDR Contact: 10/24/2011

Next Scheduled EDR Contact: 02/06/2012 Data Release Frequency: Annually

## City of El Segundo Underground Storage Tank

Underground storage tank sites located in El Segundo city.

Date of Government Version: 02/03/2011 Date Data Arrived at EDR: 02/08/2011 Date Made Active in Reports: 03/03/2011

Number of Days to Update: 23

Source: City of El Segundo Fire Department

Telephone: 310-524-2236 Last EDR Contact: 10/24/2011

Next Scheduled EDR Contact: 02/06/2012 Data Release Frequency: Semi-Annually

#### City of Long Beach Underground Storage Tank

Underground storage tank sites located in the city of Long Beach.

Date of Government Version: 03/28/2003 Date Data Arrived at EDR: 10/23/2003 Date Made Active in Reports: 11/26/2003

Number of Days to Update: 34

Source: City of Long Beach Fire Department

Telephone: 562-570-2563 Last EDR Contact: 05/02/2011

Next Scheduled EDR Contact: 11/14/2011 Data Release Frequency: Annually

## City of Torrance Underground Storage Tank

Underground storage tank sites located in the city of Torrance.

Date of Government Version: 07/18/2011 Date Data Arrived at EDR: 07/21/2011 Date Made Active in Reports: 08/11/2011

Number of Days to Update: 21

Source: City of Torrance Fire Department

Telephone: 310-618-2973 Last EDR Contact: 10/17/2011

Next Scheduled EDR Contact: 01/30/2012 Data Release Frequency: Semi-Annually

## MADERA COUNTY:

## **CUPA Facility List**

A listing of sites included in the county?s Certified Unified Program Agency database. California?s Secretary for Environmental Protection established the unified hazardous materials and hazardous waste regulatory program as required by chapter 6.11 of the California Health and Safety Code. The Unified Program consolidates the administration, permits, inspections, and enforcement activities.

Date of Government Version: 09/13/2011 Date Data Arrived at EDR: 09/13/2011 Date Made Active in Reports: 10/04/2011

Number of Days to Update: 21

Source: Madera County Environmental Health

Telephone: 559-675-7823 Last EDR Contact: 09/12/2011

Next Scheduled EDR Contact: 12/12/2011 Data Release Frequency: Varies

## MARIN COUNTY:

Underground Storage Tank Sites

Currently permitted USTs in Marin County.

Date of Government Version: 07/15/2011 Date Data Arrived at EDR: 07/25/2011 Date Made Active in Reports: 08/11/2011

Number of Days to Update: 17

Source: Public Works Department Waste Management

Telephone: 415-499-6647 Last EDR Contact: 10/11/2011

Next Scheduled EDR Contact: 01/23/2012 Data Release Frequency: Semi-Annually

## MERCED COUNTY:

**CUPA Facility List** 

CUPA facility list.

Date of Government Version: 09/23/2011 Date Data Arrived at EDR: 09/23/2011 Date Made Active in Reports: 10/24/2011

Number of Days to Update: 31

Source: Merced County Environmental Health

Telephone: 209-381-1094 Last EDR Contact: 09/12/2011

Next Scheduled EDR Contact: 12/12/2011 Data Release Frequency: Varies

## MONTEREY COUNTY:

**CUPA Facility Listing** 

CUPA Program listing from the Environmental Health Division.

Date of Government Version: 09/19/2011 Date Data Arrived at EDR: 09/20/2011 Date Made Active in Reports: 10/24/2011

Number of Days to Update: 34

Source: Monterey County Health Department

Telephone: 831-796-1297 Last EDR Contact: 08/31/2011

Next Scheduled EDR Contact: 12/12/2011 Data Release Frequency: Varies

#### NAPA COUNTY:

Sites With Reported Contamination

A listing of leaking underground storage tank sites located in Napa county.

Date of Government Version: 07/09/2008 Date Data Arrived at EDR: 07/09/2008 Date Made Active in Reports: 07/31/2008

Number of Days to Update: 22

Source: Napa County Department of Environmental Management

Telephone: 707-253-4269 Last EDR Contact: 09/06/2011

Next Scheduled EDR Contact: 12/19/2011 Data Release Frequency: No Update Planned

Closed and Operating Underground Storage Tank Sites
Underground storage tank sites located in Napa county.

Date of Government Version: 01/15/2008 Date Data Arrived at EDR: 01/16/2008 Date Made Active in Reports: 02/08/2008

Number of Days to Update: 23

Source: Napa County Department of Environmental Management

Telephone: 707-253-4269 Last EDR Contact: 09/06/2011

Next Scheduled EDR Contact: 12/19/2011 Data Release Frequency: No Update Planned

## **NEVADA COUNTY:**

**CUPA Facility List** 

CUPA facility list.

Date of Government Version: 08/22/2011 Date Data Arrived at EDR: 08/23/2011 Date Made Active in Reports: 09/19/2011

Number of Days to Update: 27

Source: Community Development Agency

Telephone: 530-265-1467 Last EDR Contact: 08/22/2011

Next Scheduled EDR Contact: 11/21/2011 Data Release Frequency: Varies

#### **ORANGE COUNTY:**

List of Industrial Site Cleanups

Petroleum and non-petroleum spills.

Date of Government Version: 08/01/2011 Date Data Arrived at EDR: 08/23/2011 Date Made Active in Reports: 09/19/2011

Number of Days to Update: 27

Source: Health Care Agency Telephone: 714-834-3446 Last EDR Contact: 08/17/2011

Next Scheduled EDR Contact: 11/28/2011 Data Release Frequency: Annually

List of Underground Storage Tank Cleanups

Orange County Underground Storage Tank Cleanups (LUST).

Date of Government Version: 08/02/2011 Date Data Arrived at EDR: 08/23/2011 Date Made Active in Reports: 10/03/2011

Number of Days to Update: 41

Source: Health Care Agency Telephone: 714-834-3446 Last EDR Contact: 08/17/2011

Next Scheduled EDR Contact: 11/28/2011 Data Release Frequency: Quarterly

List of Underground Storage Tank Facilities

Orange County Underground Storage Tank Facilities (UST).

Date of Government Version: 08/01/2011 Date Data Arrived at EDR: 08/23/2011 Date Made Active in Reports: 09/16/2011

Number of Days to Update: 24

Source: Health Care Agency Telephone: 714-834-3446 Last EDR Contact: 08/17/2011

Next Scheduled EDR Contact: 11/28/2011 Data Release Frequency: Quarterly

## PLACER COUNTY:

Master List of Facilities

List includes aboveground tanks, underground tanks and cleanup sites.

Date of Government Version: 09/12/2011 Date Data Arrived at EDR: 09/13/2011 Date Made Active in Reports: 10/18/2011

Number of Days to Update: 35

Source: Placer County Health and Human Services

Telephone: 530-889-7312 Last EDR Contact: 09/12/2011

Next Scheduled EDR Contact: 12/26/2011 Data Release Frequency: Semi-Annually

## RIVERSIDE COUNTY:

Listing of Underground Tank Cleanup Sites

Riverside County Underground Storage Tank Cleanup Sites (LUST).

Date of Government Version: 07/14/2011 Date Data Arrived at EDR: 07/22/2011 Date Made Active in Reports: 08/11/2011

Number of Days to Update: 20

Source: Department of Environmental Health

Telephone: 951-358-5055 Last EDR Contact: 09/26/2011

Next Scheduled EDR Contact: 01/09/2012 Data Release Frequency: Quarterly

Underground Storage Tank Tank List

Underground storage tank sites located in Riverside county.

Date of Government Version: 07/20/2011 Date Data Arrived at EDR: 07/22/2011 Date Made Active in Reports: 08/11/2011

Number of Days to Update: 20

Source: Department of Environmental Health

Telephone: 951-358-5055 Last EDR Contact: 09/26/2011

Next Scheduled EDR Contact: 01/26/2012 Data Release Frequency: Quarterly

#### SACRAMENTO COUNTY:

Toxic Site Clean-Up List

List of sites where unauthorized releases of potentially hazardous materials have occurred.

Date of Government Version: 05/02/2011 Date Data Arrived at EDR: 07/19/2011 Date Made Active in Reports: 08/11/2011

Number of Days to Update: 23

Source: Sacramento County Environmental Management

Telephone: 916-875-8406 Last EDR Contact: 10/07/2011

Next Scheduled EDR Contact: 01/23/2012 Data Release Frequency: Quarterly

Master Hazardous Materials Facility List

Any business that has hazardous materials on site - hazardous material storage sites, underground storage tanks, waste generators.

Date of Government Version: 05/02/2011 Date Data Arrived at EDR: 07/19/2011 Date Made Active in Reports: 08/11/2011

Number of Days to Update: 23

Source: Sacramento County Environmental Management

Telephone: 916-875-8406 Last EDR Contact: 10/07/2011

Next Scheduled EDR Contact: 01/23/2012 Data Release Frequency: Quarterly

#### SAN BERNARDINO COUNTY:

Hazardous Material Permits

This listing includes underground storage tanks, medical waste handlers/generators, hazardous materials handlers, hazardous waste generators, and waste oil generators/handlers.

Date of Government Version: 08/26/2011 Date Data Arrived at EDR: 08/31/2011 Date Made Active in Reports: 09/19/2011

Number of Days to Update: 19

Source: San Bernardino County Fire Department Hazardous Materials Division

Telephone: 909-387-3041 Last EDR Contact: 08/15/2011

Next Scheduled EDR Contact: 11/28/2011 Data Release Frequency: Quarterly

#### SAN DIEGO COUNTY:

Hazardous Materials Management Division Database

The database includes: HE58 - This report contains the business name, site address, business phone number, establishment 'H' permit number, type of permit, and the business status. HE17 - In addition to providing the same information provided in the HE58 listing, HE17 provides inspection dates, violations received by the establishment, hazardous waste generated, the quantity, method of storage, treatment/disposal of waste and the hauler, and information on underground storage tanks. Unauthorized Release List - Includes a summary of environmental contamination cases in San Diego County (underground tank cases, non-tank cases, groundwater contamination, and soil contamination are included.)

Date of Government Version: 09/09/2010 Date Data Arrived at EDR: 09/15/2010 Date Made Active in Reports: 09/29/2010

Number of Days to Update: 14

Source: Hazardous Materials Management Division

Telephone: 619-338-2268 Last EDR Contact: 09/16/2011

Next Scheduled EDR Contact: 12/26/2011 Data Release Frequency: Quarterly

Solid Waste Facilities

San Diego County Solid Waste Facilities.

Date of Government Version: 10/01/2010 Date Data Arrived at EDR: 11/16/2010 Date Made Active in Reports: 01/25/2011

Number of Days to Update: 70

Source: Department of Health Services

Telephone: 619-338-2209 Last EDR Contact: 08/01/2011

Next Scheduled EDR Contact: 11/14/2011 Data Release Frequency: Varies

**Environmental Case Listing** 

The listing contains all underground tank release cases and projects pertaining to properties contaminated with hazardous substances that are actively under review by the Site Assessment and Mitigation Program.

Date of Government Version: 03/23/2010 Date Data Arrived at EDR: 06/15/2010 Date Made Active in Reports: 07/09/2010

Number of Days to Update: 24

Source: San Diego County Department of Environmental Health

Telephone: 619-338-2371 Last EDR Contact: 09/12/2011

Next Scheduled EDR Contact: 12/26/2011 Data Release Frequency: No Update Planned

SAN FRANCISCO COUNTY:

**Local Oversite Facilities** 

A listing of leaking underground storage tank sites located in San Francisco county.

Date of Government Version: 09/19/2008 Date Data Arrived at EDR: 09/19/2008 Date Made Active in Reports: 09/29/2008

Number of Days to Update: 10

Source: Department Of Public Health San Francisco County

Telephone: 415-252-3920 Last EDR Contact: 08/15/2011

Next Scheduled EDR Contact: 11/28/2011 Data Release Frequency: Quarterly

**Underground Storage Tank Information** 

Underground storage tank sites located in San Francisco county.

Date of Government Version: 11/29/2010 Date Data Arrived at EDR: 03/10/2011 Date Made Active in Reports: 03/15/2011

Number of Days to Update: 5

Source: Department of Public Health Telephone: 415-252-3920

Last EDR Contact: 08/15/2011

Next Scheduled EDR Contact: 11/28/2011 Data Release Frequency: Quarterly

SAN JOAQUIN COUNTY:

San Joaquin Co. UST

A listing of underground storage tank locations in San Joaquin county.

Date of Government Version: 09/27/2011 Date Data Arrived at EDR: 09/28/2011 Date Made Active in Reports: 10/19/2011

Number of Days to Update: 21

Source: Environmental Health Department

Telephone: N/A

Last EDR Contact: 09/26/2011

Next Scheduled EDR Contact: 01/09/2012 Data Release Frequency: Semi-Annually

SAN LUIS OBISPO COUNTY:

**CUPA Facility List** 

Cupa Facility List.

Date of Government Version: 09/12/2011 Date Data Arrived at EDR: 09/13/2011 Date Made Active in Reports: 10/07/2011

Number of Days to Update: 24

Source: San Luis Obispo County Public Health Department

Telephone: 805-781-5596 Last EDR Contact: 09/12/2011

Next Scheduled EDR Contact: 12/12/2011 Data Release Frequency: Varies

SAN MATEO COUNTY:

#### **Business Inventory**

List includes Hazardous Materials Business Plan, hazardous waste generators, and underground storage tanks.

Date of Government Version: 07/13/2011 Date Data Arrived at EDR: 07/15/2011 Date Made Active in Reports: 08/11/2011

Number of Days to Update: 27

Source: San Mateo County Environmental Health Services Division

Telephone: 650-363-1921 Last EDR Contact: 09/19/2011

Next Scheduled EDR Contact: 01/12/2012 Data Release Frequency: Annually

#### Fuel Leak List

A listing of leaking underground storage tank sites located in San Mateo county.

Date of Government Version: 09/20/2011 Date Data Arrived at EDR: 09/22/2011 Date Made Active in Reports: 10/24/2011

Number of Days to Update: 32

Source: San Mateo County Environmental Health Services Division

Telephone: 650-363-1921 Last EDR Contact: 09/19/2011

Next Scheduled EDR Contact: 01/02/2012 Data Release Frequency: Semi-Annually

## SANTA BARBARA COUNTY:

#### **CUPA Facility Listing**

CUPA Program Listing from the Environmental Health Services division.

Date of Government Version: 09/08/2011 Date Data Arrived at EDR: 09/09/2011 Date Made Active in Reports: 10/07/2011

Number of Days to Update: 28

Source: Santa Barbara County Public Health Department

Telephone: 805-686-8167 Last EDR Contact: 08/31/2011

Next Scheduled EDR Contact: 12/12/2011 Data Release Frequency: Varies

## SANTA CLARA COUNTY:

#### HIST LUST - Fuel Leak Site Activity Report

A listing of open and closed leaking underground storage tanks. This listing is no longer updated by the county. Leaking underground storage tanks are now handled by the Department of Environmental Health.

Date of Government Version: 03/29/2005 Date Data Arrived at EDR: 03/30/2005 Date Made Active in Reports: 04/21/2005

Number of Days to Update: 22

Source: Santa Clara Valley Water District

Telephone: 408-265-2600 Last EDR Contact: 03/23/2009

Next Scheduled EDR Contact: 06/22/2009 Data Release Frequency: No Update Planned

## LOP Listing

A listing of leaking underground storage tanks located in Santa Clara county.

Date of Government Version: 09/06/2011 Date Data Arrived at EDR: 09/13/2011 Date Made Active in Reports: 10/10/2011

Number of Days to Update: 27

Source: Department of Environmental Health

Telephone: 408-918-3417 Last EDR Contact: 09/06/2011

Next Scheduled EDR Contact: 12/19/2011 Data Release Frequency: Annually

## Hazardous Material Facilities

Hazardous material facilities, including underground storage tank sites.

Date of Government Version: 09/01/2011 Date Data Arrived at EDR: 09/01/2011 Date Made Active in Reports: 10/03/2011

Number of Days to Update: 32

Source: City of San Jose Fire Department Telephone: 408-535-7694

Last EDR Contact: 08/31/2011

Next Scheduled EDR Contact: 11/28/2011 Data Release Frequency: Annually

## SANTA CRUZ COUNTY:

**CUPA Facility List** 

CUPA facility listing.

Date of Government Version: 08/31/2011 Date Data Arrived at EDR: 08/31/2011 Date Made Active in Reports: 09/09/2011

Number of Days to Update: 9

Source: Santa Cruz County Environmental Health

Telephone: 831-464-2761 Last EDR Contact: 08/31/2011

Next Scheduled EDR Contact: 12/12/2011 Data Release Frequency: Varies

SHASTA COUNTY:

**CUPA Facility List** 

Cupa Facility List.

Date of Government Version: 08/31/2011 Date Data Arrived at EDR: 08/31/2011 Date Made Active in Reports: 09/19/2011

Number of Days to Update: 19

Source: Shasta County Department of Resource Management

Telephone: 530-225-5789 Last EDR Contact: 08/31/2011

Next Scheduled EDR Contact: 12/12/2011 Data Release Frequency: Varies

SOLANO COUNTY:

Leaking Underground Storage Tanks

A listing of leaking underground storage tank sites located in Solano county.

Date of Government Version: 09/20/2011 Date Data Arrived at EDR: 09/28/2011 Date Made Active in Reports: 10/25/2011

Number of Days to Update: 27

Source: Solano County Department of Environmental Management

Telephone: 707-784-6770 Last EDR Contact: 09/19/2011

Next Scheduled EDR Contact: 01/02/2012 Data Release Frequency: Quarterly

**Underground Storage Tanks** 

Underground storage tank sites located in Solano county.

Date of Government Version: 09/20/2011 Date Data Arrived at EDR: 09/28/2011 Date Made Active in Reports: 10/19/2011

Number of Days to Update: 21

Source: Solano County Department of Environmental Management

Telephone: 707-784-6770 Last EDR Contact: 09/19/2011

Next Scheduled EDR Contact: 01/02/2012 Data Release Frequency: Quarterly

SONOMA COUNTY:

Leaking Underground Storage Tank Sites

A listing of leaking underground storage tank sites located in Sonoma county.

Date of Government Version: 04/05/2011 Date Data Arrived at EDR: 04/06/2011 Date Made Active in Reports: 05/12/2011

Number of Days to Update: 36

Source: Department of Health Services

Telephone: 707-565-6565 Last EDR Contact: 10/03/2011

Next Scheduled EDR Contact: 01/16/2012 Data Release Frequency: Quarterly

SUTTER COUNTY:

**Underground Storage Tanks** 

Underground storage tank sites located in Sutter county.

Date of Government Version: 09/12/2011 Date Data Arrived at EDR: 09/13/2011 Date Made Active in Reports: 10/19/2011

Number of Days to Update: 36

Source: Sutter County Department of Agriculture

Telephone: 530-822-7500 Last EDR Contact: 09/12/2011

Next Scheduled EDR Contact: 12/26/2011 Data Release Frequency: Semi-Annually

## **VENTURA COUNTY:**

Business Plan, Hazardous Waste Producers, and Operating Underground Tanks

The BWT list indicates by site address whether the Environmental Health Division has Business Plan (B), Waste Producer (W), and/or Underground Tank (T) information.

Date of Government Version: 07/26/2011 Date Data Arrived at EDR: 08/26/2011 Date Made Active in Reports: 09/19/2011

Number of Days to Update: 24

Source: Ventura County Environmental Health Division

Telephone: 805-654-2813 Last EDR Contact: 08/23/2011

Next Scheduled EDR Contact: 12/05/2011 Data Release Frequency: Quarterly

Inventory of Illegal Abandoned and Inactive Sites

Ventura County Inventory of Closed, Illegal Abandoned, and Inactive Sites.

Date of Government Version: 09/14/2011 Date Data Arrived at EDR: 09/15/2011 Date Made Active in Reports: 10/24/2011

Number of Days to Update: 39

Source: Environmental Health Division

Telephone: 805-654-2813 Last EDR Contact: 10/11/2011

Next Scheduled EDR Contact: 01/23/2012 Data Release Frequency: Annually

Listing of Underground Tank Cleanup Sites

Ventura County Underground Storage Tank Cleanup Sites (LUST).

Date of Government Version: 05/29/2008 Date Data Arrived at EDR: 06/24/2008 Date Made Active in Reports: 07/31/2008

Number of Days to Update: 37

Source: Environmental Health Division

Telephone: 805-654-2813 Last EDR Contact: 08/23/2011

Next Scheduled EDR Contact: 12/05/2011 Data Release Frequency: Quarterly

Medical Waste Program List

To protect public health and safety and the environment from potential exposure to disease causing agents, the Environmental Health Division Medical Waste Program regulates the generation, handling, storage, treatment and disposal of medical waste throughout the County.

Date of Government Version: 07/26/2011 Date Data Arrived at EDR: 08/08/2011 Date Made Active in Reports: 09/09/2011

Number of Days to Update: 32

Source: Ventura County Resource Management Agency

Telephone: 805-654-2813 Last EDR Contact: 08/01/2011

Next Scheduled EDR Contact: 11/14/2011 Data Release Frequency: Quarterly

Underground Tank Closed Sites List

Ventura County Operating Underground Storage Tank Sites (UST)/Underground Tank Closed Sites List.

Date of Government Version: 08/30/2011 Date Data Arrived at EDR: 09/20/2011 Date Made Active in Reports: 10/19/2011

Number of Days to Update: 29

Source: Environmental Health Division

Telephone: 805-654-2813 Last EDR Contact: 09/20/2011

Next Scheduled EDR Contact: 01/02/2012 Data Release Frequency: Quarterly

YOLO COUNTY:

Underground Storage Tank Comprehensive Facility Report
Underground storage tank sites located in Yolo county.

Date of Government Version: 08/15/2011 Date Data Arrived at EDR: 08/23/2011 Date Made Active in Reports: 09/16/2011

Number of Days to Update: 24

Source: Yolo County Department of Health

Telephone: 530-666-8646 Last EDR Contact: 10/11/2011

Next Scheduled EDR Contact: 01/09/2012 Data Release Frequency: Annually

#### YUBA COUNTY:

**CUPA Facility List** 

CUPA facility listing for Yuba County.

Date of Government Version: 08/23/2011 Date Data Arrived at EDR: 08/26/2011 Date Made Active in Reports: 09/19/2011

Number of Days to Update: 24

Source: Yuba County Environmental Health Department

Telephone: 530-749-7523 Last EDR Contact: 08/08/2011

Next Scheduled EDR Contact: 11/21/2011 Data Release Frequency: Varies

## OTHER DATABASE(S)

Depending on the geographic area covered by this report, the data provided in these specialty databases may or may not be complete. For example, the existence of wetlands information data in a specific report does not mean that all wetlands in the area covered by the report are included. Moreover, the absence of any reported wetlands information does not necessarily mean that wetlands do not exist in the area covered by the report.

CT MANIFEST: Hazardous Waste Manifest Data

Facility and manifest data. Manifest is a document that lists and tracks hazardous waste from the generator through transporters to a tsd facility.

Date of Government Version: 12/31/2007 Date Data Arrived at EDR: 08/26/2009 Date Made Active in Reports: 09/11/2009

Number of Days to Update: 16

Source: Department of Environmental Protection

Telephone: 860-424-3375 Last EDR Contact: 10/28/2011

Next Scheduled EDR Contact: 12/05/2011 Data Release Frequency: Annually

NJ MANIFEST: Manifest Information

Hazardous waste manifest information.

Date of Government Version: 12/31/2010 Date Data Arrived at EDR: 07/20/2011 Date Made Active in Reports: 08/11/2011

Number of Days to Update: 22

Source: Department of Environmental Protection

Telephone: N/A

Last EDR Contact: 10/18/2011

Next Scheduled EDR Contact: 01/30/2012 Data Release Frequency: Annually

NY MANIFEST: Facility and Manifest Data

Manifest is a document that lists and tracks hazardous waste from the generator through transporters to a TSD facility.

Date of Government Version: 08/01/2011 Date Data Arrived at EDR: 08/09/2011 Date Made Active in Reports: 09/16/2011

Number of Days to Update: 38

Source: Department of Environmental Conservation

Telephone: 518-402-8651 Last EDR Contact: 08/09/2011

Next Scheduled EDR Contact: 11/21/2011 Data Release Frequency: Annually

PA MANIFEST: Manifest Information

Hazardous waste manifest information.

Date of Government Version: 12/31/2008 Date Data Arrived at EDR: 12/01/2009 Date Made Active in Reports: 12/14/2009

Number of Days to Update: 13

Source: Department of Environmental Protection

Telephone: 717-783-8990 Last EDR Contact: 09/26/2011

Next Scheduled EDR Contact: 01/09/2012 Data Release Frequency: Annually

RI MANIFEST: Manifest information

Hazardous waste manifest information

Date of Government Version: 12/31/2010 Date Data Arrived at EDR: 06/24/2011 Date Made Active in Reports: 06/30/2011

Number of Days to Update: 6

Source: Department of Environmental Management

Telephone: 401-222-2797 Last EDR Contact: 08/31/2011

Next Scheduled EDR Contact: 12/12/2011 Data Release Frequency: Annually

WI MANIFEST: Manifest Information

Hazardous waste manifest information.

Date of Government Version: 12/31/2010 Date Data Arrived at EDR: 08/19/2011 Date Made Active in Reports: 09/15/2011

Number of Days to Update: 27

Source: Department of Natural Resources

Telephone: N/A

Last EDR Contact: 09/19/2011

Next Scheduled EDR Contact: 01/02/2012 Data Release Frequency: Annually

Oil/Gas Pipelines: This data was obtained by EDR from the USGS in 1994. It is referred to by USGS as GeoData Digital Line Graphs from 1:100,000-Scale Maps. It was extracted from the transportation category including some oil, but primarily gas pipelines.

Sensitive Receptors: There are individuals deemed sensitive receptors due to their fragile immune systems and special sensitivity to environmental discharges. These sensitive receptors typically include the elderly, the sick, and children. While the location of all sensitive receptors cannot be determined, EDR indicates those buildings and facilities - schools, daycares, hospitals, medical centers, and nursing homes - where individuals who are sensitive receptors are likely to be located.

## AHA Hospitals:

Source: American Hospital Association, Inc.

Telephone: 312-280-5991

The database includes a listing of hospitals based on the American Hospital Association's annual survey of hospitals.

Medical Centers: Provider of Services Listing

Source: Centers for Medicare & Medicaid Services

Telephone: 410-786-3000

A listing of hospitals with Medicare provider number, produced by Centers of Medicare & Medicaid Services,

a federal agency within the U.S. Department of Health and Human Services.

**Nursing Homes** 

Source: National Institutes of Health

Telephone: 301-594-6248

Information on Medicare and Medicaid certified nursing homes in the United States.

Public Schools

Source: National Center for Education Statistics

Telephone: 202-502-7300

The National Center for Education Statistics' primary database on elementary

and secondary public education in the United States. It is a comprehensive, annual, national statistical database of all public elementary and secondary schools and school districts, which contains data that are

comparable across all states.

Private Schools

Source: National Center for Education Statistics

Telephone: 202-502-7300

The National Center for Education Statistics' primary database on private school locations in the United States.

Daycare Centers: Licensed Facilities Source: Department of Social Services

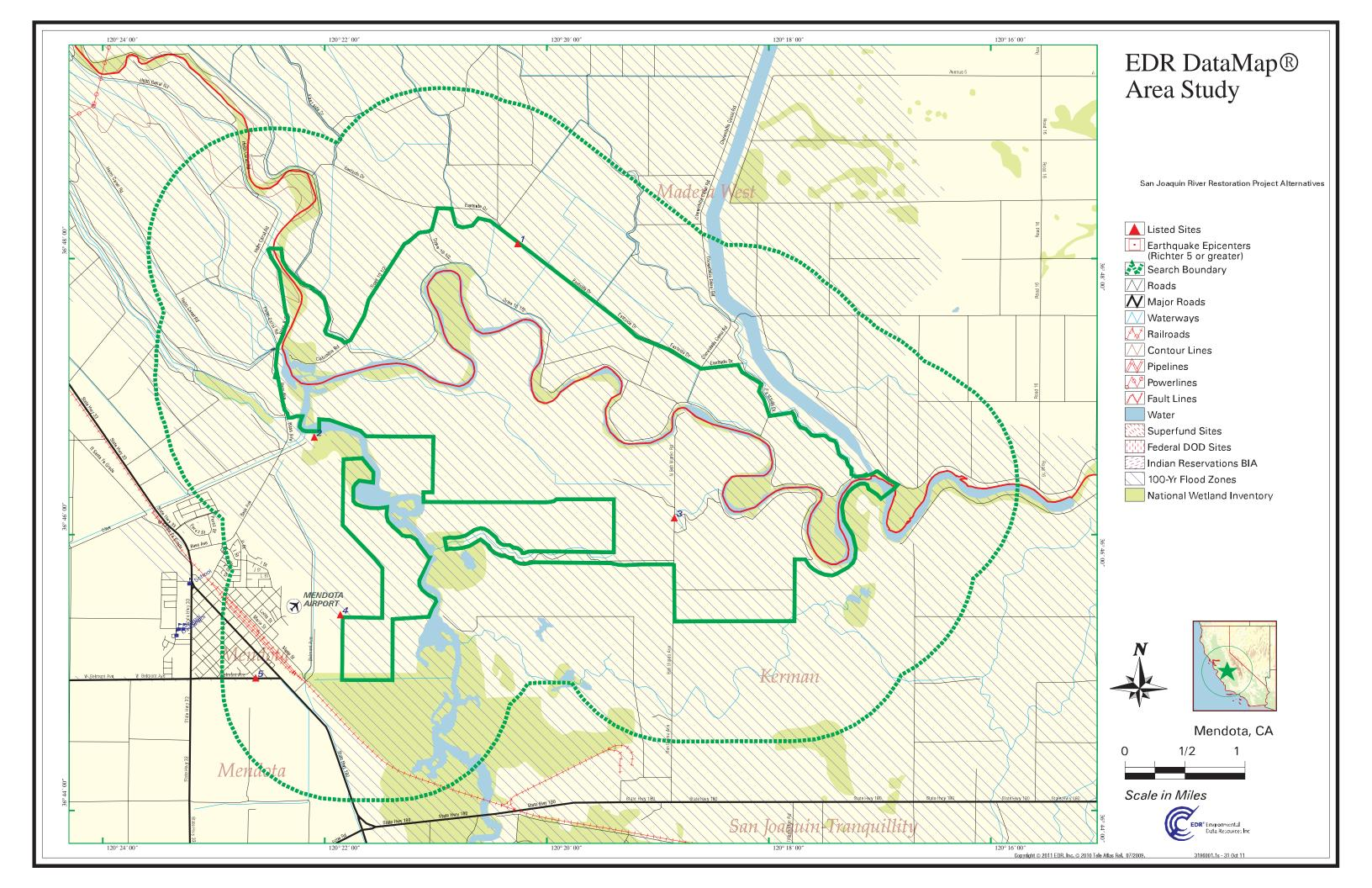
Telephone: 916-657-4041

Flood Zone Data: This data, available in select counties across the country, was obtained by EDR in 2003 & 2011 from the Federal Emergency Management Agency (FEMA). Data depicts 100-year and 500-year flood zones as defined by FEMA.

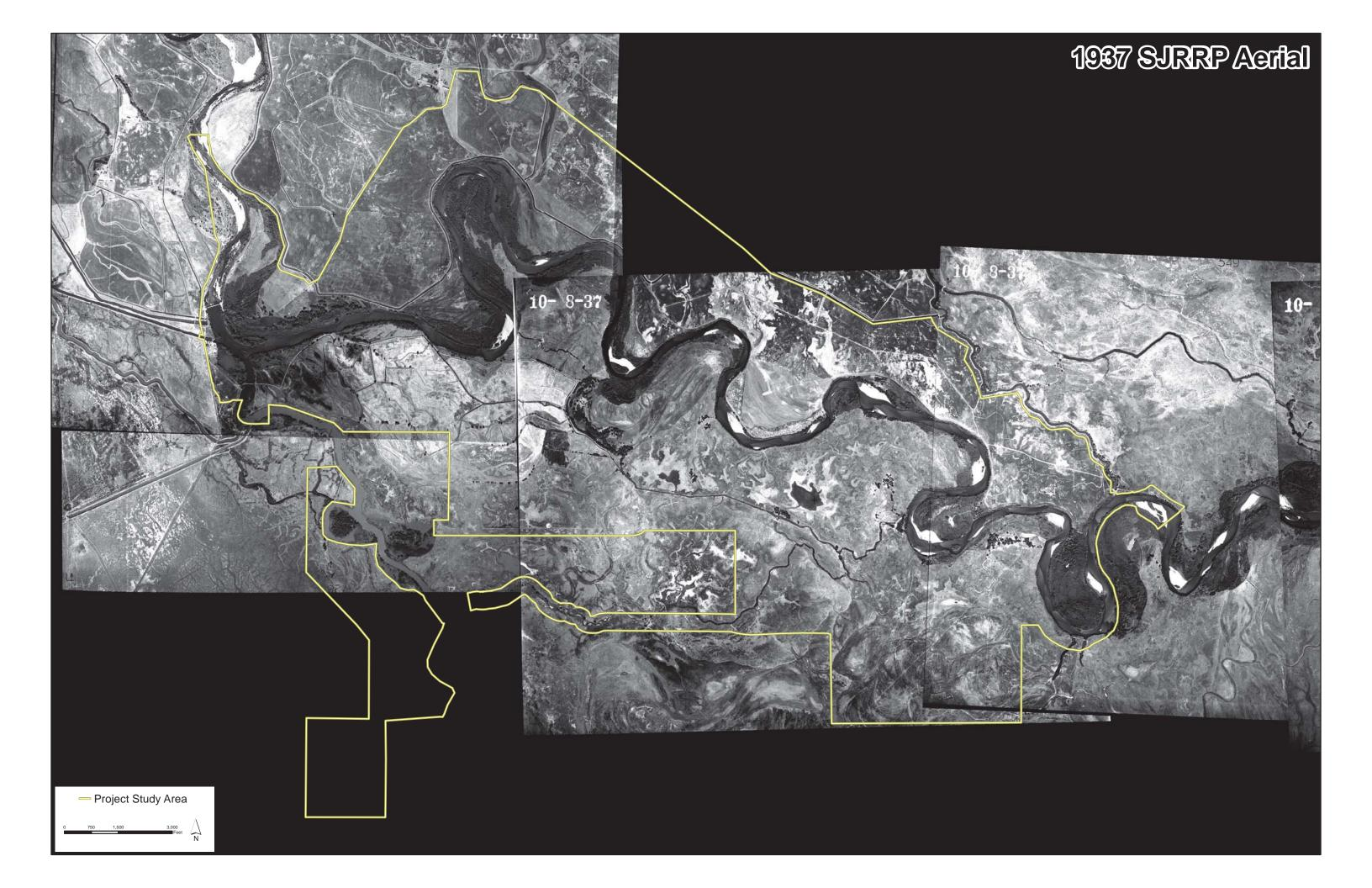
NWI: National Wetlands Inventory. This data, available in select counties across the country, was obtained by EDR in 2002 and 2005 from the U.S. Fish and Wildlife Service.


# STREET AND ADDRESS INFORMATION

© 2010 Tele Atlas North America, Inc. All rights reserved. This material is proprietary and the subject of copyright protection and other intellectual property rights owned by or licensed to Tele Atlas North America, Inc. The use of this material is subject to the terms of a license agreement. You will be held liable for any unauthorized copying or disclosure of this material.

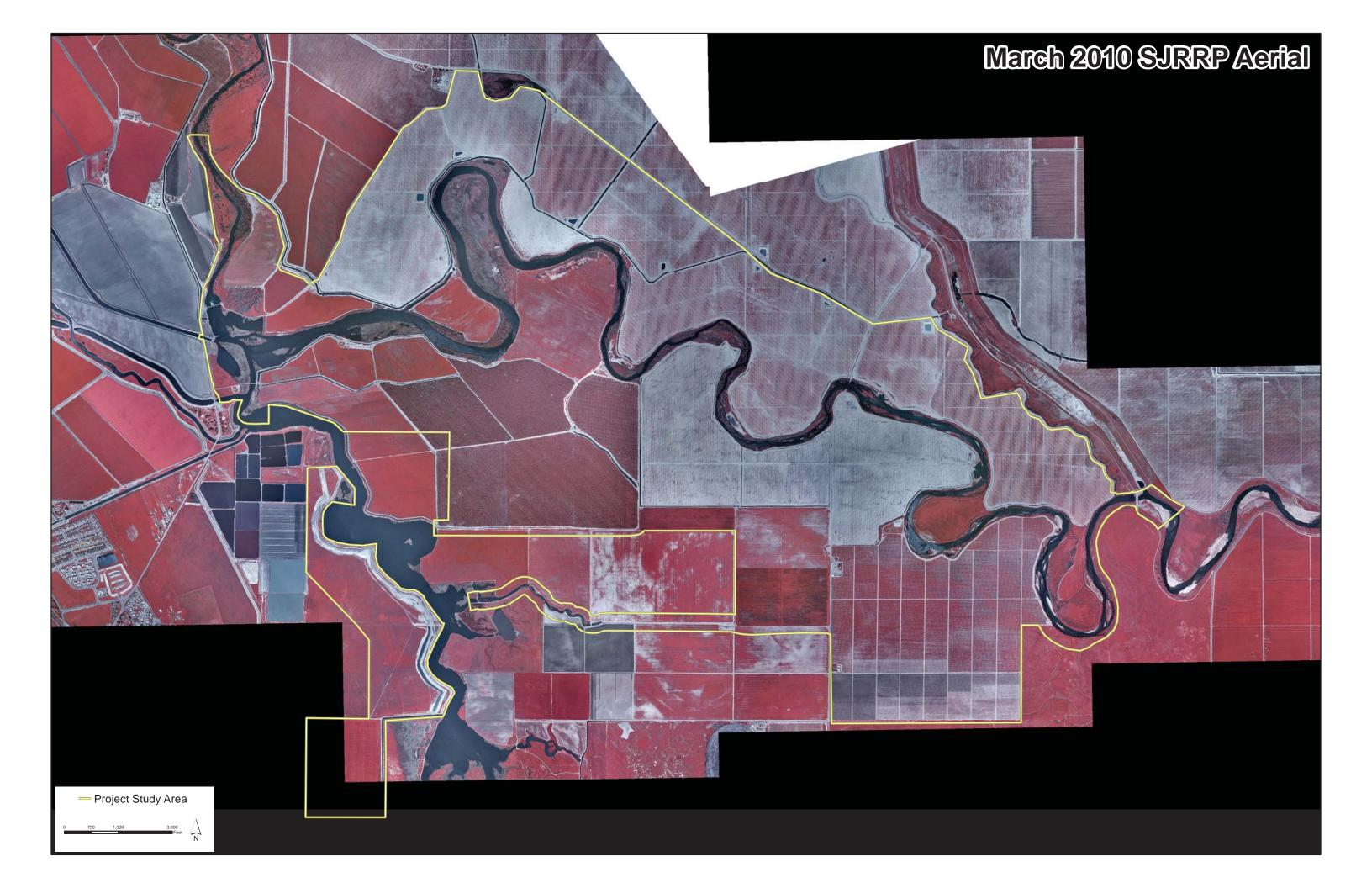


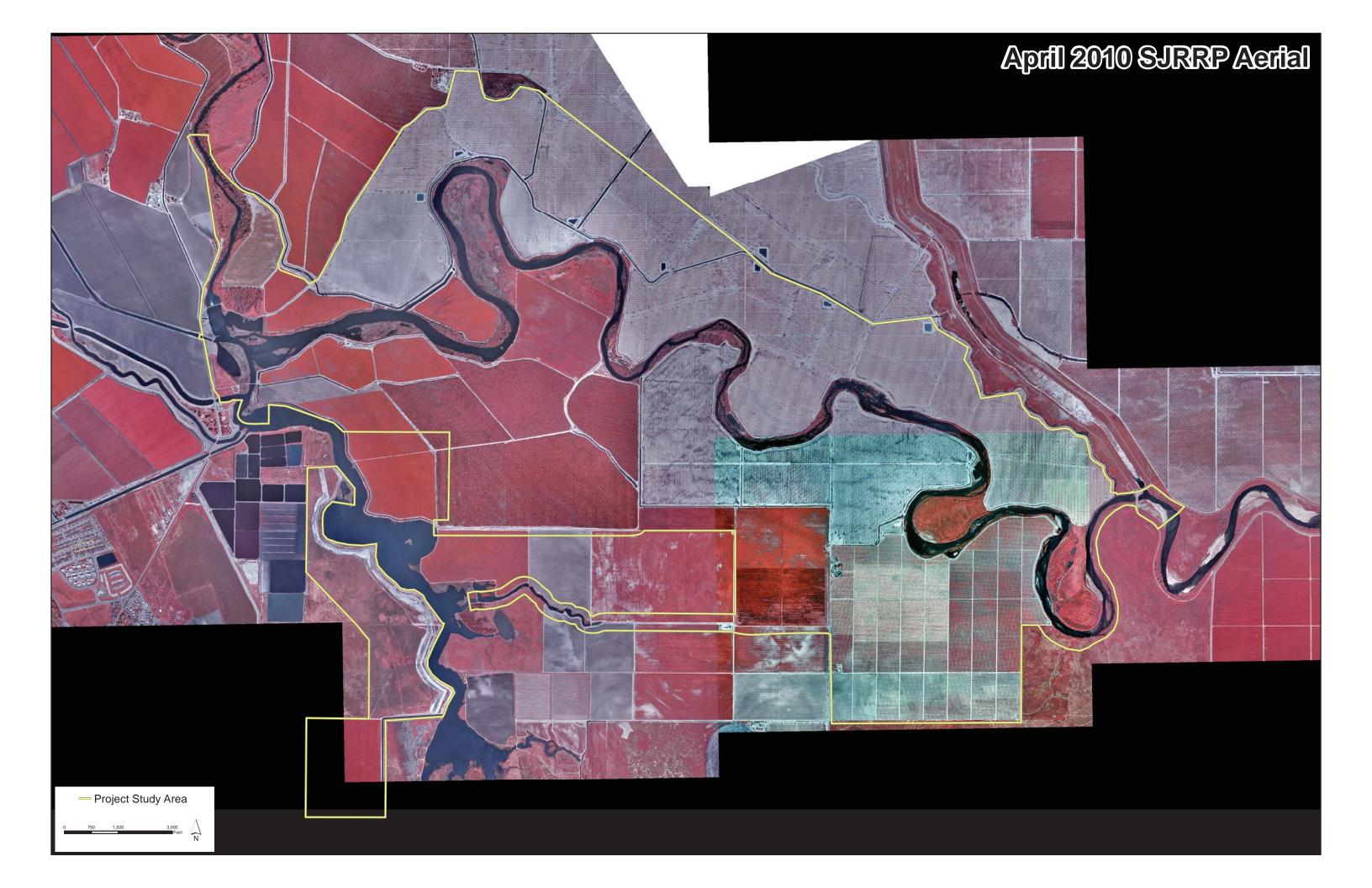
# Attachment B Historical Documentation

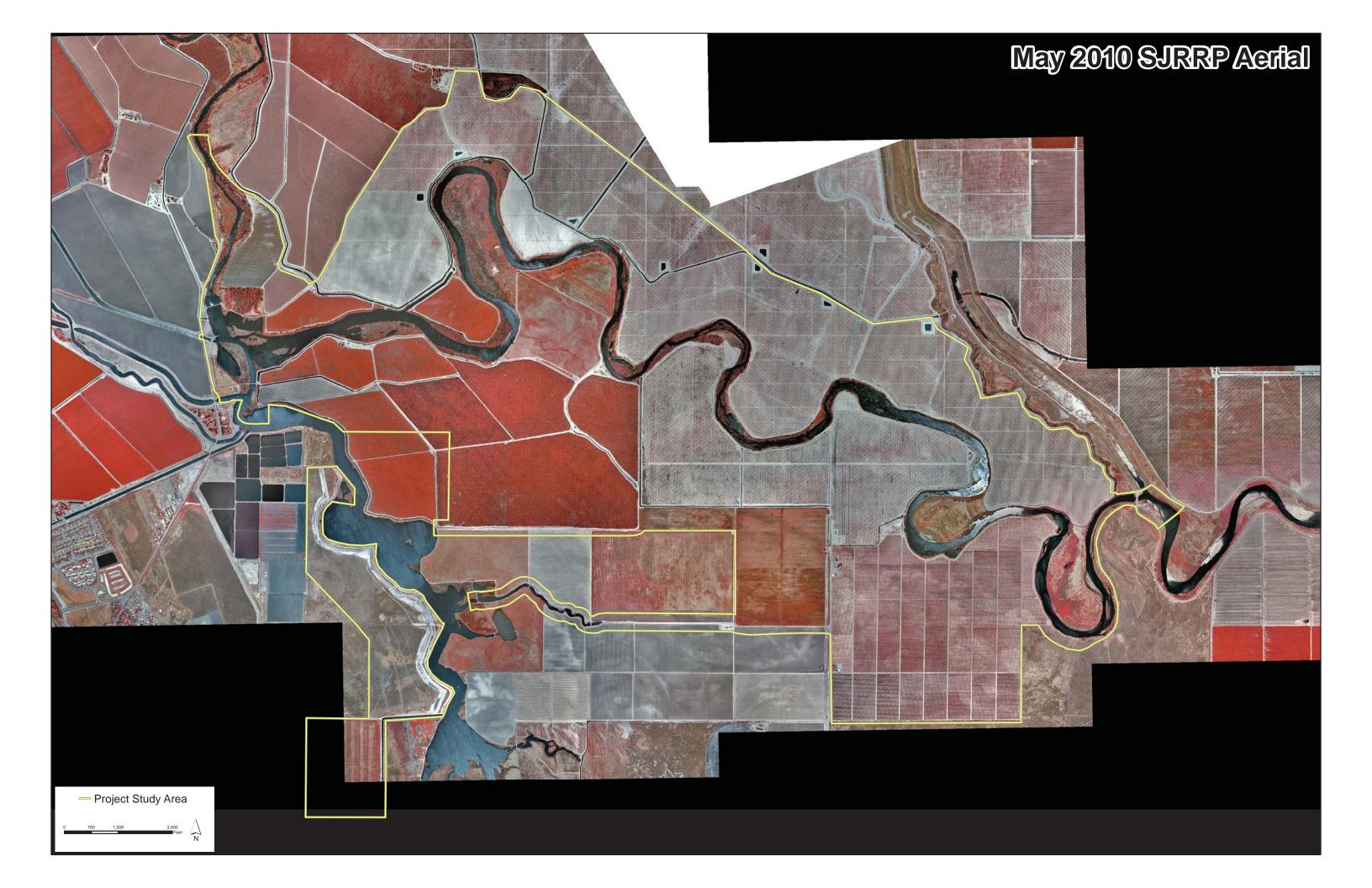


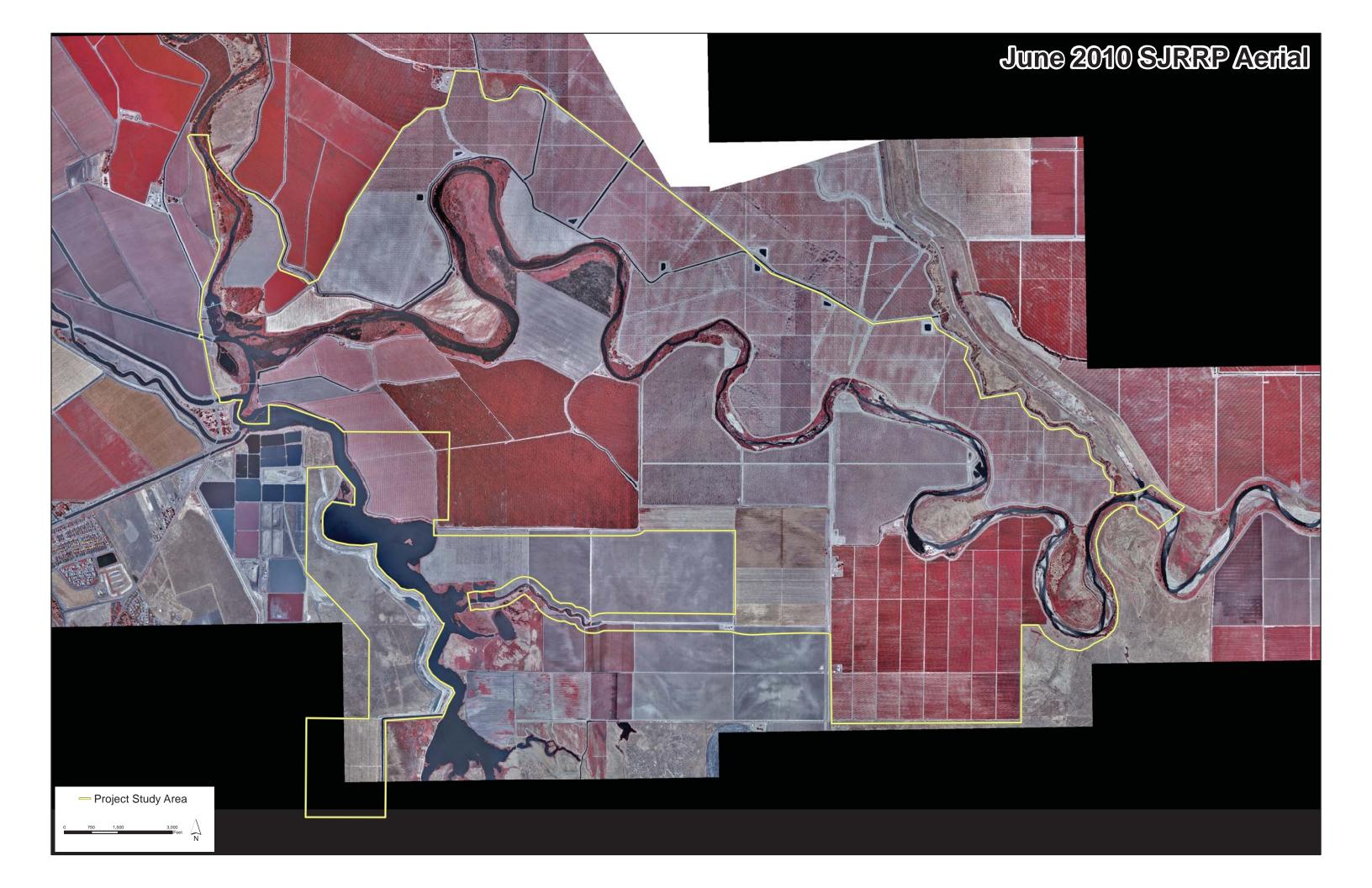












# San Joaquin River Restoration Project Alternatives

San Joaquin River Restoration Project Alternatives Mendota, CA 93640

Inquiry Number: 3196001.2

October 31, 2011

# **EDR Historical Topographic Map Report**



# **EDR Historical Topographic Map Report**

Environmental Data Resources, Inc.s (EDR) Historical Topographic Map Report is designed to assist professionals in evaluating potential liability on a target property resulting from past activities. EDRs Historical Topographic Map Report includes a search of a collection of public and private color historical topographic maps, dating back to the early 1900s.

**Thank you for your business.**Please contact EDR at 1-800-352-0050 with any questions or comments.

#### **Disclaimer - Copyright and Trademark Notice**

This Report contains certain information obtained from a variety of public and other sources reasonably available to Environmental Data Resources, Inc. It cannot be concluded from this Report that coverage information for the target and surrounding properties does not exist from other sources. NO WARRANTY EXPRESSED OR IMPLIED, IS MADE WHATSOEVER IN CONNECTION WITH THIS REPORT. ENVIRONMENTAL DATA RESOURCES, INC. SPECIFICALLY DISCLAIMS THE MAKING OF ANY SUCH WARRANTIES, INCLUDING WITHOUT LIMITATION, MERCHANTABILITY OR FITNESS FOR A PARTICULAR USE OR PURPOSE. ALL RISK IS ASSUMED BY THE USER. IN NO EVENT SHALL ENVIRONMENTAL DATA RESOURCES, INC. BE LIABLE TO ANYONE, WHETHER ARISING OUT OF ERRORS OR OMISSIONS, NEGLIGENCE, ACCIDENT OR ANY OTHER CAUSE, FOR ANY LOSS OF DAMAGE, INCLUDING, WITHOUT LIMITATION, SPECIAL, INCIDENTAL, CONSEQUENTIAL, OR EXEMPLARY DAMAGES. ANY LIABILITY ON THE PART OF ENVIRONMENTAL DATA RESOURCES, INC. IS STRICTLY LIMITED TO A REFUND OF THE AMOUNT PAID FOR THIS REPORT. Purchaser accepts this Report AS IS. Any analyses, estimates, ratings, environmental risk levels or risk codes provided in this Report are provided for illustrative purposes only, and are not intended to provide, nor should they be interpreted as providing any facts regarding, or prediction or forecast of, any environmental risk for any property. Only a Phase I Environmental Site Assessment performed by an environmental professional can provide information regarding the environmental risk for any property. Additionally, the information provided in this Report is not to be construed as legal advice.

Copyright 2011 by Environmental Data Resources, Inc. All rights reserved. Reproduction in any media or format, in whole or in part, of any report or map of Environmental Data Resources, Inc., or its affiliates, is prohibited without prior written permission.

EDR and its logos (including Sanborn and Sanborn Map) are trademarks of Environmental Data Resources, Inc. or its affiliates. All other trademarks used herein are the property of their respective owners.





TARGET QUAD

NAME: MENDOTA=MENDOTA

DAM

MAP YEAR: 1924

SERIES: 7.5 SCALE: 1:31680 SITE NAME: San Joaquin River Restoration

Project Alternatives

ADDRESS: San Joaquin River Restoration

Project Alternatives

Mendota, CA 93640 LAT/LONG: 36.7737 / -120.3304 CLIENT: URS Corporation CONTACT: Joe Morgan

INQUIRY#: 3196001.2 RESEARCH DATE: 10/31/2011





TARGET QUAD

NAME: MENDOTA=MENDOTA

DAM

MAP YEAR: 1924

SERIES: 7.5 SCALE: 1:31680 SITE NAME: San Joaquin River Restoration

Project Alternatives

ADDRESS: San Joaquin River Restoration

LAT/LONG:

Project Alternatives

Mendota, CA 93640 36.7737 / -120.3304





TARGET QUAD

NAME: MENDOTA=MENDOTA

DAM

MAP YEAR: 1924

SERIES: 7.5 SCALE: 1:31680 SITE NAME: San Joaquin River Restoration

Project Alternatives

ADDRESS: San Joaquin River Restoration

Project Alternatives

Mendota, CA 93640 36.7737 / -120.3304

LAT/LONG:





TARGET QUAD

NAME: MENDOTA=MENDOTA

DAM

MAP YEAR: 1924

SERIES: 7.5 SCALE: 1:31680 SITE NAME: San Joaquin River Restoration

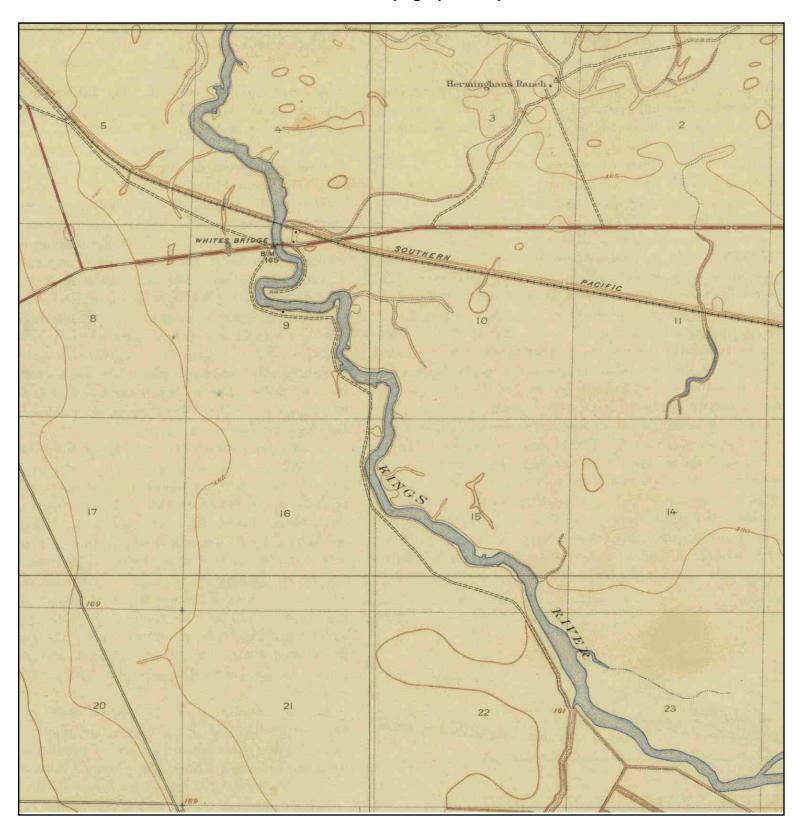
Project Alternatives

ADDRESS: San Joaquin River Restoration

LAT/LONG:

Project Alternatives

Mendota, CA 93640 36.7737 / -120.3304





TARGET QUAD

NAME: TRANQUILLITY

MAP YEAR: 1924

SERIES: 7.5 SCALE: 1:31680 SITE NAME: San Joaquin River Restoration

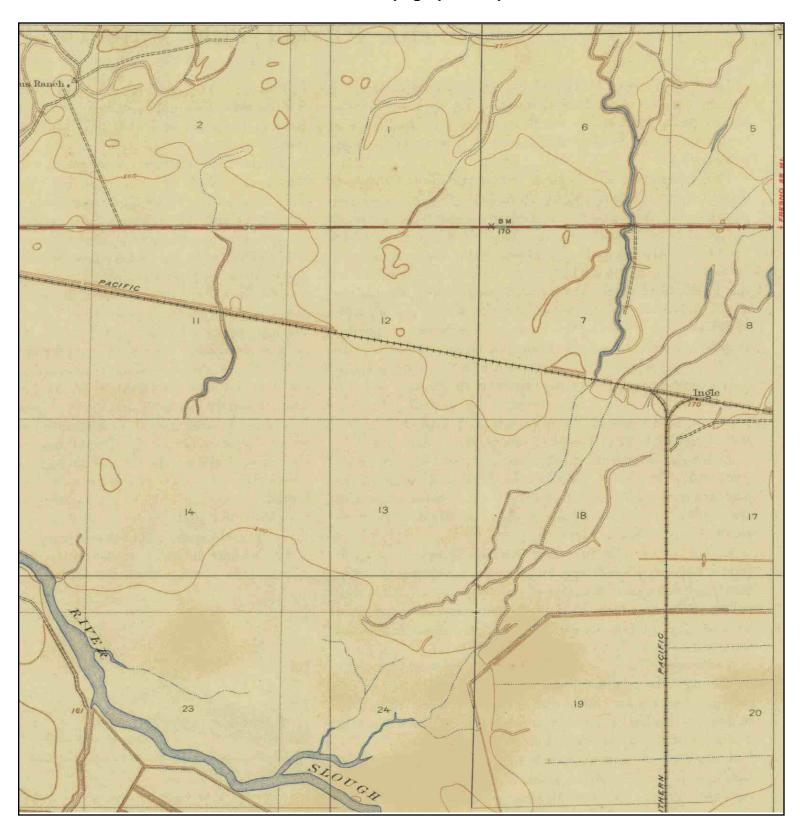
Project Alternatives

ADDRESS: San Joaquin River Restoration

LAT/LONG:

Project Alternatives

Mendota, CA 93640 36.7737 / -120.3304





TARGET QUAD

NAME: TRANQUILLITY

MAP YEAR: 1924

SERIES: 7.5 SCALE: 1:31680 SITE NAME: San Joaquin River Restoration

Project Alternatives

ADDRESS: San Joaquin River Restoration

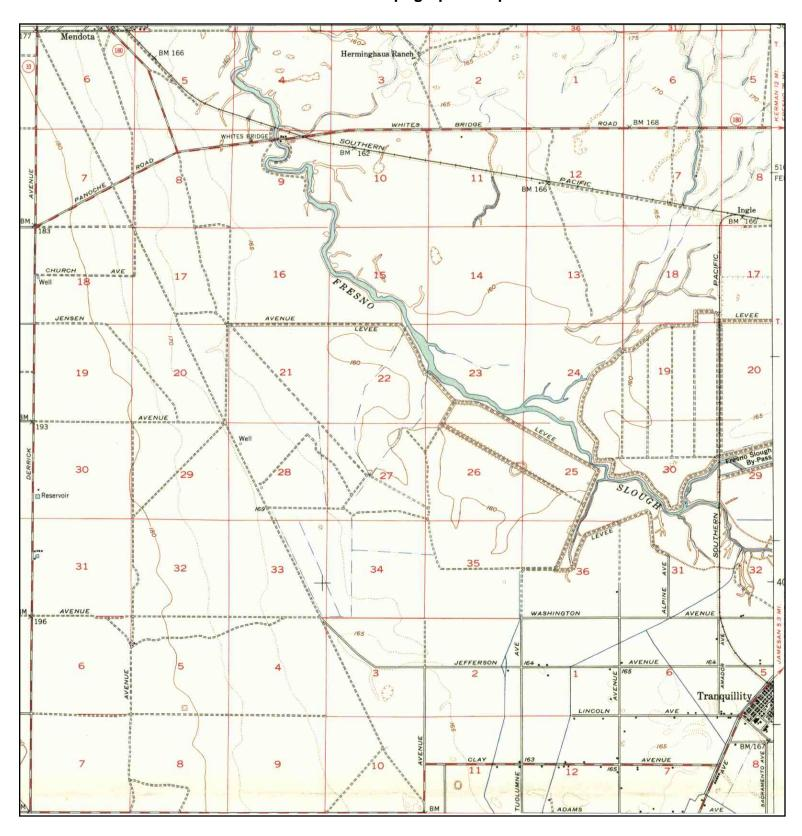
Project Alternatives

Mendota, CA 93640

LAT/LONG: 36.7737 / -120.3304

CLIENT: URS Corporation CONTACT: Joe Morgan

INQUIRY#: 3196001.2





**TARGET QUAD** 

NAME: **TRANQUILLITY** 

MAP YEAR: 1946

SERIES: 15 SCALE: 1:62500 SITE NAME: San Joaquin River Restoration

Project Alternatives

ADDRESS: San Joaquin River Restoration

Project Alternatives

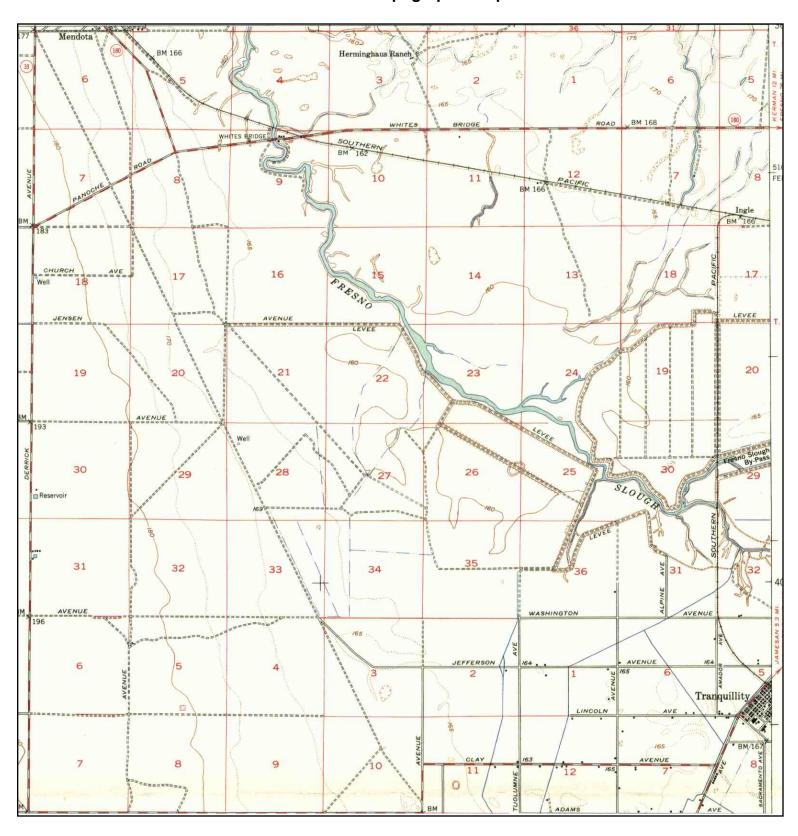
Mendota, CA 93640

36.7737 / -120.3304

LAT/LONG:

CLIENT: **URS** Corporation

CONTACT: Joe Morgan INQUIRY#: 3196001.2





TARGET QUAD

NAME: TRANQUILLITY

MAP YEAR: 1946

SERIES: 15

SCALE: 1:62500

SITE NAME: San Joaquin River Restoration

Project Alternatives

ADDRESS: San Joaquin River Restoration

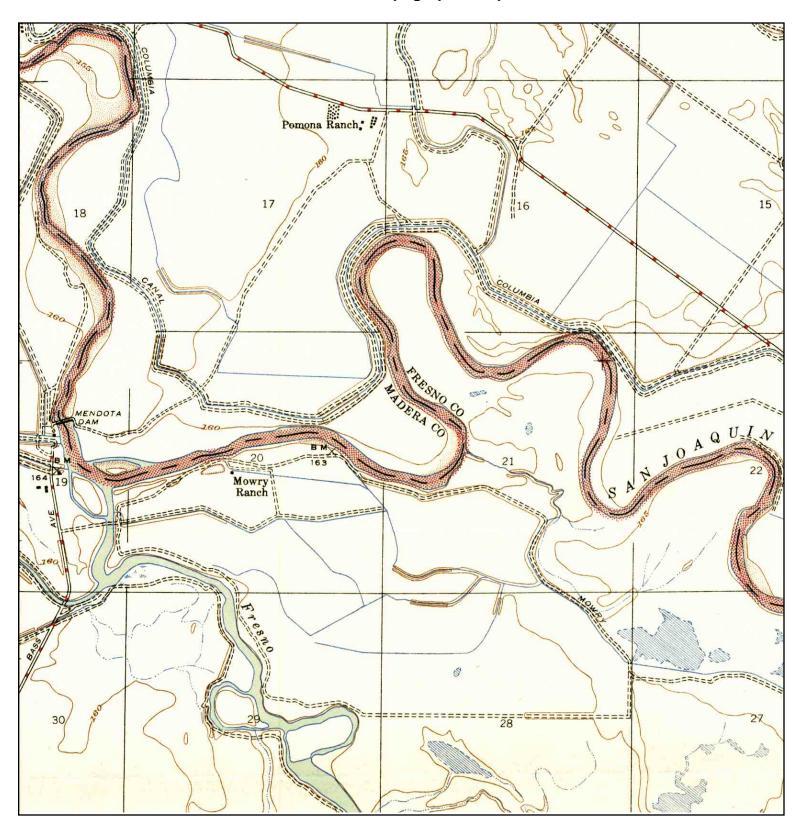
Project Alternatives

Mendota, CA 93640

LAT/LONG: 36.7737 / -120.3304

CLIENT: URS Corporation

CONTACT: Joe Morgan INQUIRY#: 3196001.2





TARGET QUAD

NAME: MENDOTA=MENDOTA

DAM

MAP YEAR: 1947

SERIES: 7.5 SCALE: 1:24000 SITE NAME: San Joaquin River Restoration

Project Alternatives

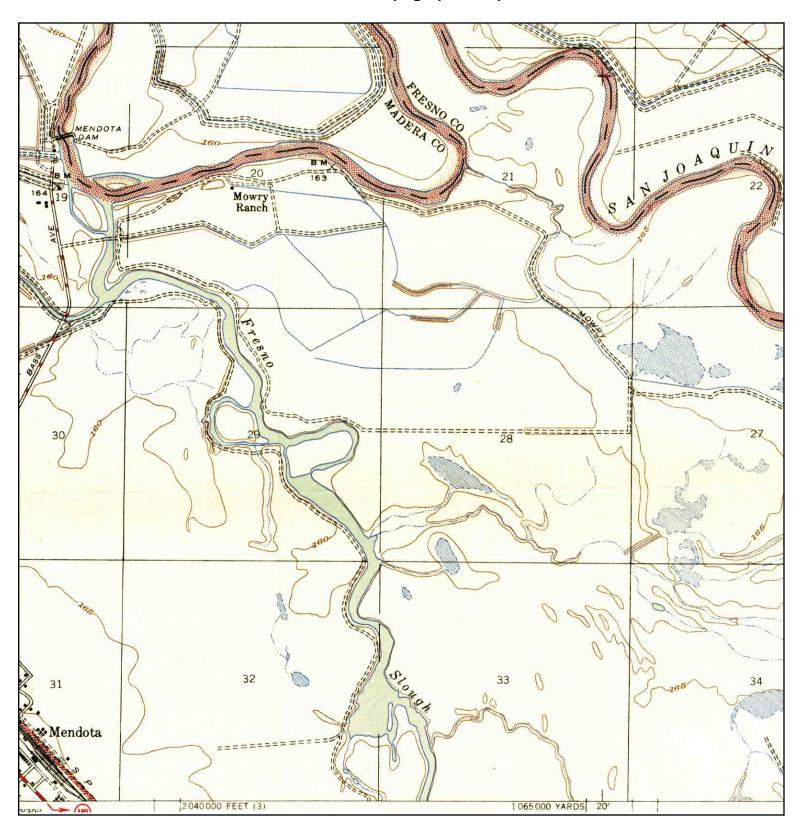
ADDRESS: San Joaquin River Restoration

LAT/LONG:

Project Alternatives

Mendota, CA 93640 36.7737 / -120.3304 CLIENT: URS Corporation

CONTACT: Joe Morgan INQUIRY#: 3196001.2 RESEARCH DATE: 10/31/2011





TARGET QUAD

NAME: MENDOTA=MENDOTA

DAM

MAP YEAR: 1947

SERIES: 7.5 SCALE: 1:24000 SITE NAME: San Joaquin River Restoration

Project Alternatives

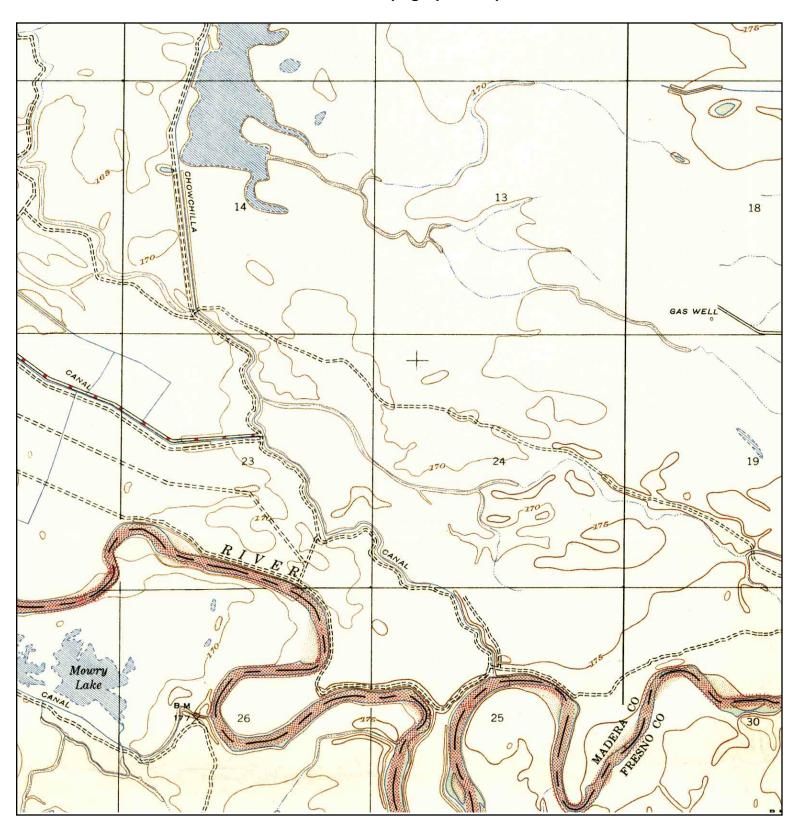
ADDRESS: San Joaquin River Restoration

LAT/LONG:

Project Alternatives

Mendota, CA 93640 36.7737 / -120.3304 CLIENT: URS Corporation CONTACT: Joe Morgan

INQUIRY#: 3196001.2 RESEARCH DATE: 10/31/2011





TARGET QUAD

NAME: MENDOTA=MENDOTA

DAM

MAP YEAR: 1947

SERIES: 7.5 SCALE: 1:24000 SITE NAME: San Joaquin River Restoration

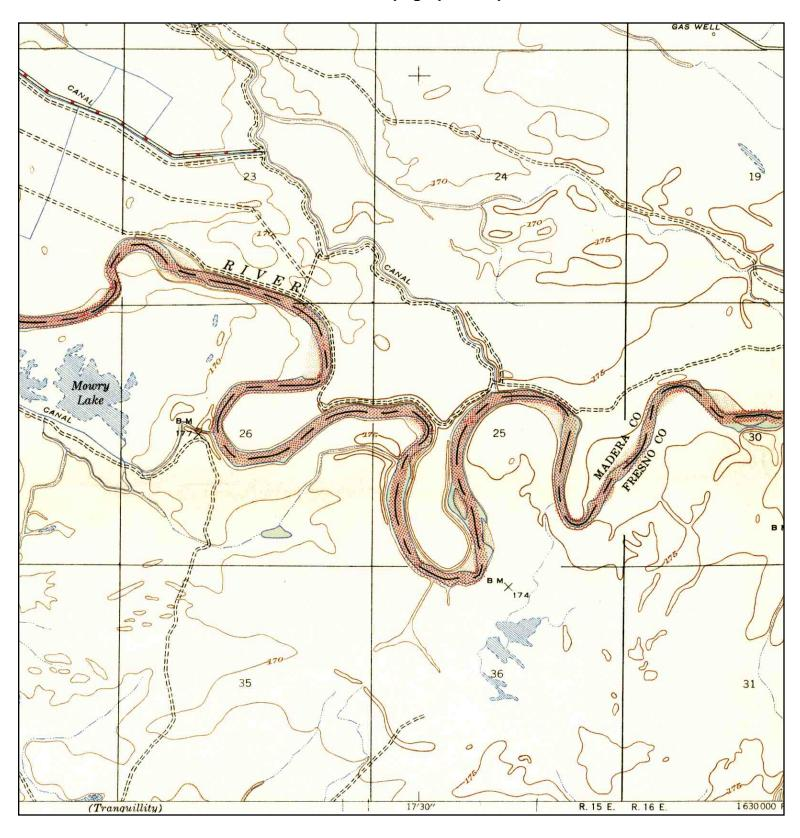
Project Alternatives

ADDRESS: San Joaquin River Restoration

LAT/LONG:

Project Alternatives

Mendota, CA 93640 36.7737 / -120.3304





**TARGET QUAD** 

NAME: MENDOTA=MENDOTA

DAM

MAP YEAR: 1947

SERIES: 7.5 SCALE: 1:24000 SITE NAME: San Joaquin River Restoration

Project Alternatives

ADDRESS: San Joaquin River Restoration

LAT/LONG:

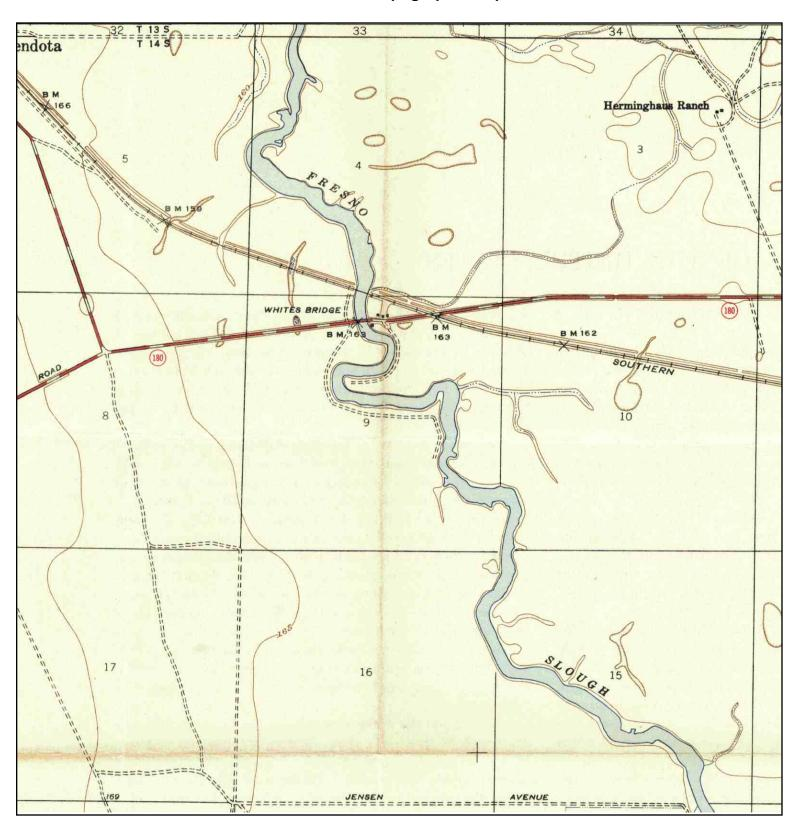
Project Alternatives

Mendota, CA 93640 36.7737 / -120.3304 CLIENT: URS Corporation CONTACT: Joe Morgan

RESEARCH DATE: 10/31/2011

3196001.2

INQUIRY#:





**TARGET QUAD** 

NAME: TRANQUILLITY

MAP YEAR: 1947

SERIES: 7.5 SCALE: 1:24000 SITE NAME: San Joaquin River Restoration

Project Alternatives

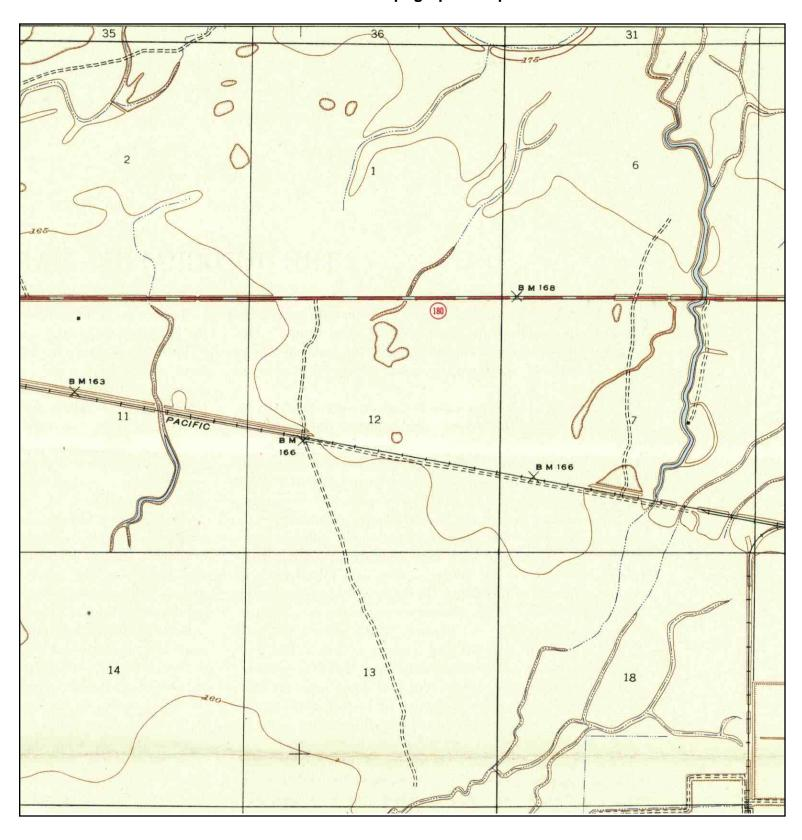
ADDRESS: San Joaquin River Restoration

LAT/LONG:

Project Alternatives

Mendota, CA 93640 36.7737 / -120.3304 CLIENT: URS Corporation

CONTACT: Joe Morgan INQUIRY#: 3196001.2





TARGET QUAD

NAME: TRANQUILLITY

MAP YEAR: 1947

SERIES: 7.5 SCALE: 1:24000 SITE NAME: San Joaquin River Restoration

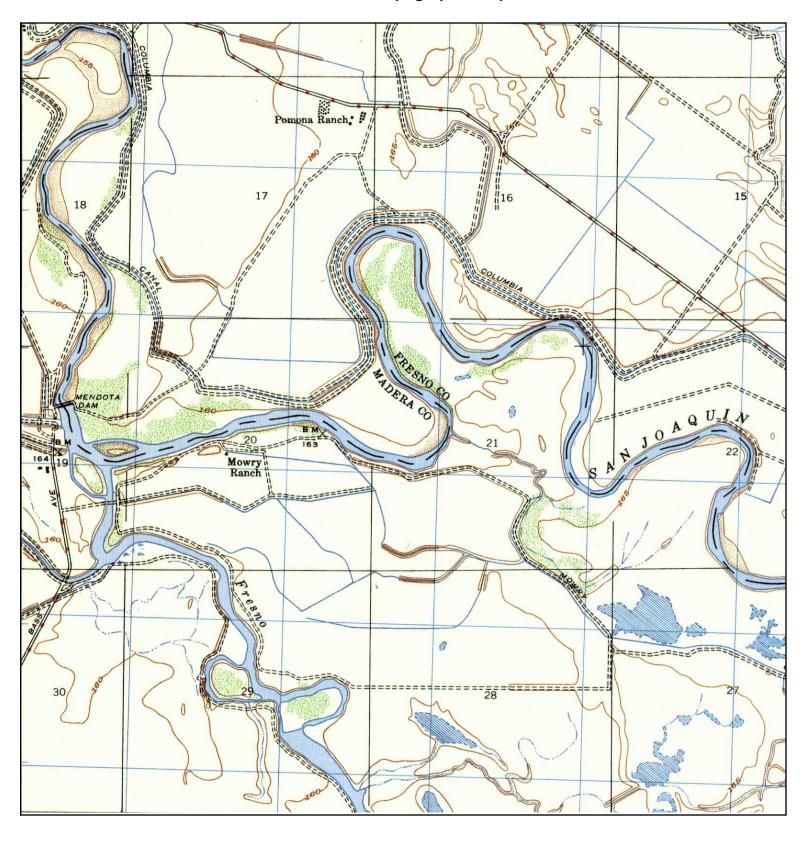
Project Alternatives

ADDRESS: San Joaquin River Restoration

LAT/LONG:

Project Alternatives

Mendota, CA 93640 36.7737 / -120.3304 CLIENT: URS Corporation
CONTACT: Joe Morgan
INQUIRY#: 3196001.2





TARGET QUAD

NAME: MENDOTA=MENDOTA

DAM

MAP YEAR: 1948

SERIES: 7.5 SCALE: 1:25000 SITE NAME: San Joaquin River Restoration

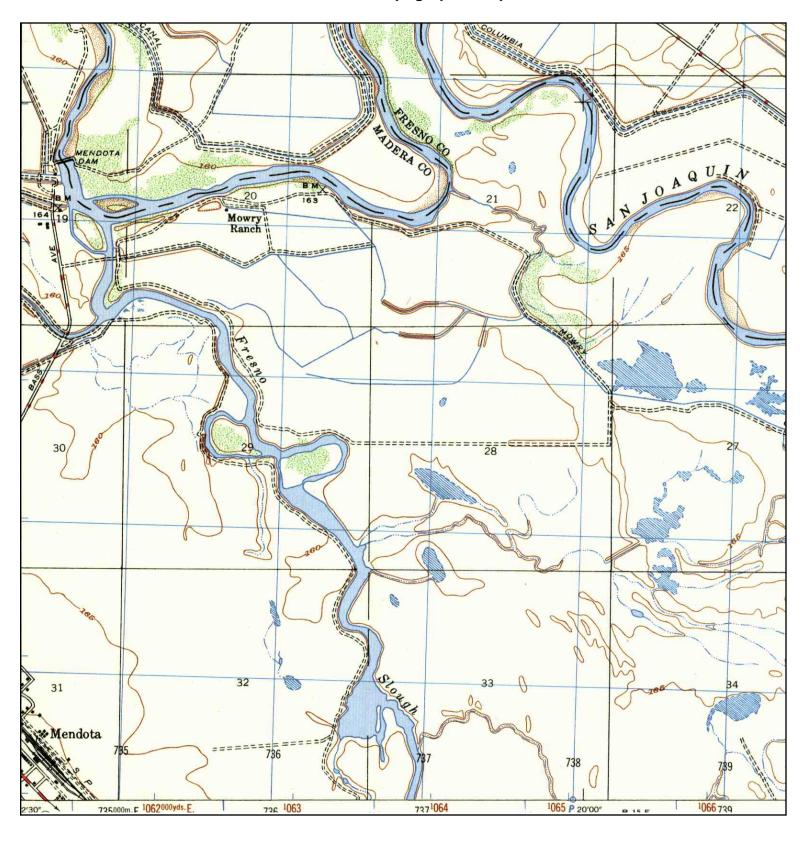
Project Alternatives

ADDRESS: San Joaquin River Restoration

LAT/LONG:

Project Alternatives

Mendota, CA 93640 36.7737 / -120.3304 CLIENT: URS Corporation CONTACT: Joe Morgan INQUIRY#: 3196001.2





TARGET QUAD

NAME: MENDOTA=MENDOTA

DAM

MAP YEAR: 1948

SERIES: 7.5 SCALE: 1:25000 SITE NAME: San Joaquin River Restoration

Project Alternatives

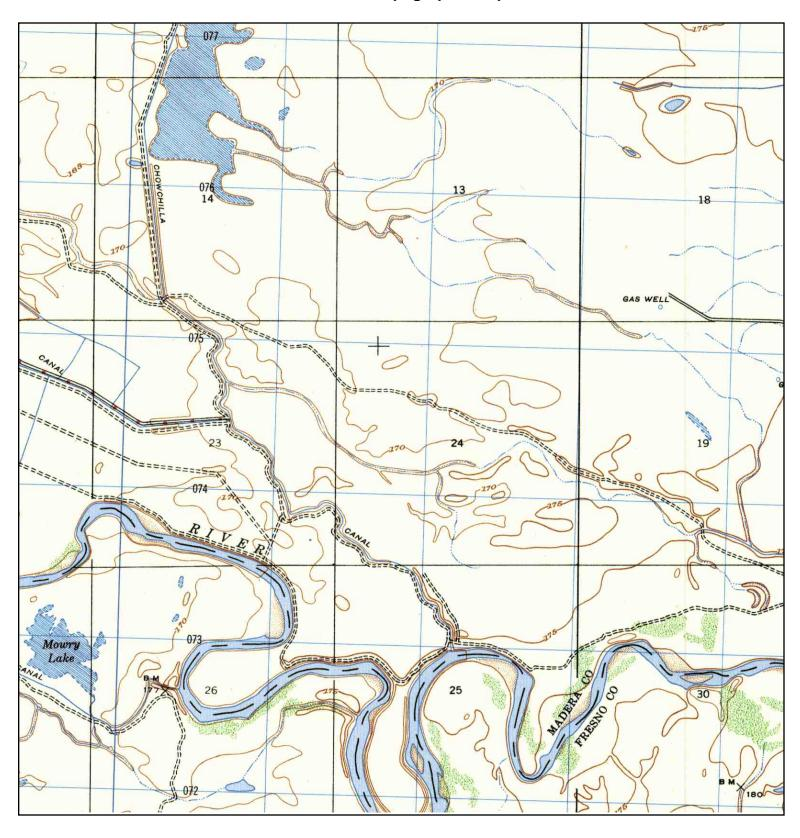
ADDRESS: San Joaquin River Restoration

LAT/LONG:

Project Alternatives

Mendota, CA 93640 36.7737 / -120.3304 CLIENT: URS Corporation

CONTACT: Joe Morgan INQUIRY#: 3196001.2 RESEARCH DATE: 10/31/2011





**TARGET QUAD** 

NAME: MENDOTA=MENDOTA

DAM

MAP YEAR: 1948

SERIES: 7.5 SCALE: 1:25000 SITE NAME: San Joaquin River Restoration

Project Alternatives

ADDRESS: San Joaquin River Restoration

LAT/LONG:

Project Alternatives

Mendota, CA 93640 36.7737 / -120.3304