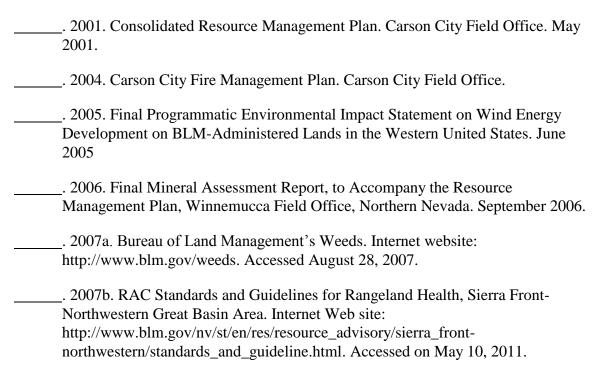
6. References

- ACHP (Advisory Council on Historic Preservation) 2005. The Relationship Between Executive Order 13007 Regarding Indian Sacred Sites and Section 106. Internet website: http://www.achp.gov/eo13007-106.html
- Asplund, Timothy R. 2000. "The Effects of Motorized Watercraft on Aquatic Ecosystems." University of Wisconsin-Madison, Water Chemistry Program; PBL-SS-948-00. March 17, 2000.
- Barker, C. E., T. D. Fouch, J. A. Grow, and J. A. Peterson. 1995. Western Great Basin Province (018). *In:* 1995 National Oil and Gas Assessment. Internet website: http://energy.cr.usgs.gov/oilgas/noga/index.htm. Accessed on September 14, 2007.
- Bengston, G. 2003. Northern Paiute and Western Shoshone Land Use in Northern Nevada: A Class 1 Ethnographic and Ethnohistoric Overview. Bureau of Land Management, Nevada, Cultural Resources Series 12.
- Boltz, Mike. 1992. "Factors influencing postfire sagebrush regeneration in south-central Idaho." *In:* Stephen B. Monsen and Stanley G. Kitchen, compilers. Proceedings-ecology and management of annual rangelands; May 18-22, 1992; Boise, Idaho. Gen. Tech. Rep. INT-GTR-313. Ogden, Utah: US Department of Agriculture, Forest Service, Intermountain Research Station: 281-290.
- BEA (Bureau of Economic Analysis). 2011a. CA25N Total full-time and part-time employment by NAICS industry. Internet website: http://www.bea.gov/regional/reis/action.cfm. Accessed on April 21, 2011.
- _____. 2011b. CA1-3 Personal income summary, per capita personal income. Internet website: http://www.bea.gov/regional/reis/drill.cfm. Accessed on April 22, 2011.
- BLS (Bureau of Labor Statistics). 2011. Local Area Unemployment Statistics, Not Seasonally Adjusted. Internet website: http://data.bls.gov/PDQ/servlet/SurveyOutputServlet. Accessed on April 21, 2011.
- BLM (Bureau of Land Management). 1974. Regional Environmental Analysis Record, Geothermal/Oil and Gas Leasing in the Fort-Churchill, Clan-Alpine Area, BLM Carson City Field Office.
- _____. 2000. Nevada Wilderness Study Area Notebook. Carson City Field Office. October 2000.



- BLM and USDOE (US Department of Interior, Bureau of Land Management and US Department of Energy, Energy Efficiency and Renewable Energy). 2003. Assessing the Potential for Renewable Energy on Public Lands. BLM and USDOE, Washington, DC. February 2003.
- BLM National Science and Technology Center. 2003. GIS data regarding water within the planning area.
- CDWR (California Department of Water Resources). 1991. Carson River Atlas.
- Campbell, R. B. 2002. "Newlands, old lands: Native American labor, agrarian ideology, and the progressive-era state in the making of the Newlands Reclamation Project, 1902-1926." *Pacific Historical Review* 71(2).
- CCP (Center for Collaborative Policy, California State). 2008. Lower Truckee River TMDL. Internet website: http://www.csus.edu/ccp/projects/recent.stm. Accessed on June 4, 2008.
- Churchill County. 2005. Churchill County Master Plan. Update.
- Churchill County The Update to the Final Churchill County Water Resource Plan (Churchill County 2007).???

Churchill County. 2010. Churchill County Master Plan. Update.???

- de Laureal, Jim. 2002. BLM Noxious Weeds Specialist, Carson City Field Office.

 Personal communication with Wendy Broadhead, Ecologist, Tetra Tech EM, Inc.

 December 16, 2002.
- Delorme. 2003. Nevada Atlas and Gazetteer. DeLorme Publishing.
- DOI and DWR (United States Department of the Interior and the State of California Department of Water Resources). 2008. Final Environmental Impact Statement/Environmental Impact Report, Truckee River Operating Agreement. Alpine, El Dorado, Nevada, Placer, and Sierra Counties, California. Carson City, Churchill, Douglas, Lyon, Pershing, Storey, and Washoe Counties, Nevada. Prepared by United States Department of the Interior: Bureau of Reclamation, Fish and Wildlife Service, Bureau of Indian Affairs, and the State of California Department of Water Resources.
- Durbin, B., M. Visher, and A. Coyner. 2005. Nevada Abandoned Mine Lands Report 2004. Commission on Mineral Resources, Division of Minerals, Carson City, Nevada. February 2005.
- Elston, R. G. 1986. "Prehistory of the Western Area." *In:* W. L. d'Azevedo (editor). "Great Basin," *Handbook of North American Indians*, Volume 11. Smithsonian Institution Press, Washington, DC.
- EPA (Environmental Protection Agency). 1998. *Illegal Dumping Prevention Guidebook*. EPA 905-B-97-001. March 1998.
 ______. 2007. NPL Site Narrative for Carson River Mercury Site. Internet website: http://www.epa.gov/superfund/sites/npl/nar1274.htm. Site last updated on September 19, 2007. Accessed on October 3, 2007.
 ______. 2008. Currently Designated Nonattainment Areas for All Criteria Pollutants. Internet website: http://www.epa.gov/air/oaqps/greenbk/ancl.html. June 2, 2008. Accessed on August 20, 2007.
 ______. 2012. Greenhouse Gas Emissions. Internet website: http://epa.gov/climatechange/ghgemissions/gases/ch4.html. August 31, 2012. Accessed on November 16, 2012.
 ______. 2013. Currently Designated Nonattainment Areas for All Criteria Pollutants.

Accessed on Sptember 3, 2013.

Internet website: http://www.epa.gov/air/oaqps/greenbk/ancl.html. July 31, 2013.

- Fowler, C. 1992. *In the Shadow of Fox Peak: An Ethnography of the Cattail-Eater Northern Paiute People of Stillwater Marsh*. US Fish and Wildlife Service, Stillwater National Wildlife Refuge, Cultural Resource Series, Number 5 (not seen). *In:* Far Western. 2004. D. Craig Young and Teresa Wriston. A Class III Inventory for the Salt Wells Geothermal Project, Churchill County, Nevada. Carson City Field Office BLM Report No. CR3-2212. Draft.
- Hann, W. J., and D. L. Bunnell. 2001. "Fire and land management planning and implementation across multiple scales." *International Journal of Wildland Fire*, 10:389-403.
- Hardesty, D. L., and L. Buhr. 2001. Evaluating the National Register Eligibility of Cultural Resources in the Newlands Project, Nevada. Prepared for the US Department of the Interior, Bureau of Reclamation, Mid-Pacific Region, Sacramento, California. University of Nevada, Reno.
- Hardy, C. C., K. M. Schmidt, J. M. Menakis, and N. R. Samson. 2001. "Spatial data for national fire planning and fuel management." *International Journal of Wildland Fire*, 10:353-372.
- Horton, G. A. 1995. "Truckee River Chronology. A Chronological History of the Truckee River and Related Water Issues." Nevada Water Basin Information and Chronology Series. State of Nevada, Department of Conservation and Natural Resources.
- Howard, J. L. 1999. *Artemisia tridentata* subsp. *wyomingensis. In:* Fire Effects Information System. US Department of Agriculture, Forest Service, Rocky Mountain Research Station, Fire Sciences Laboratory (Producer). Internet website: http://www.fs.fed.us/database/feis/. Accessed August 2007.
- IPCC (Intergovernmental Panel on Climate Change). 2007. Summary for Policymakers. In: Climate Change 2007: The Physical Science Basis. Contribution of Working Group I to the Fourth Assessment Report of the Intergovernmental Panel on Climate Change [Solomon, S., D. Qin, M. Manning, Z. Chen, M. Marquis, K.B. Averyt, M.Tignor and H.L. Miller (eds.)]. Cambridge University Press, Cambridge, United Kingdom and New York, NY, USA.
- King, Jerome 2011. An Overview of the Cultural Resources of Newlands Project Lands, Nevada. Prepared for the Bureau of Reclamation, Mid-Pacific Region. Prepared by Far Western Anthropological Research Group, Davis, California. September. 2011
- Lyon County. 2007. Lyon County Comprehensive Master Plan. Internet website: http://www.lyon-county.org/index.asp?nid=637. Accessed on June 10, 2008.

- NCES (National Center for Education Statistics). 2011. CCD public school data 2008-2009 school year. Internet website: http://nces.ed.gov/ccd/schoolsearch/. Accessed on April 21, 2011.
- NPS (National Park Service). 2005. The Race Across Utah. Internet website: http://www.nps.gov/gosp/history/race.html.
- ______. 2010. Research page, National Register of Historic Places Official Website. http://www.nps.gov/nr/, accessed August 2010.
- ______. .2013. New Fossil Preservation Law, website:
 http://nature.nps.gov/geology/nationalfossilday/prpa.cfm. Accessed on January 11,
 2013. NRHP (National Register of Historic Places) Program.
- NRCS (Natural Resources Conservation Service). 2006. US Department of Agriculture Handbook 29, Land Resource Regions and Major Land Resource Areas of the United States, the Caribbean, and the Pacific Basin.
- . 2007. Soil Data Mart. Internet website: http://soildatamart.nrcs.usda.gov/. Accessed on August 22, 2007.
- ______. 2008. Hydric Soils Technical Note 1. Proper Use of Hydric Soil Terminology. Internet website: http://soils.usda.gov/use/hydric/ntchs/tech_notes/note1.html. Website accessed on June 13, 2008.
- NatureServe. 2008. NatureServe Explorer: An online encyclopedia of life. Version 7.0. NatureServe, Arlington, Virginia. Internet website: http://www.natureserve.org/explorer. Accessed on May 27, 2008.
- Neel, L. A. 1999. Nevada Partners in Flight. Bird Conservation Plan. November 29, 1999. Internet website: http://www.blm.gov/wildlife/plan/pl-nv-10.pdf.
- Neugebauer, Pete. 2008. Bureau of Reclamation, Lahontan Basin Area Office. Personal correspondence with Holly Prohaska, Tetra Tech Senior Planner. June 25, 2008.
- Nevada Bureau of Mines and Geology (NBMG) 2010. Nevada Active Mines and Energy Producers. Hess, Ronald H., and Davis, David A. 2010.
- Nevada Commission on Tourism. 2008. The Official Highway 50 Survival Guide The Loneliest Road in America. Internet website: http://travelnevada.com/eguides/survival_guide.pdf Accessed on June 17, 2008.
- Nevada Department of Agriculture. 2005. Nevada Department of Agriculture West Nile Virus (WNV) Report.

Natural Resource Plan. Internet website: http://www.dcnr.nv.gov/nrp/home.htm. Accessed on May 27, 2008. Nevada Department of Employment, Training and Rehabilitation (DETR). 2008. Area profiles. Internet website: http://www.nevadaworkforce.com/cgi/databrowsing/ localAreaProfileQSResults.asp?. Accessed on June 10, 2008. . 2011. Nevada Employer Directory. Internet website: http://www.nevadaworkforce.com/cgi/dataanalysis/AreaSelection.asp?tableName =Stfirms. Accessed on April 21, 2011. NDOW (Nevada Department of Wildlife). 2004a. Greater sage-grouse conservation plan for Nevada and Eastern California. First edition. June 30, 2004. . 2004b. "Mule Deer Population Dynamics: Issues and Influences." *Biological* Bulletin, No. 14. August 2004. . 2005. Nevada Wildlife Fact Sheets. Internet website: http://www.ndow.org/wild/ animals/facts/index.shtm. Accessed August 28, 2007. . 2007. Nevada Fishing Seasons and Regulations. Effective March 1, 2007, to February 29, 2008. NDEP (Nevada Division of Environmental Protection). 2009. Section 303(d). Internet website: http://ndep.nv.gov/BWQP/303DLIST.HTM. Accessed on April 20, 2011. Nevada Division of State Parks. 1991. Lahontan State Recreation Area Development Plan. . 2008. Department of Conservation and Natural Resources. Lahontan State Recreation Area Home Page. Internet website: http://parks.nv.gov/lah.htm. Accessed on June 11, 2008. . 2012. Lahontan State Recreation Area. Internet website: http://parks.nv.gov/ lahontan-state-recreation-area/. Accessed on May 12, 2012. NDWR (Nevada Division of Water Resources). 2005. Statewide Floodplain Management/Mitigation Planning. Internet website: http://water.nv.gov/Flood/page5.cfm. Accessed on August 31, 2007.

NDCNR (Nevada Department of Conservation and Natural Resources). 2002. Nevada

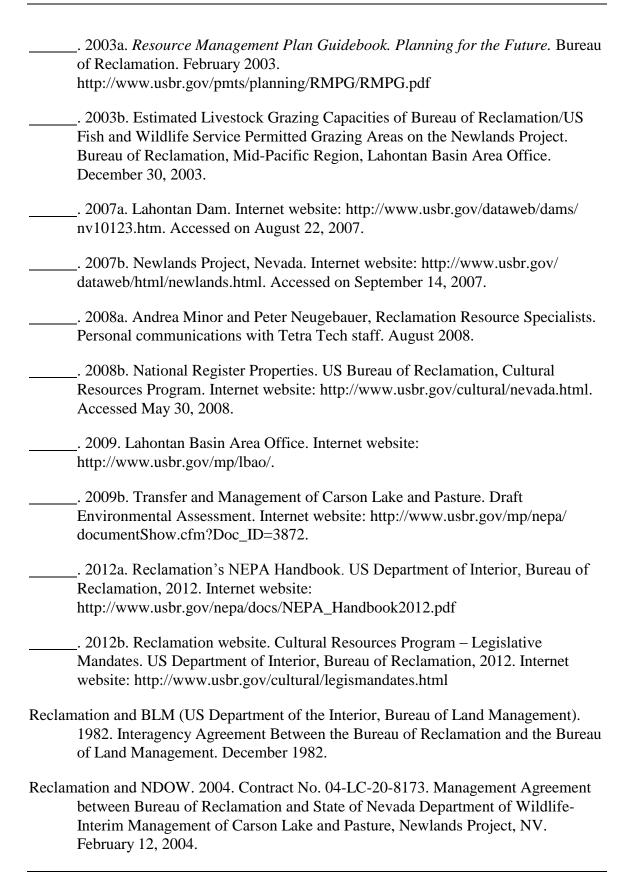
Nevada Energy. 2009. Press release regarding TCID and Sierra Pacific 30-year

ShowPR.cfm?pr_id=1269. Accessed on February 23, 2009.

agreement. Internet website: http://www.nvenergy.com/company/news/

- Nevada Important Bird Areas Program. 2006. Draft Lahontan Valley Wetlands Important Bird Area Conservation Plan. December 2006.
- Nevada Small Business Development Center. 2006. 2006 Nevada County Population Estimates July 1, 1990 to July 1, 2006, includes cities and towns.
- Nevada State Demographer's Office. 2010. Nevada County Population Projections 2010 to 2030. October 2010.
- ______. 2011. Nevada County Population Estimates, July 1, 1986, to July 1, 2009, includes cities and towns. Internet website: http://nvdemography.org/data-and-publications/estimates/estimates-by-county-city-and-unincorporated-towns. Accessed on April 21, 2011.
- Pendleton, L. S. A, and D. H. Thomas. 1983. "The Fort Sage driftfence, Washoe County, Nevada." *Am. Mus. Nat. Hist.* Anthropology paper.
- Pfaff, Christine. 2002. Newlands Project Nevada: A Multiple Property Documentation Form. Prepared by the Bureau of Reclamation, Denver Technical Services Center, December unpublished
- Radeloff, V. C., R. B. Hammer, S. I. Stewart, J. S. Fried, S. S. Holcomb, and J. F. McKeefry. 2005. "The wildland-urban interface in the United States." *Ecological Applications*, 15(3): 799-805.
- Reclamation (US Bureau of Reclamation) 1976. Management Agreement among the United States of America, Truckee-Carson Irrigation District, and the State of Nevada for the Development, Administration, Operation, and Maintenance of Recreation at Lahontan Reservoir-Newlands Project, Nevada. March 12 1976.
- . 1991. Lahontan State Recreation Area Development Plan.
- ______. 1993. Report for Wetlands Reconnaissance/Inventory Mid-Pacific Region.

 Prepared by Montgomery Watson for the US Bureau of Reclamation. September 1993.
- ______. 2002a. The Newlands Project, Nevada: A Multiple Property Documentation Form. Prepared by the US Department of the Interior, Bureau of Reclamation. Submitted to Nevada State Historic Preservation Office, Department of Cultural Affairs, Carson City, Nevada. December 2002.
- ______. 2002b. Mid-Pacific Region MPGIS Service Center data on canals in the Newlands planning area.



- Reclamation, US Fish and Wildlife Service, Bureau of Indian Affairs, and State of California Department of Water Resources. 2004. Revised Draft Environmental Impact Statement/Environmental Impact Report. Truckee River Operating Agreement. California and Nevada. August 2004.
- Rissler, P. H., S. Byers, G. G. Scoppettone, and D. Withers. 1991. Status of Tui Chub and Other Fishes on Navy Lands in Dixie Valley. Final Report. US Fish and Wildlife Service, Reno, Nevada.
- Schmidt, K. M., J. P. Menakis, C. C. Hardy, W. J. Hann, and D. L. Bunnell. 2002.

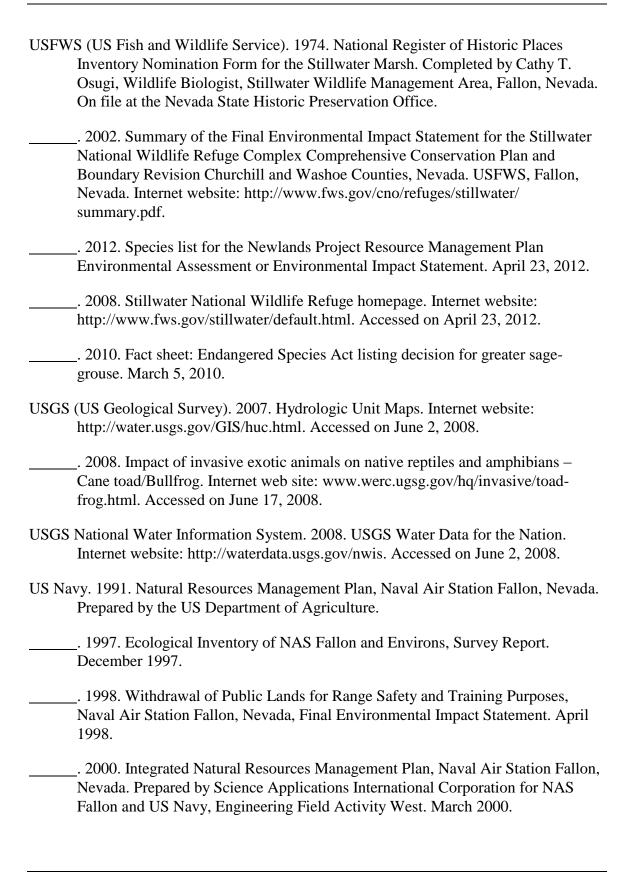
 Development of coarse-scale spatial data for wildland fire and fuel management.

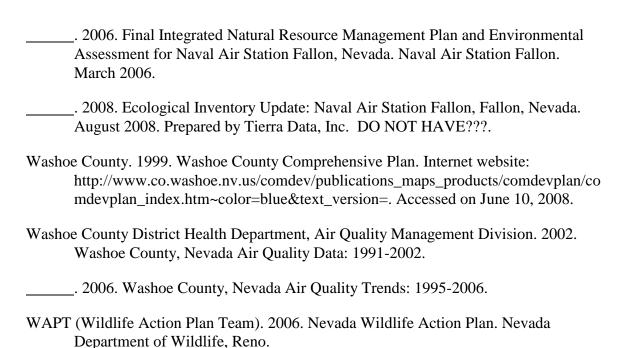
 General Technical Report, RMRS-GTR-87, US Department of Agriculture, Forest Service, Rocky Mountain Research Station, Fort Collins, Colorado.
- Simonds, W. J. 1996. The Newlands Project (Third Draft). Bureau of Reclamation History Program. Research on Historic Reclamation Projects, Denver, Colorado.
- Simonin, K. A. 2001. *Atriplex confertifolia. In:* Fire Effects Information System. US Department of Agriculture, Forest Service, Rocky Mountain Research Station, Fire Sciences Laboratory (Producer). Internet website: http://www.fs.fed.us/database/feis/. Accessed in August 2007.
- Smith, J. K. (editor). 2000. Wildland fire in ecosystems: Effects of fire on fauna. Gen. Tech. Rep. RMRS-GTR-42-vol. 1. Ogden, Utah: US Department of Agriculture, Forest Service, Rocky Mountain Research Station, Fort Collins, Colorado.
- Smith, G. M. and Kielhofer, J. 2011. Through the High Rock and Beyond: placing the Last Supper Cave and Parman Paleoindian lithic assemblages into a regional context. Journal of Archaeological Science. 38. 3568-3576.
- State of Nevada. 2003. State of Nevada Bureau of Air Quality Planning Trend Report. 2003. Internet website: http://ndep.nv.gov/BAQP/monitoring/trend/report.html. Accessed on June 9, 2008.
- ______. 2007a. Nevada Division of Environmental Protection: Bureau of Air Quality Planning. Ambient Air Quality Standards. Internet website: http://ndep.nv.gov/baqp/baqpollu.html. Accessed on August 20, 2007.
- . 2007b. Nevada Division of State Parks: Department of Conservation and Natural Resources. Lahontan State Recreation Area. Internet website: http://parks.nv.gov/lah.htm. Accessed on August 20, 2007.
- Storey County. Undated. Storey County Master Plan. Internet website: http://www.storeycounty.org/Planning/master_plan.asp. Accessed on June 10, 2008.

- TEAMS Enterprise Unit. 2009. Bureau of Reclamation Standards Determination. Bureau of Reclamation, Carson City, Nevada. November 12. 2009.
- TCID (Truckee-Carson Irrigation District). 2006. Newlands Project Water Management Plan. First draft. June 2006.
- United States, Truckee-Carson Irrigation District, and the State of Nevada. 1976.

 Management Agreement Among the United States of America, the Truckee-Carson Irrigation District, and the State of Nevada for the Development,
 Administration, Operation, and Maintenance of Recreation at Lahontan Reservoir.

 Newlands Project, Nevada. March 1976.
- _______. 2008. Management Agreement Among the United States of America, the Truckee-Carson Irrigation District, and the State of Nevada for the Development, Administration, Operation, and Maintenance for the Bureau of Reclamation Withdrawn Land, Fernley State Wildlife Management Area. Signed March 3, 2008.
- US Census Bureau. 1990. American FactFinder. Internet website: www.census.gov. Accessed on September 14, 2007.
- _____. 2000. American FactFinder. Internet website: www.census.gov. Accessed on September 14, 2007.
- ______. 2009. 2005-2009 American Community Survey 5-Year Estimates. Internet website: http://factfinder.census.gov/servlet/DatasetTableListServlet?
 _ds_name=ACS_2009_5YR_G00_&_type=table&_program=ACS&_lang=en&_ts=322516323945. Accessed on April 21, 2011.
- ______. 2010a. 2010 Redistricting Data SF (PL 94-171). Internet website: http://factfinder2.census.gov/faces/nav/jsf/pages/searchresults.xhtml?refresh= t. Accessed on April 15, 2011.
- ______. 2010b. Small Area Income and Poverty Estimates, 2009. December 2010. Internet website: http://www.census.gov/cgi-bin/saipe/saipe.cgi. Accessed on April 22, 2011.
- US Department of the Interior. 1941. Summarized Data on Federal Reclamation Projects. November 1941.
- _____. 2011. Payments in Lieu of Taxes. Internet website: http://www.doi.gov/pilt/index.html. Accessed on April 22, 2011.





Wisdom, M. J., L. H. Suring, M. M. Rowland, R. J. Tausch, R. F. Miller, L. Schueck, C. Wolff Meinke, S. T. Knick, and B. C. Wales. 2003. "A prototype regional assessment of habitats for species of conservation concern in the Great Basin Ecoregion and State of Nevada." Version 1.1, September 2003, unpublished report on file at USDA Forest Service, Pacific Northwest Research Station, 1401

Gekeler Lane, La Grande, Oregon.

- WRCC (Western Regional Climate Center). 2007. Fallon Experiment Station, Nevada (262780). Internet website: http://www.wrcc.dri.edu/weather/fe71.html. Accessed on August 22, 2007.
- WRD (Water Research & Development, Inc.). 2003. Final Report of the Churchill County Water Resource Plan, 25 Year (2000-2025), 50 Year (2000-2050). Reno, Nevada. October 2003.

This page intentionally left blank.