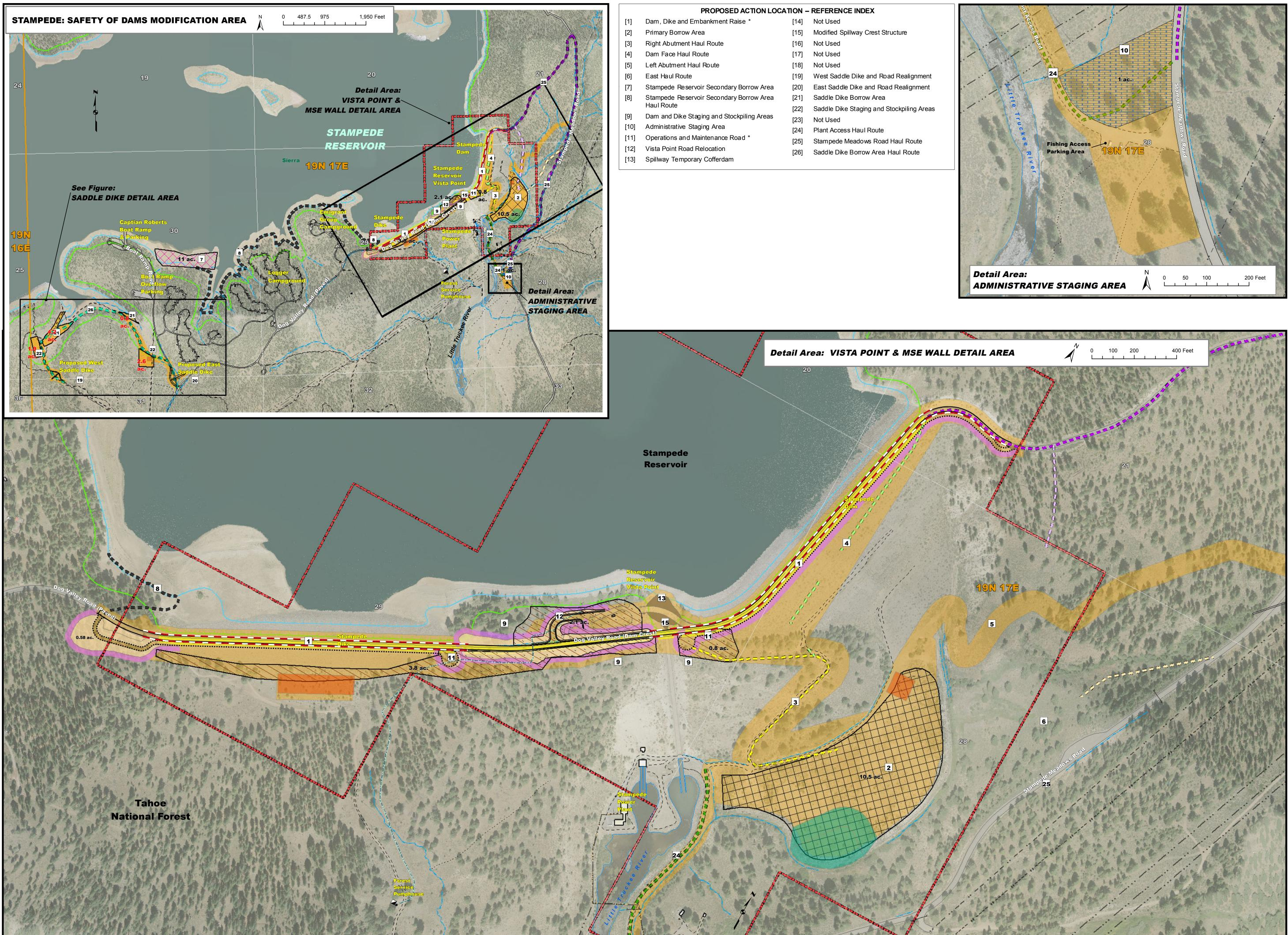
Errata Sheet

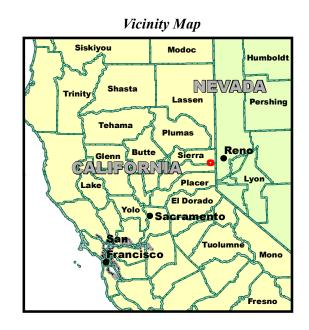
August 17, 2015

The Finding of No Significant Impact and Final Environmental Assessment for Stampede Dam – Safety of Dams Modification, Washoe Project, California and Nevada, Mid-Pacific Region, dated May 2012, has been revised. Please replace figure 2-2 and figure 2-7 with the attached figures.



STAMPEDE DAM

Safety of Dams Modification Area August 2012 Sierra County, California



LEGEND

LLGLND
Staging and Borrow Areas
Primary Borrow Area
Stampede Reservoir, Secondary Borrow Area
Saddle Dike Borrow Area
Administrative Staging Area
Dam/Dike Staging and Stockpile Area
Saddle Dike Staging and Stockpile Area
Haul Route Alternatives
\equiv \equiv Left Abutment Haul Route
= = = East Haul Route
■ ■ Right Abutment Haul Route
■ ■ ■ Dam Face Haul Route
Stampede Reservoir Secondary Haul Route
Plant Access Haul Route
Stampede Meadows Road Haul Route
Saddle Dike Borrow Area Haul Route

Reservoir Water Surface



Top of Active Conservation, Reservoir Water Surface (RWS) 5,946.1 ft



Existing Maximum Reservoir Water Surface (RWS) 5967.3 ft

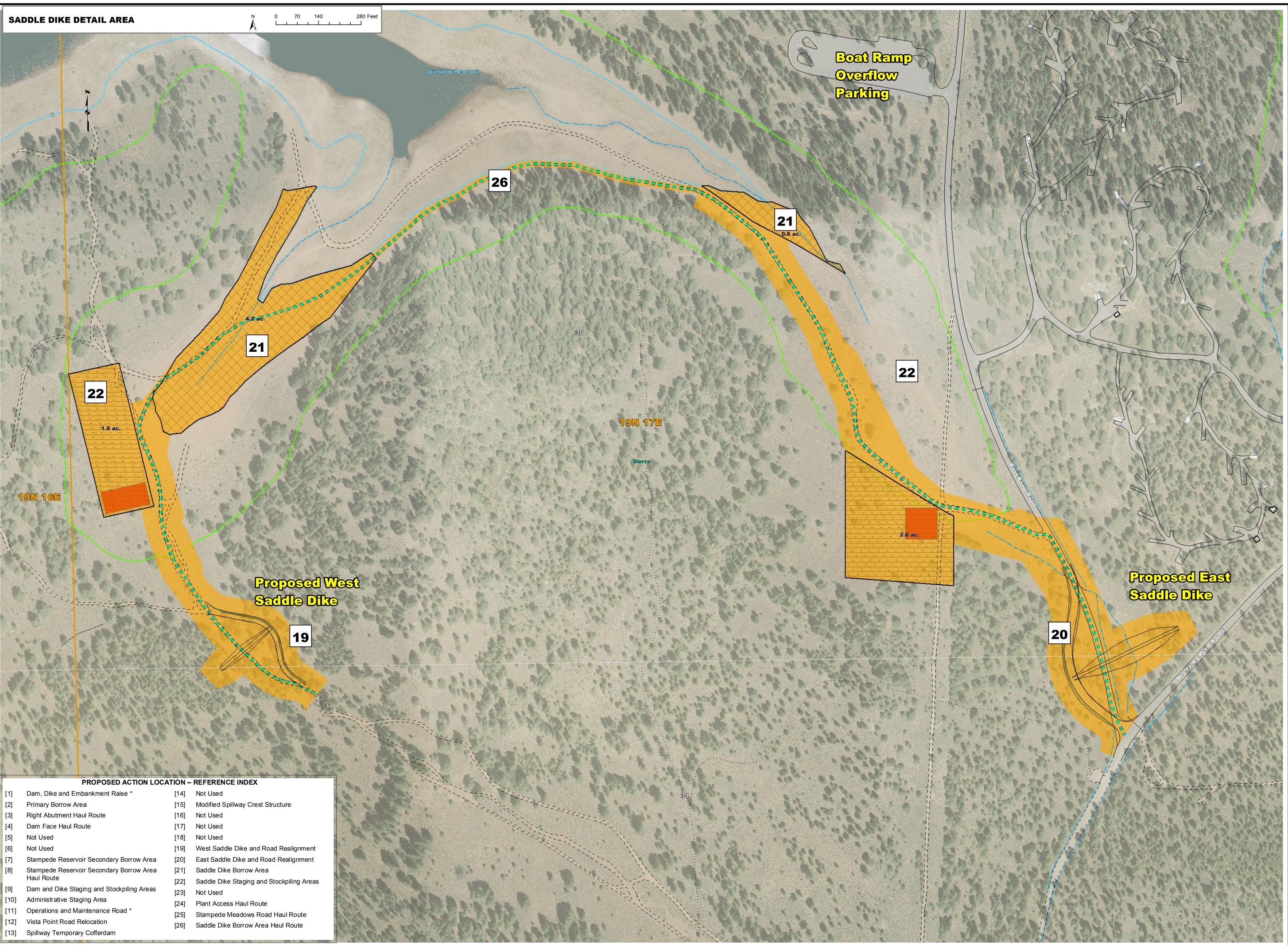
Map Legend

Reclamation Zone
— — Mechanically Stabalized Earth (MSE) Wall
Embankment Raise
Cut/Fill Area (~2.6 acres)
Cut/Fill 25-ft Buffer (~3.3 acres)
Limits of Disturbance (~66.7 acres)
Log Landing
Wetland Mitigation Area
River
Stream Intermittent
Structure - Building
Structure - Misc
··· Fiber Optic Cable
···· — Overhead Transmission Line
Overhead Telephone Line
· · · Refined Petroleum Product Pipeline
——— Road - Paved
$\overline{-}$ $\overline{-}$ $\overline{-}$ $\overline{-}$ $\overline{-}$ Road - Unpaved
Road - Trail
Est. Location of Forest Service Waterline

California State Plane, NAD 83, Zone 2, NAVD88 Note: Elevations are reported in NAVD88 vertical datum. The original project reported in NGVD29 vertical datum. Stampede Dam datum conversion NAVD88 = NGVD29 + 3.95-Feet.

MAP DISCLAIMER: MAP DISCLAIMER: The information depicted on this map is a pictorial representation only. The information depicted may be subject to constant change and its accuracy cannot be guaranteed. All data is provided as is, with all faults, and without warranty of any kind, either express or implied, including, but not limited to, the implied purpose. The Bureau of Reclamation makes no claim as to the accuracy or completeness of this data. The Bureau of Reclamation disclaims all responsibility for errors and/or omissions inherent in this data responsibility for errors and/or omissions inherent in this data. The end user is responsible for verifying the accuracy of this data prior to its use in any application.

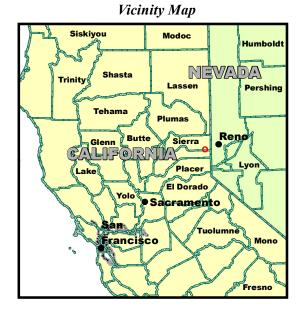




STAMPEDE DAM

SADDLE DIKE AREA DETAIL Safety of Dams Modification Area August 2012 Sierra County, California



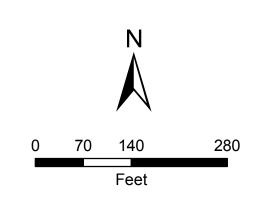


LEGEND
Staging and Borrow Areas
Saddle Dike Borrow Area
Saddle Dike Staging and Stockpile Area
Haul Route Alternatives
Stampede Reservoir Secondary Haul Route
Saddle Dike Borrow Area Haul Route
Map Legend
Limits of Disturbance (~66.7 acres)
Log Landing
River
Stream Intermittent
Structure - Building
Structure - Misc
··· Fiber Optic Cable
···· — Overhead Transmission Line
Overhead Telephone Line
· · · Refined Petroleum Product Pipeline
Road - Paved
– – – – Road - Unpaved
····· Road - Trail
Est. Location of Forest Service Waterline

Reservoir Water Surface

Top of Active Conservation, Reservoir Water Surface (RWS) 5,946.1 ft

Existing Maximum Reservoir Water Surface (RWS) 5967.3 ft



California State Plane, NAD 83, Zone 2, NAVD88 Note: Elevations are reported in NAVD88 vertical datum. The original project reported in NGVD29 vertical datum. Stampede Dam datum conversion NAVD88 = NGVD29 + 3.95-Feet.

MAP DISCLAIMER:

MAP DISCLAIMER: The information depicted on this map is a pictorial representation only. The information depicted may be subject to constant change and its accuracy cannot be guaranteed. All data is provided as is, with all faults, and without warranty of any kind, either express or implied, including, but not limited to, the implied purpose. The Bureau of Reclamation makes no claim as to the accuracy or completeness of this data. The Bureau of Reclamation disclaims all responsibility for errors and/or omissions inberent in this data

responsibility for errors and/or omissions inherent in this data. The end user is responsible for verifying the accuracy of this data prior to its use in any application.



Lahontan Basin Area Office 705 N. Plaza Street ~ Carson City, NV 89701