#### **Draft**

# **Botanical Resources and Wetlands Technical Report**

**Shasta Lake Water Resources Investigation, California** 

Prepared by:

United States Department of the Interior Bureau of Reclamation Mid-Pacific Region



### 1 Contents

2	Chapter 1 Affected Environment	1-1
3	Environmental Setting	
4	Overview for Shasta Lake and Vicinity	
5	Vegetation Communities	1-5
6	Special-Status Species	
7	Invasive Species	1-101
8	Waters of the United States, Including Wetlands, in Shasta Lake and Vicinity	1-108
9	Regulatory Framework	
10	Federal	1-115
11	State	1-125
12	Local	1-127
13	Federal, State, and Local Programs and Projects	1-128
14	Chapter 2 Botanical Resources and Wetlands Attachments	2-1
<ul><li>15</li><li>16</li></ul>	Tables	
17	Table 1-1. Summary of Plant Communities in the Impoundment Area	
18 19	Table 1-2. Summary of Plant Communities in the Relocation Areas	1-8
20	Table 1-3. Plant Species of Concern with Potential to Occur in the Shasta Lake and Vicinity Portion of the Primary Study Area	1 71
21	Table 1-4. Special-Status Plant Species Known or with Potential to Occur in the Primary Study	1-/1
22	Area, Along the Sacramento River from Shasta Dam to Red Bluff Pumping Plant	1-90
23		
د∠	Table 1-5. Nonnative Plant Species Known to Occur in the Shasta Lake and Vicinity Portion of	
24	Table 1-5. Nonnative Plant Species Known to Occur in the Shasta Lake and Vicinity Portion of the Primary Study Area	1-102
24 25	the Primary Study Area  Table 1-6. Cal-IPC High-Rated Invasive Plants of Sacramento Valley and Delta Riparian and	
24 25 26	the Primary Study Area  Table 1-6. Cal-IPC High-Rated Invasive Plants of Sacramento Valley and Delta Riparian and Marsh Habitats	1-106
24 25	the Primary Study Area  Table 1-6. Cal-IPC High-Rated Invasive Plants of Sacramento Valley and Delta Riparian and	1-106 1-110

## **Figures**

2	Figure 1-1 Study	y Limits	1-3
3		nual of California Vegetation Types	
4		nual of California Vegetation Types	
5	•	nual of California Vegetation Types	
6		nual of California Vegetation Types	
7		nual of California Vegetation Types	
8	•	ual of California Vegetation Types	
9		sitive Biological Resources Between Shasta Dam and Red Bluff Pumping Plant	
0		sitive Biological Resources Between Shasta Dam and Red Bluff Pumping Plant	
1	•	sitive Biological Resources Between Shasta Dam and Red Bluff Pumping Plant	
2	•	sitive Biological Resources Between Shasta Dam and Red Bluff Pumping Plant	
3		sitive Biological Resources Between Shasta Dam and Red Bluff Pumping Plant	
4		sitive Biological Resources Between Shasta Dam and Red Bluff Pumping Plant	
5		sitive Biological Resources Between Shasta Dam and Red Bluff Pumping Plant	
6		sitive Biological Resources Between Shasta Dam and Red Bluff Pumping Plant	
7		sitive Biological Resources Between Shasta Dam and Red Bluff Pumping Plant	
8	•	sitive Biological Resources Between Shasta Dam and Red Bluff Pumping Plant	
9		ral Valley Project and State Water Project Service Areas	
20		cial-Status Plant Species Occurring in Shasta Lake and Vicinity	
21		cial-Status Plant Species Occurring in Shasta Lake and Vicinity	
22		cial-Status Plant Species Occurring in Shasta Lake and Vicinity	
23		cial-Status Plant Species Occurring in Shasta Lake and Vicinity	
24		cial-Status Plant Species Occurring in Shasta Lake and Vicinity	
25		cial-Status Plant Species Occurring in Shasta Lake and Vicinity	
26	Attachn	nents	
27 28	Attachment 1.	Lists of All Special-Status Plant Species Known from or Potentially Presenthe Primary and Extended Study Areas	nt in
29 30	Attachment 2.	List of Plant Species Observed in the Shasta Lake and Vicinity Portion of Primary Study Area	the
31 32	Attachment 3.	Special-Status Plant Species Known to Occur in the Shasta Lake and Vicin Portion of the Primary Study Area	nity
33 34	Attachment 4.	List of All Sensitive Plant Species in the Extended Study Area Reported to CNDDB	the .
35	Attachment 5.	Known Weed Source Locations, Potential Mode of Spread, and Risk of Sp	oread

# **Abbreviations and Acronyms**

2	Bay-Delta	San Francisco Bay/Sacramento-San Joaquin River Delta
3 4	BLM	U.S. Department of the Interior, Bureau of Land Management
5	CALFED	CALFED Bay-Delta Program
6	Cal-IPC	California Invasive Plant Council
7	CDFA	California Department of Food and Agriculture
8	CDFG	California Department of Fish and Game
9	CDFW	California Department of Fish and Wildlife
10	CEQA	California Environmental Quality Act
11	CESA	California Endangered Species Act
12	CFR	Code of Federal Regulations
13	CNDDB	California Natural Diversity Database
14	CNPS	California Native Plant Society
15	CRPR	California Rare Plant Rank
16	CVP	Central Valley Project
17	CWA	Clean Water Act
18	Delta	Sacramento-San Joaquin River Delta
19	ESA	Federal Endangered Species Act
20	FAC	facultative plants
21	FACU	facultative upland plants
22	FACW	facultative wetland plants
23	Final EIS	final environmental impact statement
24	GIS	geographic information system
25	I-5	Interstate 5
26	LRMP	land and resource management plan
27	MCV	A Manual of California Vegetation
28	MSCS	Multi-Species Conservation Strategy
29	msl	mean sea level
30	NCCP	Natural Community Conservation Plan
31	NI	no indicator
32	NL	not listed
33	NRA	National Recreation Area
34	NSO	northern spotted owl
35	NWFP	Northwest Forest Plan
36	OBL	obligate wetland plants

#### Shasta Lake Water Resources Investigation Biological Resources Appendix – Botanical Resources and Wetlands Technical Report

1	OHWM	ordinary high-water mark
2	Porter-Cologne Act	Porter-Cologne Water Quality Control Act
3	RBPP	Red Bluff Pumping Plant
4	RCD	resource conservation district
5	Reclamation	U.S. Department of the Interior, Bureau of Reclamation
6	RHJV	Riparian Habitat Joint Venture
7	ROD	Record of Decision
8	RWQCB	regional water quality control board
9	S&M	Survey and Manage
10	SB	Senate Bill
11	SLWRI	Shasta Lake Water Resources Investigation
12	SRCA	Sacramento River Conservation Area
13	SRNWR	Sacramento River National Wildlife Refuge
14	STNF	Shasta-Trinity National Forest
15	SWAG	Sacramento Watersheds Action Group
16	SWP	State Water Project
17	TES	Threatened and Endangered Species
18	TNC	The Nature Conservancy
19	UPL	obligate upland plants
20	USACE	U.S. Army Corps of Engineers
21	USC	U.S. Code
22	USFS	U.S. Forest Service
23	USFWS	U.S. Fish and Wildlife Service
24		

# Chapter 1Affected Environment

3 This chapter describes the affected environment related to botanical resources 4 and wetlands for the dam and reservoir modifications that are proposed under 5 the Shasta Lake Water Resources Investigation (SLWRI). 6 The botanical resources and wetlands setting for the Shasta Lake and vicinity 7 portion of the primary study area consists of the impoundment area (five arms 8 and the Main Body of Shasta Lake, as described below) and the relocation areas 9 (Figure 1-1). 10 The U.S. Department of the Interior, Bureau of Reclamation (Reclamation) established project boundaries for focused surveys in the areas that would be 11 subject to inundation under the various enlargement scenarios. The lower 12 13 boundary corresponds to the current full pool elevation defined by Reclamation (1,070-foot-mean-sea-level (msl) contour line). The upper boundary was 14 established using the 1,090-foot-msl contour line around the entire lake. This 15 16 area is referred to as the "impoundment area" (Figure 1-1). 17 Areas subject to physical disturbance as an indirect result of the project (i.e., areas proposed as relocation sites for roadways, bridges, utilities, and 18 19 campgrounds that would be inundated after the enlargement of Shasta Dam as 20 well as proposed dike locations) were incorporated into the Shasta Lake and vicinity portion of the primary study area. These locations are hereafter referred 21 22 to as "relocation areas" (Figure 1-1). 23 To examine the biological resources along riverine reaches that would be 24 subject to inundation if Shasta Dam were enlarged, reaches of 11 streams and 25 rivers that are tributary to Shasta Lake were also incorporated into the Shasta 26 Lake and vicinity portion of the primary study area. These streams were 27 selected by Reclamation in conjunction with the U.S. Forest Service (USFS) as an initial sampling of streams representative of riverine and riparian habitats. 28 Subsequently, botany studies have been expanded into select areas of the 29 30 impoundment area and within all of the relocation areas. 31 For the purposes of this investigation, approximate acreages for vegetation types and waters of the United States are reported by arm of the lake. For a 32 33 relocation area that falls between two arms, the area is included with the arm that has the most acreage of the vegetation type or water of the United States. 34 35 Vegetation communities and special-status plant species in the extended study area are discussed in less detail. The extended study area includes the 36

1 2 3 4 5	Sacramento River basin from Red Bluff Pumping Plant (RBPP) south to the Sacramento—San Joaquin River Delta (Delta). It also includes the San Francisco Bay/Sacramento—San Joaquin River Delta (Bay-Delta) area and portions of the American River basin, San Joaquin River basin, and the water service areas of the Central Valley Project (CVP) and the State Water Project (SWP).
6 7	Descriptions of biological resources were derived primarily from the following sources:
8	<ul> <li>Shasta Lake Water Resources Investigation Mission Statement</li></ul>
9	Milestone Report (Reclamation 2003)
10	<ul> <li>Shasta Lake Water Resources Investigation Initial Alternatives</li></ul>
11	Information Report (Reclamation 2004)
12	<ul> <li>Chapter 3, "Biological Environment," in the Draft Shasta Lake Water</li></ul>
13	Resources Investigation Plan Formulation Report (Reclamation 2007)
14	• U.S. Fish and Wildlife Service (USFWS) Endangered Species Lists
15	• The California Natural Diversity Database (CNDDB)
16	• The California Native Plant Society (CNPS) online inventory
17	<ul> <li>Numerous technical studies of botanical and wetland resources</li></ul>
18	conducted in the Shasta Lake and vicinity portion of the primary study
19	area since 2002
20 21	Several attachments provide detailed lists and descriptions of special-status species present in the primary and extended study areas:
22	<ul> <li>Attachment 1, "Lists of All Special-Status Plant Species Known from</li></ul>
23	or Potentially Present in the Primary and Extended Study Areas"
24	<ul> <li>Attachment 2, "List of Plant Species Observed in the Shasta Lake and</li></ul>
25	Vicinity Portion of the Primary Study Area"
26	<ul> <li>Attachment 3, "Special-Status Plant Species Known to Occur in the</li></ul>
27	Shasta Lake and Vicinity Portion of the Primary Study Area"
28	<ul> <li>Attachment 4, "List of All Sensitive Plant Species in the Extended</li></ul>
29	Study Area Reported to the CNDDB"
30	<ul> <li>Attachment 5, "Known Weed Source Locations, Potential Mode of</li></ul>
31	Spread, and Risk of Spread"
32	

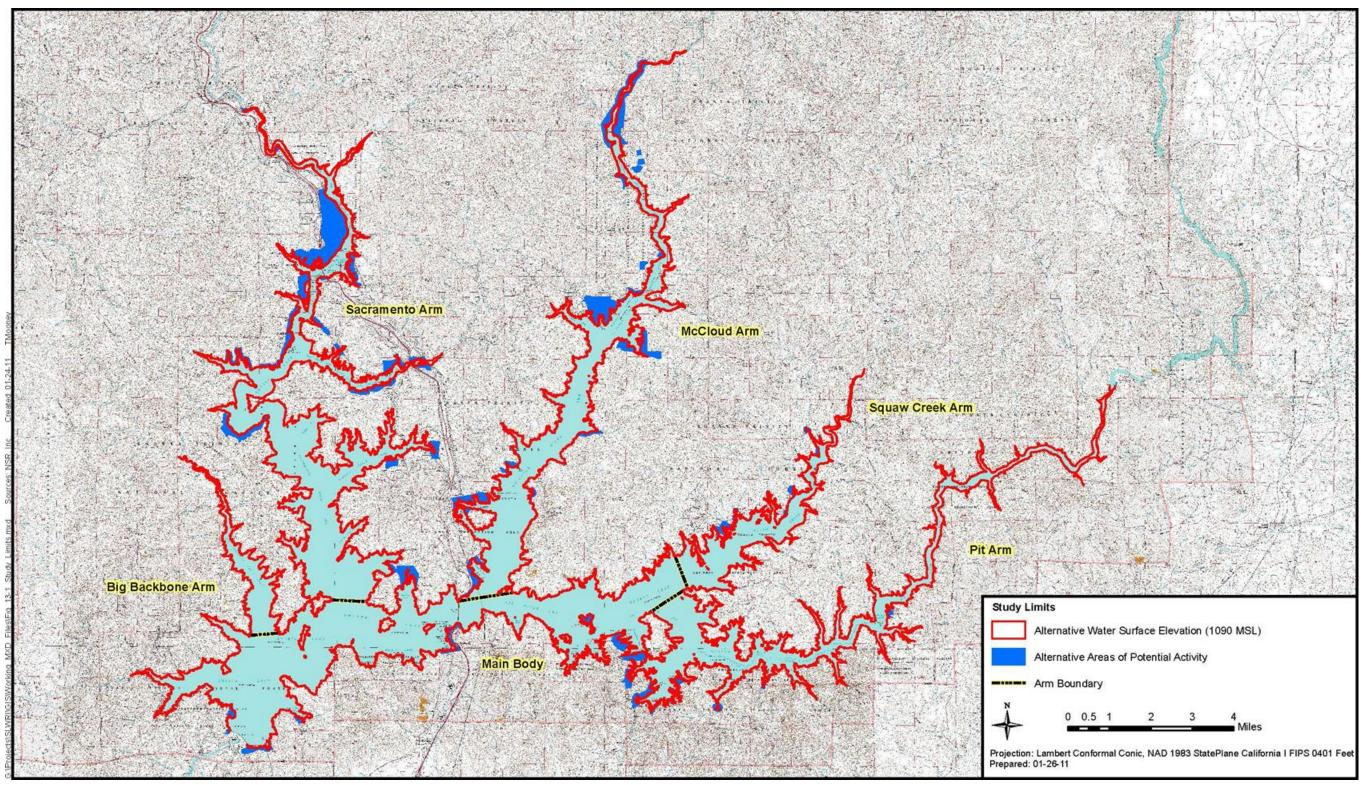


Figure 1-1. Study Limits

Shasta Lake Water Resources Investigation Biological Resources Appendix – Botanical Resources and Wetlands Technical Report
This page left blank intentionally.

#### **Environmental Setting**

#### **Overview for Shasta Lake and Vicinity**

Shasta Dam and Shasta Lake are located on the upper Sacramento River in Northern California. Shasta Dam is located about 9 miles northwest of Redding, and the dam and entire reservoir are located within Shasta County. Elevations in the Shasta Lake vicinity portion of the primary study area range between approximately 1,070 and 1,200 feet, and the terrain is moderate to steep.

Biological resources in the Shasta Lake and vicinity portion of the primary study area result from a wealth and diversity of climatic and vegetative associations within and adjacent to the study area. Influences from the Coast Ranges, southeastern Klamath Mountains, southern Cascades, northern Sierra Nevada, the Great Basin, and the Central Valley provide for a unique mix of biota

#### **Vegetation Communities**

#### Primary Study Area

Shasta Lake and Vicinity Reclamation conducted extensive mapping to characterize the plant communities in the Shasta Lake and vicinity portion of the primary study area. The study area for botanical resources and wetlands in the Shasta Lake and vicinity portion of the primary study area corresponds to the area that would be subject to inundation under the five action alternatives and areas where infrastructure would be removed, modified, or relocated (Figure 1-1). The vegetation mapping followed the technical approach described in A Manual of California Vegetation (MCV) (Sawyer and Keeler-Wolf 1995), using the vegetation alliance classification system described in A Manual of California Vegetation, Second Edition (Sawyer, Keeler-Wolf, and Evens 2009).

MCV represents the most recent effort to provide a common and accepted vegetation classification system for use throughout California. It classifies vegetation into a set of plant alliances, provisional alliances, special stands, or semi-natural stands. In this system, the plant species dominance or importance in the layer (i.e., tree, shrub, and ground) with the greatest amount of cover determines the vegetation alliance classification. The same approach used to describe and classify MCV types was applied when other vegetation types not described in the current MCV were encountered and determined to be significant vegetative components.

Vegetation mapping was conducted using recent 1:2,400-scale rectified color aerial photography. All vegetation mapping was performed in the field by ground truthing the primary study area from boat, vehicle, and/or on foot. MCV plant alliances were identified and delineated onto the aerial photographs. The delineated boundaries were digitized and generated in ArcGIS/ArcInfo software for display and data query purposes.

The Shasta Lake and vicinity area is characterized by a variety of vegetation types typical of transitional mixed woodland and low-elevation forest habitats. MCV plant series types in this portion of the primary study area are birch-leaf mountain mahogany chaparral, black willow thicket, blue oak woodland, Brewer's oak scrub, buck brush chaparral, California annual grassland, California black oak forest, California ash chaparral, California buckeye groves, California yerba santa scrub, canyon live oak forest, deer brush chaparral, Fremont cottonwood forest, ghost pine woodland, Himalayan blackberry brambles, interior live oak chaparral, interior live oak woodland, knobcone pine forest, mixed willow, Oregon ash groves, Oregon white oak woodland, pale spike rush marshes, ponderosa pine–Douglas fir forest, ponderosa pine forest, red osier thickets, sandbar willow thickets, spicebush thickets, valley oak woodland, white alder groves, and white leaf manzanita chaparral. Vegetation in each of these series varies, with dramatic changes often occurring in relation to aspect, slope, geologic substrate, or juxtaposition with other habitats.

The acreage of MCV types found in the impoundment area along the Main Body and the five arms of Shasta Lake is shown in Table 1-1, and the acreage of MCV types found in the relocation areas along the Main Body and the five arms of Shasta Lake is shown in Table 1-2. The locations of each type are depicted in Figures 1-2a through 1-2f. General descriptions of each type are provided below. Plant taxonomy follows Baldwin et al. (2012).

#### 22 Table 1-1. Summary of Plant Communities in the Impoundment Area

	Area (Acres)						
Plant Series	Main Body	Big Backbone Arm	Sacramento Arm	McCloud Arm	Squaw Creek Arm	Pit Arm	
Arroyo willow thickets	0.15	0.00	13.16	11.18	0.00	2.84	
Barren <sup>1</sup>	2.30	0.00	0.55	0.00	0.00	0.00	
Birch-leaf mountain- mahogany chaparral	0.00	0.00	0.00	2.23	0.00	0.00	
Black willow thicket	0.00	0.00	0.02	0.00	0.00	0.02	
Blue oak woodland	1.27	0.00	0.00	0.70	0.00	4.08	
Brewer oak scrub	9.78	0.17	51.62	4.99	4.51	7.78	
Buck brush chaparral	0.90	2.42	2.11	1.59	0.67	0.19	
California annual grassland	0.58	0.34	4.17	0.94	0.00	0.33	
California black oak forest	71.45	14.14	160.32	47.44	1.72	5.06	
California buckeye groves	0.00	0.00	0.20	0.01	0.00	0.00	
California yerba santa scrub	0.75	0.00	0.00	0.00	0.00	11.58	
Canyon live oak forest	9.80	18.41	53.80	48.31	26.78	110.51	
Deer brush chaparral	0.18	0.00	0.00	0.08	0.00	2.34	

#### 1 Table 1-1. Summary of Plant Communities in the Impoundment Area (contd.)

	Area (Acres)						
Plant Series	Main Body	Big Backbone Arm	Sacramento Arm	McCloud Arm	Squaw Creek Arm	Pit Arm	
Fremont cottonwood forest	0.00	0.00	0.07	0.00	0.00	0.05	
Ghost pine woodland	54.05	0.00	51.29	13.50	22.03	30.54	
Himalayan blackberry brambles	0.00	0.00	0.00	0.00	0.00	0.44	
Interior live oak chaparral	1.24	0.00	10.05	0.01	0.00	24.22	
Interior live oak woodland	2.00	0.00	0.14	0.09	0.00	2.28	
Knobcone pine forest	32.96	0.40	16.38	20.72	47.87	79.83	
Mixed willow	1.39	1.46	14.56	0.16	0.19	0.83	
Oregon ash groves	0.00	0.00	0.00	0.17	0.00	0.00	
Oregon white oak woodland	0.00	0.00	0.00	1.09	0.00	0.66	
Ponderosa pine– Douglas fir forest	5.02	0.00	28.37	50.04	69.02	127.51	
Ponderosa pine forest	225.95	36.67	212.79	208.77	59.33	101.18	
Red osier thickets	0.00	0.00	0.00	0.12	0.00	0.00	
Riverine <sup>1</sup>	0.00	0.88	5.24	15.43	1.41	0.00	
Sandbar willow thickets	0.00	0.00	0.00	0.28	0.07	0.00	
Spicebush thickets	0.00	0.00	0.00	0.06	0.00	0.00	
Urban <sup>1</sup>	22.04	0.00	0.00	0.00	0.00	1.92	
White alder groves	1.34	4.47	9.70	12.40	1.18	2.85	
White leaf manzanita chaparral	16.60	12.30	98.22	6.21	7.49	2.86	
Total	459.76	91.67	732.20	446.49	242.28	519.90	

Note:

<sup>&</sup>lt;sup>1</sup> California Wildlife Habitat Relationships Wildlife Habitat Type; no corresponding plant series type.

#### 1 Table 1-2. Summary of Plant Communities in the Relocation Areas

	Area (Acres)						
Plant Series	Main Body	Big Backbone Arm	Sacramento Arm	McCloud Arm	Squaw Creek Arm	Pit Arm	
Barren <sup>1</sup>	23.75	0.00	87.90	36.33	11.53	18.87	
Birch-leaf mountain- mahogany chaparral	0.00	0.00	0.07	0.41	0.00	0.00	
Black willow thicket	0.00	0.00	0.03	0.00	0.00	0.00	
Blue oak woodland	0.00	0.00	0.00	3.68	0.00	1.09	
Brewer oak scrub	9.24	0.00	39.30	23.83	0.00	0.27	
Buck brush chaparral	0.00	0.00	1.30	2.11	0.00	0.08	
California annual grassland	5.02	0.00	23.06	10.40	0.84	0.88	
California ash chaparral	0.00	0.00	0.00	0.68	0.00	0.00	
California black oak forest	45.03	0.00	190.50	125.40	1.29	0.23	
California buckeye groves	0.30	0.00	0.00	1.58	0.00	0.00	
California yerba santa scrub	0.33	0.00	0.00	0.00	0.00	14.30	
Canyon live oak forest	1.18	0.00	13.92	96.62	4.98	23.85	
Deer brush chaparral	0.18	0.00	0.00	0.57	0.00	5.64	
Fremont cottonwood forest	0.00	0.00	0.56	0.00	0.00	0.05	
Ghost pine woodland	124.50	0.00	84.08	48.74	13.48	13.68	
Himalayan blackberry brambles	0.18	0.00	0.00	0.06	0.00	0.16	
Interior live oak chaparral	0.00	0.00	2.42	0.00	0.00	45.35	
Interior live oak woodland	0.72	0.00	0.00	0.00	0.00	1.12	
Knobcone pine forest	0.11	0.00	55.68	13.61	1.94	23.21	
Lacustrine <sup>1</sup>	0.00	0.00	0.00	0.16	0.00	0.00	
Mixed willow	0.079	0.00	1.26		0.06	0.35	
Oregon ash groves	0.00	0.00	0.00	0.50	0.00	0.00	
Oregon white oak woodland	0.00	0.00	0.00	5.72	0.07	0.00	
Pale spike rush marshes	0.00	0.00	6.51	0.00	0.00	0.00	
Ponderosa pine– Douglas fir forest	0.00	0.00	23.78	149.91	28.80	19.27	
Ponderosa pine forest	185.34	0.00	555.71	497.08	43.08	50.13	

#### 1 Table 1-2. Summary of Plant Communities in the Relocation Areas (contd.)

	Area (Acres)					
Plant Series	Main Body	Big Backbone Arm	Sacramento Arm	McCloud Arm	Squaw Creek Arm	Pit Arm
Riverine <sup>1</sup>	0.00	0.00	0.39	0.00	0.00	0.00
Sandbar willow thickets	0.00	0.00	0.00	0.09	0.00	0.00
Spicebush thickets	0.00	0.00	0.00	0.64	0.00	0.00
Urban <sup>1</sup>	20.71	0.00	229.37	0.48	0.00	0.57
Valley oak woodland	0.00	0.00	1.05	0.00	0.00	0.00
White alder groves	0.00	0.00	2.51	2.75	0.17	0.00
White leaf manzanita chaparral	15.93	0.00	77.38	15.51	4.38	0.17
Total	432.60	0.00	1,396.35	1,036.70	110.61	219.04

Note:

<sup>&</sup>lt;sup>1</sup> California Wildlife Habitat Relationships Wildlife Habitat Type; no corresponding plant series type included in *A Manual of California Vegetation* (Sawyer and Keeler-Wolf 1995).

1

This page left blank intentionally.

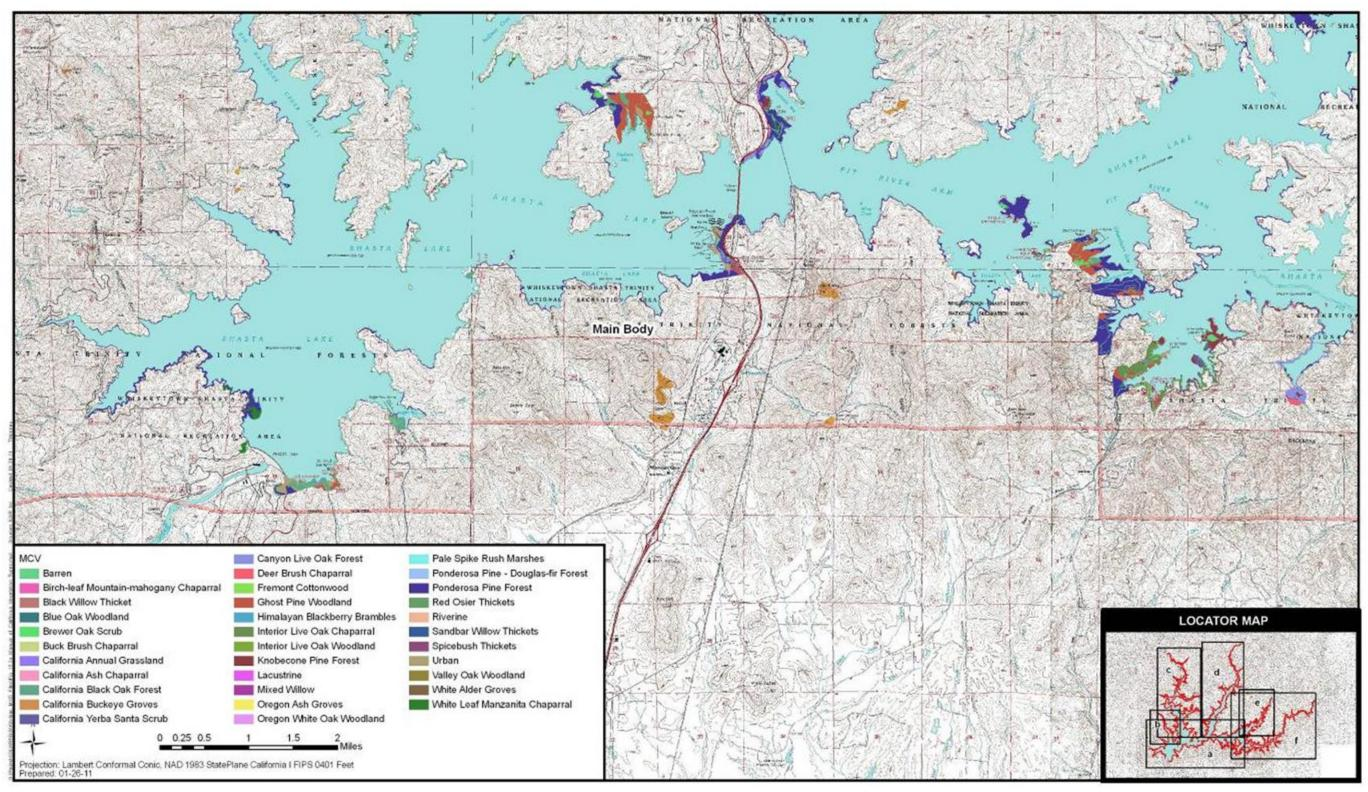


Figure 1-2a. Manual of California Vegetation Types

Shasta Lake Water Resources Investigation Biological Resources Appendix – Botanical Resources and Wetlands Technical Report This page left blank intentionally.

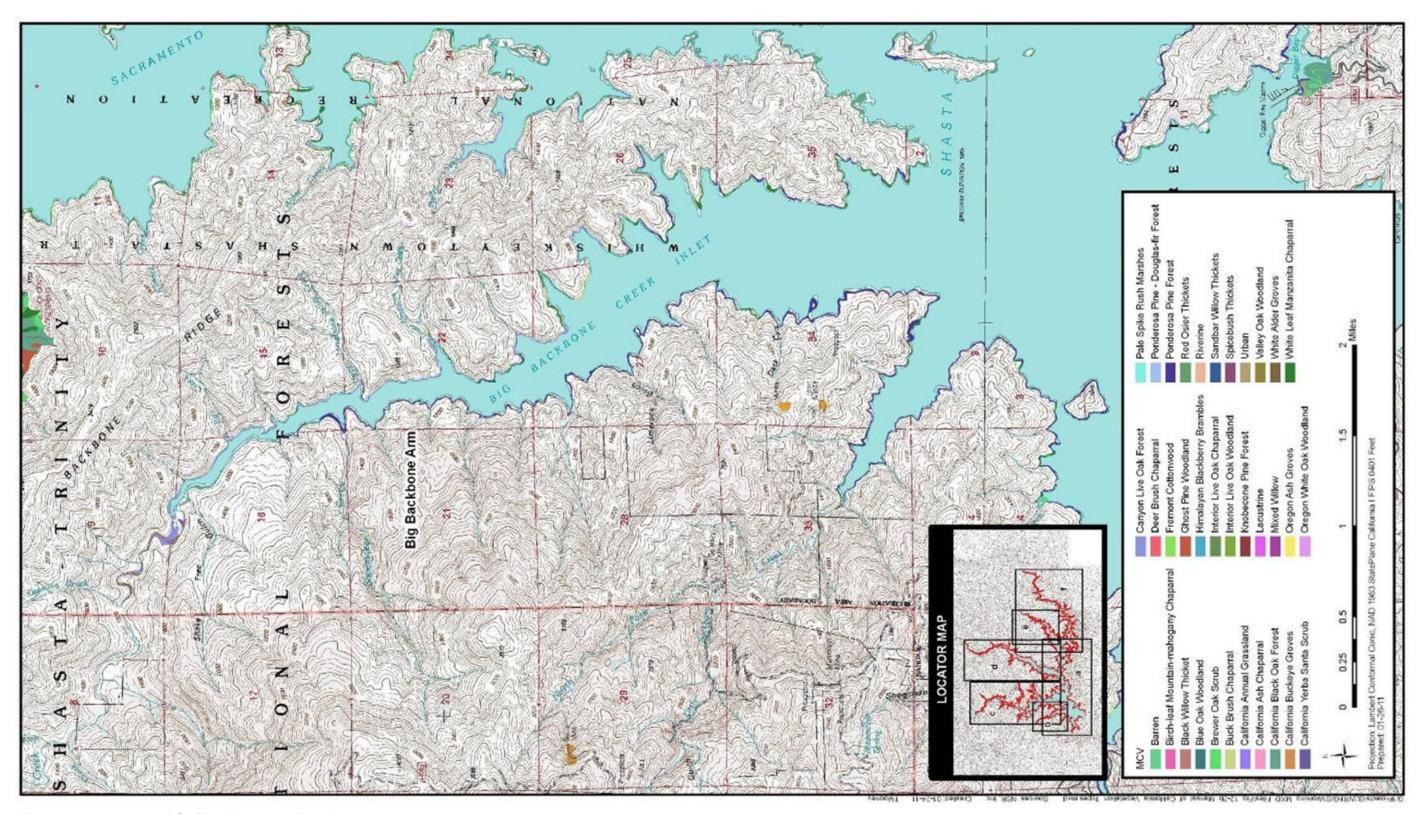


Figure 1-2b. Manual of California Vegetation Types

Shasta Lake Water Resources Investigation Biological Resources Appendix – Botanical Resources and Wetlands Technical Report
This page left blank intentionally.

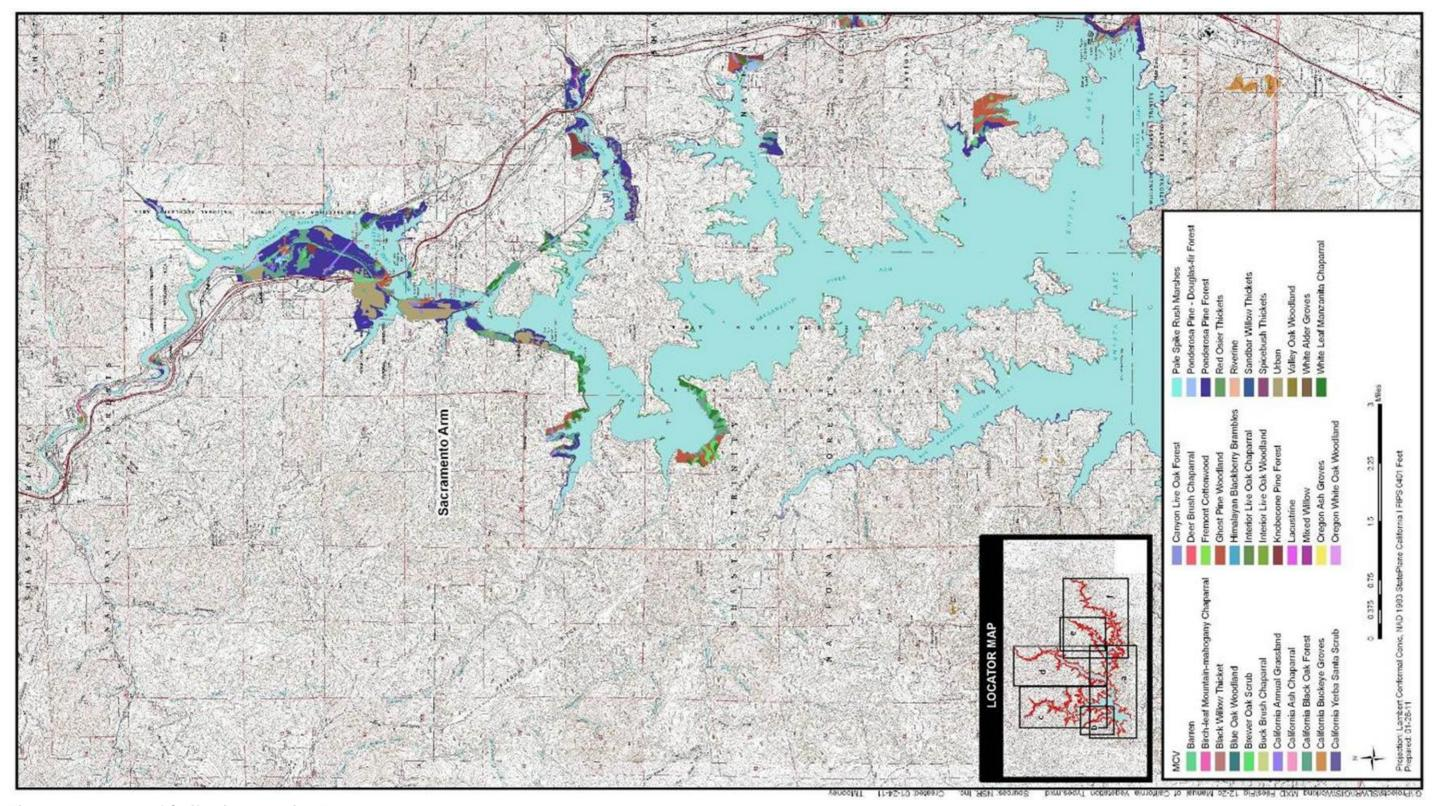


Figure 1-2c. Manual of California Vegetation Types

Shasta Lake Water Resources Investigation Biological Resources Appendix – Botanical Resources and Wetlands Technical Report
This page left blank intentionally.

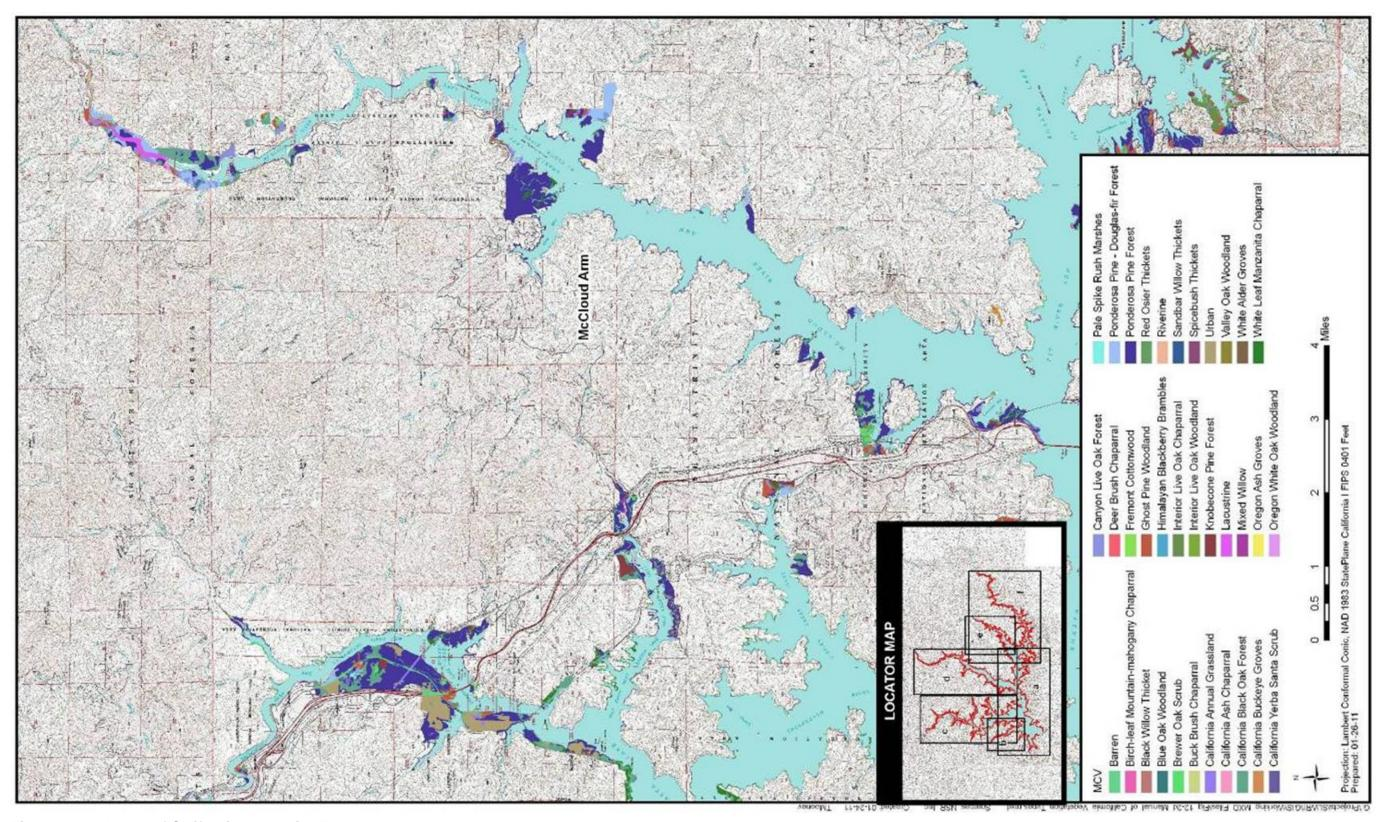


Figure 1-2d. Manual of California Vegetation Types

Shasta Lake Water Resources Investigation Biological Resources Appendix – Botanical Resources and Wetlands Technical Report
This page left blank intentionally.

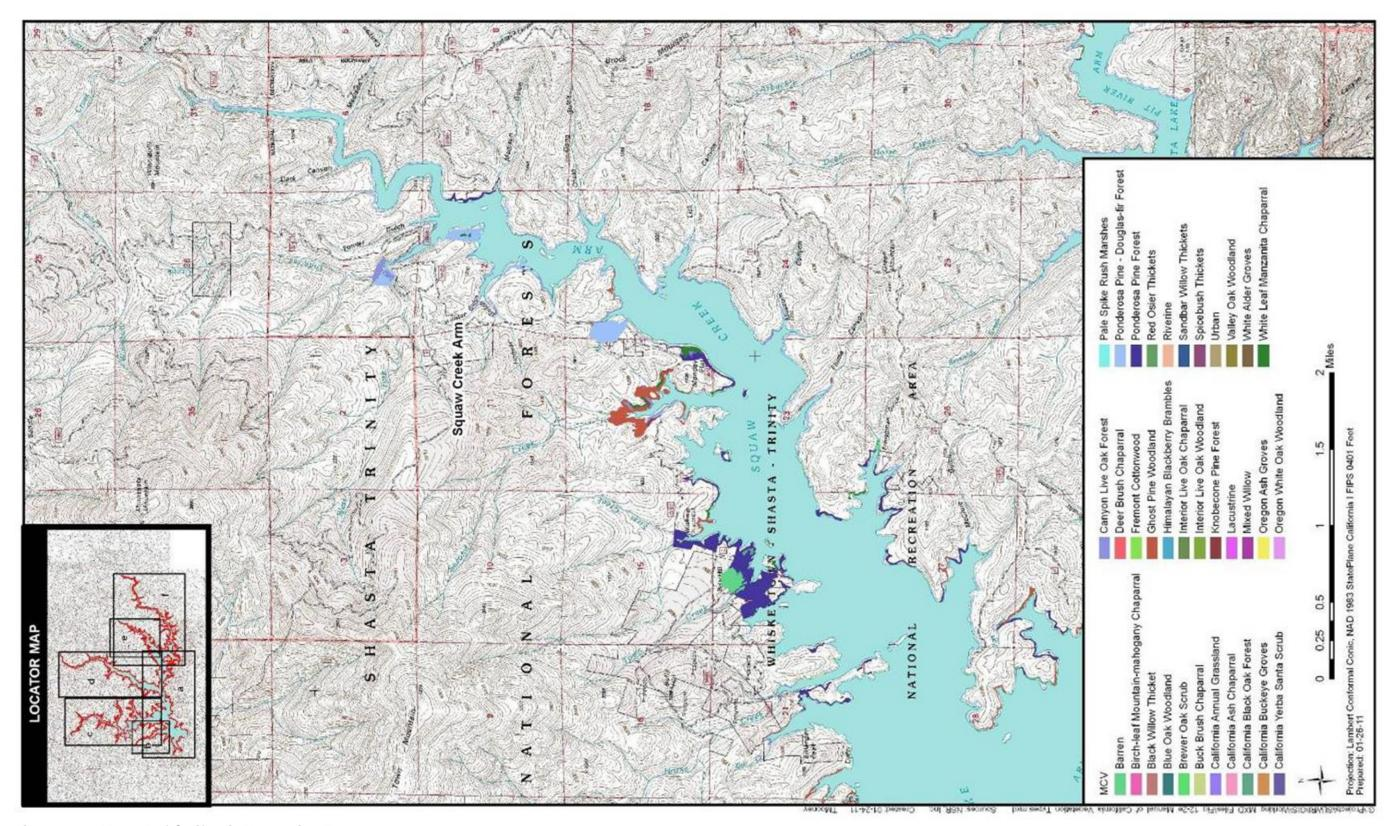


Figure 1-2e. Manual of California Vegetation Types

Shasta Lake Water Resources Investigation Biological Resources Appendix – Botanical Resources and Wetlands Technical Report
This page left blank intentionally.

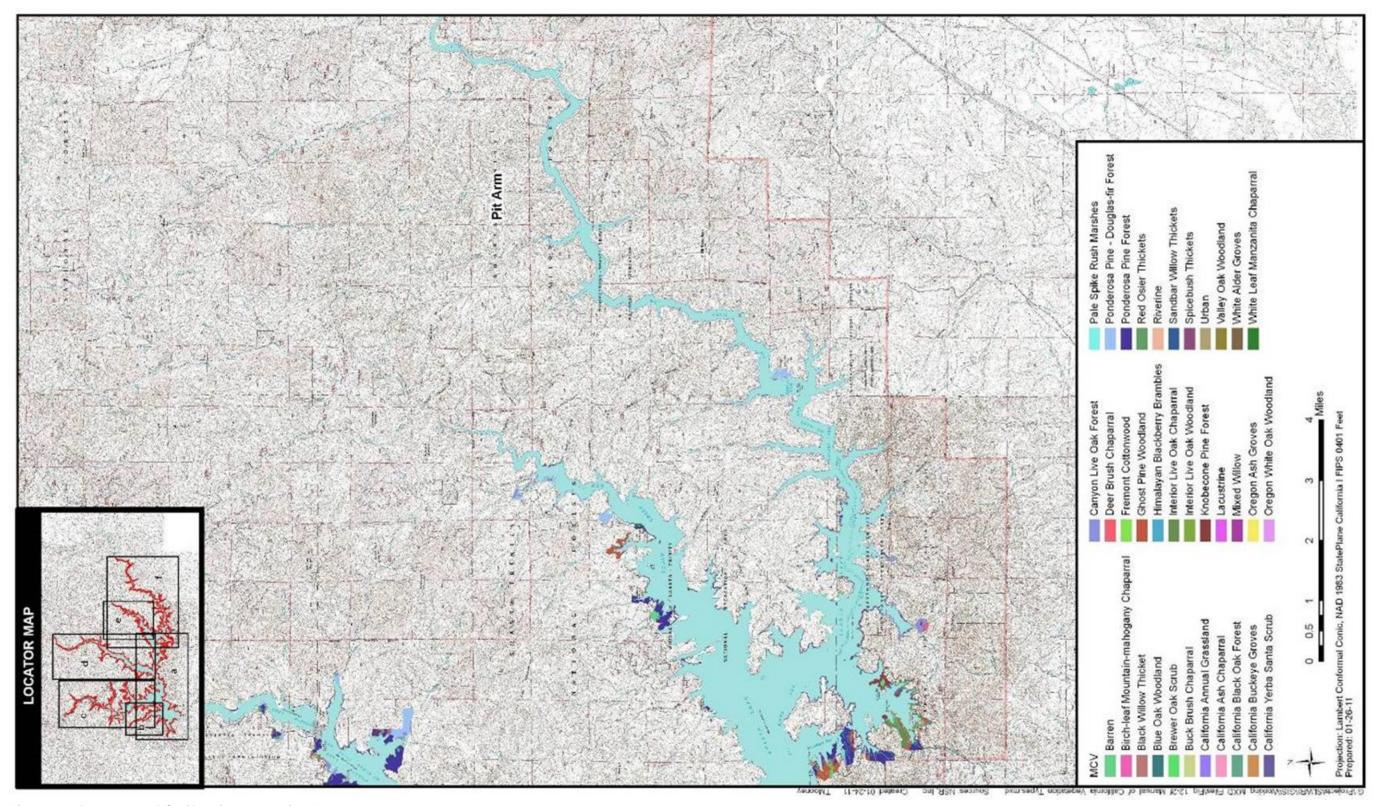


Figure 1-2f. Manual of California Vegetation Types

Shasta Lake Water Resources Investigation Biological Resources Appendix – Botanical Resources and Wetlands Technical Report
This page left blank intentionally.

Barren Barren habitat consists mainly of nonvegetated man-made features. Barren habitat is scattered throughout the Shasta Lake and vicinity portion of the primary study area, including boat ramps, parking lots, and roads. Other barren habitats are a large gravel plain feature at the confluence of Butcher Creek and Shasta Lake (Main Body) and a sealed riprap feature adjacent to Interstate 5 (I-5) near the upper Sacramento Arm and Shasta Lake confluence. Vegetation is usually not present, although sparse opportunistic grasses/forbs or weedy species may occur.

Birch Leaf Mountain-Mahogany Chaparral Birch-leaf mountain-mahogany chaparral is a relatively common associate species in many chaparral and woodland plant series types. As a plant series, birch-leaf mountain-mahogany occurs in the Shasta Lake and vicinity portion of the primary study area along the upper McCloud and Sacramento arms. These sites are located on floodplain terraces and are characterized as moderate to dense chaparral stands dominated by birch-leaf mountain-mahogany (Cercocarpus betuloides), with occasional buck brush (Ceanothus cuneatus), poison oak (Toxicodendron diversilobum), western redbud (Cercis occidentalis), yerba santa (Eriodictyon californicum), and Brewer oak (Q. garryana var. breweri).

Black Willow Thicket Although commonly associated with willow and other riparian plant series types, black willow thicket is uncommon in the Shasta Lake and vicinity portion of the primary study area. This plant series is dominated by black willow (Salix gooddingii), with spicebush (Calycanthus occidentalis), rushes (Juncus spp.), and California grape (Vitis californica). It occurs at only two locations in the Shasta Lake and vicinity portion of the primary study area, one along the Sacramento Arm and the other in the Jones Valley area (Pit Arm).

Blue Oak Woodland The blue oak plant series occurs mainly as small inclusions within other more prevalent plant series types; however, moderate-sized stands also occur. This plant series occurs at scattered locations along the Main Body, McCloud Arm, and Pit Arm and is characterized by open to moderate woodlands dominated by blue oak (Quercus douglasii). Associated tree species include occasional interior live oak (Q. wislizenii var. wislizenii) and gray pine (Pinus sabiniana). The shrub layer is open or absent, and a moderate to dense forb layer dominates the understory.

Brewer Oak Scrub The Brewer oak plant series consists of moderate to very dense stands of Brewer oak, the shrub form of Oregon white oak (*Q. garryana* var. garryana). This plant series type is widespread throughout the Shasta Lake and vicinity portion of the primary study area. Brewer oak stands are often nearly pure; occasionally, however, shrub species such as poison oak, white leaf manzanita, yerba santa, buck brush, bush poppy (*Dendromecon rigida*), Fremont's silktassel (*Garrya fremontii*), deer brush (*Ceanothus integerrimus*), skunkbrush (*Rhus trilobata*), and snowdrop bush (*Styrax officinalis*) occur in association with Brewer oak.

1 Buck Brush Chaparral Buck brush chaparral occurs at scattered locations 2 throughout the Shasta Lake and vicinity portion of the primary study area. This 3 plant series is dominated by moderate to dense stands of buck brush. Associated 4 species include white leaf manzanita, poison oak, western redbud, yerba santa, 5 Brewer oak, birch-leaf mountain-mahogany, and coffeeberry (Frangula sp.). 6 California Annual Grassland California annual grassland is uncommon in 7 the Shasta Lake and vicinity portion of the primary study area, occurring only as 8 small inclusions in other more prevalent plant series types or in areas subjected 9 to previous disturbance. Dominant species include wild oat (Avena fatua), downy brome (*Bromus tectorum*), ripgut (*B. diandrus*), yellow star-thistle 10 11 (Centaurea solstitialis), squirreltail (Elymus elymoides), and European hairgrass 12 (Aira caryophyllea). 13 California Ash Chaparral California ash (Fraxinus dipetala) is a relatively common associate species in many chaparral and woodland plant series types. 14 15 As a plant series, California ash chaparral occurs in the Shasta Lake and vicinity portion of the primary study area at several locations along the McCloud Arm. 16 This plant series is characterized as a moderate to dense chaparral stand 17 dominated by California ash, with occasional birch-leaf mountain-mahogany, 18 buck brush, poison oak, western redbud, yerba santa, and Brewer oak. 19 20 California Black Oak The black oak series is characterized by moderate to 21 dense stands of California black oak (Quercus kelloggii). This plant series is relatively common throughout the Shasta Lake and vicinity portion of the 22 primary study area. Understory associates include white leaf manzanita 23 (Arctostaphylos viscida), poison oak, snowdrop bush (Styrax officinalis), and 24 buck brush. The ground layer is open to dense and is dominated by various 25 26 grasses and forbs. 27 California Buckeye Groves Although a common associate in many plant series types in the Shasta Lake and vicinity portion of the primary study area, 28 29 California buckeye groves are uncommon as a plant series type. This plant series is dominated by California buckeye (Aesculus californica). Associated 30 31 species include poison oak, Brewer oak, buck brush, and various grasses and 32 forbs. It occurs at only several scattered locations in the Sacramento Arm, 33 McCloud Arm, and Pit Arm. 34 California Yerba Santa Scrub California yerba santa scrub is a relatively 35 common associate species in many chaparral and woodland plant series types. California yerba santa is a pioneer species that readily responds to various 36 disturbances and wildfire. As a plant series, California yerba santa scrub occurs 37 38 in the Shasta Lake and vicinity portion of the primary study area at two general locations subject to recent wildfire: the Dry Creek area (Main Body) and the 39 40 Jones Valley area (Pit Arm). This plant series is characterized as moderate to dense chaparral stands dominated by California yerba santa, with occasional 41

1 shrub interior live oak, shrub canyon live oak, buck brush, poison oak, western 2 redbud, and Brewer oak. 3 Canyon Live Oak Forest The canyon live oak plant series is characterized by 4 moderate to dense stands of canyon live oak (Quercus chrysolepis). This plant 5 series is relatively common throughout the Shasta Lake and vicinity portion of the primary study area. Associated tree species include occasional California 6 7 black oak. Understory associates include white leaf manzanita and poison oak. 8 The ground layer is open to moderate and is dominated by various grasses and 9 forbs. 10 Deer Brush Chaparral Deer brush chaparral is a relatively common associate 11 in chaparral and forest plant series types in the Shasta Lake and vicinity portion of the primary study area; however, deer brush is uncommon in the study area 12 as a plant series type. This plant series is dominated by deer brush. It occurs at 13 several scattered locations along the Main Body, McCloud Arm, and Pit Arm. 14 Fremont Cottonwood Forest In the Shasta Lake and vicinity portion of the 15 primary study area, Fremont cottonwood forest is an uncommon plant series 16 type that occurs as single stands of trees along small portions of the upper 17 Sacramento Arm and the Pit Arm. The dominant species is Fremont cottonwood 18 19 (Populus fremontii). 20 Ghost (Gray) Pine The ghost pine plant series occurs in all parts of the Shasta 21 Lake and vicinity portion of the primary study area except along the Big 22 Backbone Arm. This plant series type is characterized by open to moderate stands of gray pine. Associated species include blue oak, canyon live oak, 23 interior live oak, and California black oak. Shrub species are moderate to dense 24 25 and include white leaf manzanita, western redbud, buck brush, Brewer oak, poison oak, and yerba santa. 26 27 Himalayan Blackberry Brambles Himalayan blackberry (Rubusarmeniacus) is a common associate in many riparian plant series and in various other plant 28 29 series with mesic microhabitats and/or previous disturbance. As a plant series, 30 Himalayan blackberry brambles occur in portions of the Dry Creek (Main Body) and Jones Valley (Pit Arm) areas recently disturbed by wildfire. This 31 32 plant series occurs in and along drainage and stream features and is characterized as dense thickets of Himalayan blackberry. Associated species 33 include spicebush, willow, and rushes. 34 35 Interior Live Oak Chaparral In the Shasta Lake and vicinity portion of the primary study area, the interior live oak chaparral plant series is relatively 36 37 uncommon, occurring mainly along the Sacramento Arm. However, this plant series also occurs at scattered locations along the Main Body, the McCloud 38 39 Arm, and the Pit Arm. This plant series is dominated by moderate to dense 40 stands of the shrub form of interior live oak. Associated species include Brewer oak, white leaf manzanita, poison oak, and buck brush. 41

1 Interior Live Oak Woodland The interior live oak woodland plant series is 2 uncommon in the Shasta Lake and vicinity portion of the primary study area. It 3 occurs in several small areas along the Sacramento Arm, the Pit Arm, the 4 McCloud Arm, and the Main Body. 5 Knobcone Pine Forest The knobcone pine forest plant series consists of open to dense knobcone pine (Pinus contorta) stands. This plant series is scattered 6 7 throughout all portions of the Shasta Lake and vicinity portion of the primary 8 study area. Knobcone pine forest often occurs at locations characterized by disturbances, including historic mining activities and past or recent wildfires. 9 Dominant species include knobcone pine, with occasional canyon live oak, 10 11 California black oak, ponderosa pine (*Pinus ponderosa*), and gray pine. The shrub layer is moderate to dense and is dominated by white leaf manzanita and 12 poison oak. The ground layer varies and is dominated by various grasses and 13 14 forbs. 15 Lacustrine Lacustrine habitat consists of the area regularly inundated by Shasta Lake (i.e., areas at and below the 1,070-foot elevation). Most of this area 16 17 is barren of vegetation and is characterized as exposed soil and/or rock. Portions of the lacustrine habitat do support vegetation, including woody riparian species 18 such as black willow, button willow (Cephalanthus occidentalis), Fremont 19 20 cottonwood, and various grasses and forbs, during draw-down periods. 21 Mixed Willow Mixed willow is the most common willow plant series type in the Shasta Lake and vicinity portion of the primary study area and occurs 22 throughout the entire area. Dominant species include red willow (Salix 23 laevigata), black willow, shining willow (S. lasiandra), arroyo willow (S. 24 lasiolepis), and narrowleaf willow (S. exigua). 25 26 Oregon Ash Groves Oregon ash groves are an uncommon plant series type in 27 the Shasta Lake and vicinity portion of the primary study area. This type occurs along the upper McCloud Arm and is dominated by open to moderate stands of 28 29 Oregon ash (Fraxinus latifolia) with willow, California grape, mock orange, 30 brickellbush (Brickellia sp.), and poison oak. 31 Oregon White Oak Woodland The Oregon white oak woodland plant series is 32 uncommon in the Shasta Lake and vicinity portion of the primary study area and occurs as small inclusions in other more prevalent plant series types. This 33 34 plant series is characterized by open to moderate woodlands dominated by 35 Oregon white oak. Associated tree species include occasional canyon live oak, blue oak, and California black oak. The shrub layer is open or absent, and a 36 moderate to dense forb layer dominates the understory. 37 38 Pale Spike Rush Marshes Pale spike rush is an uncommon plant series in the 39 Shasta Lake and vicinity portion of the primary study area; it is known to occur 40 only in a portion of one relocation area near Lakehead (Sacramento Arm). This plant series is characterized as a seasonal wetland dominated by a complex of 41

1 annual and perennial upland and wetland plant species. Dominant species 2 include pale spike rush (*Eleocharis macrostachya*), jointed coyote-thistle 3 (Eryngium articulatum), pennyroyal (Mentha pulegium), panic grass (Panicum 4 acuminatum), iris-leaf rush (Juncus xiphioides), sedges (Carex spp.), rushes, 5 poison oak, white leaf manzanita, western choke-cherry (*Prunus virginiana*), 6 interior rose (Rosa woodsii), and Himalayan blackberry. 7 Ponderosa Pine-Douglas-Fir Ponderosa pine-Douglas-fir is the second-mostcommon conifer plant series type in the Shasta Lake and vicinity portion of the 8 9 primary study area, occurring everywhere except along the Big Backbone Arm. This plant series is characterized by open to dense conifer stands dominated by 10 11 Douglas-fir (*Pseudotsuga menziesii*) and ponderosa pine. Associated species include occasional sugar pine (P. lambertiana), incense cedar (Calocedrus 12 decurrens), canyon live oak, and California black oak. Associated understory 13 14 species vary and include Pacific dogwood (Cornus nuttallii), mock orange (*Philadelphus lewisii*), poison oak, snowdrop bush, and white leaf manzanita. 15 The ground layer is open to moderate and is dominated by various grasses and 16 17 forbs. 18 Ponderosa Pine Ponderosa pine is the most common conifer plant series type in the Shasta Lake and vicinity portion of the primary study area and is scattered 19 20 throughout all portions of the area. This plant series is characterized by open to 21 dense conifer stands dominated by ponderosa pine. Associated species include occasional Douglas-fir, sugar pine, incense cedar, canyon live oak, and 22 23 California black oak. Associated understory species vary and include redbud, 24 buck brush, mock orange, poison oak, snowdrop bush, and white leaf 25 manzanita. The ground layer is open to moderate and is dominated by various grasses and forbs. 26 27 Red Osier Thickets Red osier is a common associate in many riparian plant 28 series types in the Shasta Lake and vicinity portion of the primary study area. 29 As a plant series, red osier thickets are an uncommon plant series type. In the vicinity of Shasta Lake, red osier thickets are found along the upper McCloud 30 31 Arm. Dominant species include red osier (Cornus stolonifera), brown dogwood 32 (C. glabrata), mock orange, spicebush, and California grape. *Riverine* Riverine habitat includes the free-flowing portions of the larger 33 34 Shasta Lake tributaries occurring in the Shasta Lake and vicinity portion of the 35 primary study area. The riverine habitat is highly variable and ranges from moderate, low-gradient to steep, well-confined stream reaches. 36 37 Sandbar Willow Thickets Sandbar willow thicket is an uncommon plant series 38 that occurs at one location each along the McCloud Arm and the Squaw Creek 39 Arm. Dominant species include narrowleaf willow, with occasional red willow,

black willow, shining willow, and arroyo willow.

1 Spicebush Thickets Spicebush is a common associate in many riparian plant 2 series types in the Shasta Lake and vicinity portion of the primary study area. 3 As a plant series, spicebush thickets are an uncommon plant series type. This 4 plant series occurs at several locations along the McCloud Arm. Dominant 5 species include spicebush, red osier, mock orange, and California grape. 6 Urban Urban habitat consists of various man-made features scattered 7 throughout the Shasta Lake and vicinity portion of the primary study area, 8 including resorts and a portion of the visitor center complex at Shasta Dam. These features are typically a combination of various buildings, pavement areas 9 10 with manicured landscaping, and lawns. 11 Valley Oak Woodland Valley oak woodland is an uncommon plant series and 12 occurs at two small locations in the Lakehead area (Sacramento Arm). Dominant species include valley oak (Quercus lobata) with white leaf 13 manzanita, redbud, poison oak, and various grasses and forbs. 14 White Alder Groves The white alder plant series occurs in the riparian 15 vegetation found in drainages throughout the Shasta Lake and vicinity portion 16 of the primary study area. This plant series is characterized as narrow bands of 17 vegetation occurring in and along the margins of rivers, streams, or other 18 19 drainages. Dominant species include white alder (Alnus rhombifolia) with 20 occasional Oregon ash, red osier, big-leaf maple (Acer macrophyllum), narrowleaf willow, red willow, shining willow, and arroyo willow. Associated 21 22 shrubs include spicebush, mock orange, California blackberry (*Rubus ursinus*), mugwort (Artemisia douglasiana), ninebark (Physocarpus capitatus), and 23 western azalea (Rhododendron occidentale). Common lianas include California 24 grape, pipevine (Aristolochia californica), greenbriar (Smilax californica), and 25 virgin's bower (Clematis ligusticifolia). The ground layer is open to dense and 26 27 is dominated by sedges with various grasses and forbs. White Leaf Manzanita Chaparral White leaf manzanita is the most common 28 29 chaparral plant series type in the Shasta Lake and vicinity portion of the primary 30 study area and is scattered throughout all portions of the area. The dominant 31 species is white leaf manzanita. Associated species include occasional common manzanita (A. manzanita), western redbud, buck brush, deer brush, poison oak, 32 33 birch-leaf mountain-mahogany, interior live oak (shrub form), Fremont's 34 silktassel, bush poppy, yerba santa, and Brewer's oak. 35 Upper Sacramento River (Shasta Dam to Red Bluff) Vegetation within the Sacramento River Valley includes a variety of both upland and lowland plant 36 communities, including a number of communities that are considered sensitive. 37 38 Plant community names and descriptions used in this report are based primarily on the Preliminary Descriptions of the Terrestrial Natural Communities of 39 40 California (Holland 1986). Additional plant community information was 41 obtained from A Manual of California Vegetation (Sawyer and Keeler-Wolf 1995), A Guide to Wildlife Habitats of California (Mayer and Laudenslayer 42

1988), and the Shasta Lake Water Resources Investigation Initial Alternatives Report (Reclamation 2004). Also, for each plant community, the corresponding Natural Community Conservation Plan (NCCP) habitat type of the Multi-Species Conservation Strategy (MSCS) for the CALFED Bay-Delta Program (CALFED) (2000a) is noted. The plant communities present in the primary study area between Shasta Dam and RBPP are grouped into common and sensitive communities, and the relevant aspects of their ecology are discussed. These descriptions are generally applicable to the extended study area as well.

Common Plant Communities Common plant communities present within the primary study area include annual grassland, chaparral, and agricultural lands. The upper banks along steep-sided, bedrock constrained segments of the Sacramento River and its tributaries are characterized primarily by upland communities including blue oak woodland, foothill pine—oak woodland, and chaparral. These segments occur primarily between Shasta Dam and Redding.

Annual Grassland Annual grassland is an herbaceous plant community characterized by a dense cover of nonnative annual grasses with numerous species of nonnative annual forbs, as well as native wildflowers. Typical grass species include bromes (Bromus diandrus, B. hordeaceus, and B. madritensis ssp. rubens), wild oat (Avena fatua), foxtail barley (Hordeum murinum ssp. leporinum), medusahead (Elymus caput-medusae), and Italian ryegrass (Festuca perennis). Common nonnative forbs include vetches (Vicia spp.), filarees (Erodium spp.), and clovers (Trifolium spp.). Native wildflowers such as California poppy (Eschscholzia californica), frying pans (Eschscholzia lobbii), California goldfields (Lasthenia californica), Fremont's tidy-tips (Layia fremontii), rusty popcorn flower (Plagiobothrys nothofulvus), and Fitch's tarweed (Centromadia fitchii) are also a common component of the annual grassland community. This plant community occurs in openings and disturbed areas and also characterizes the understory of the woodland plant communities. Annual grassland corresponds to the MSCS NCCP habitat "grassland."

Although the annual grasslands of the Central Valley and surrounding foothills are dominated by a small number of nonnative annual grasses, this natural community includes a large number of species, particularly species with an annual life history, both natives and nonnatives. These species differ substantially in the timing and duration of germination, growth, and reproduction. As a consequence, grassland structure and species composition vary substantially both throughout the growing season and from year to year. In response to annual patterns of temperature and rainfall, grassland structure and species composition also varies from one year to the next.

Chaparral Chaparral communities are characterized by dense cover of drought-tolerant shrubs, generally 6–12 feet tall. This plant community typically occurs on dry, rocky, thin-soiled slopes that are often steep and have southern aspects. Chaparral communities in the primary study area are typically dominated by common manzanita or buckbrush and have only a sparse

herbaceous layer. Chaparral communities in the extended study area may be dominated by any one of several species of manzanita or ceanothus, or may be dominated by other species such as chamise (*Adenostoma fasciculatum*), scrub oak (*Quercus dumosa*), or interior live oak. Chaparral communities are within the MSCS habitat type "upland scrub."

The dynamics of chaparral are closely related to fire. Because the crowns of chaparral shrubs are at or within several feet of the ground surface, they are killed by fire. However, many chaparral shrubs produce new stems from their stem bases. These "sprouters" and a number of nonsprouting species (of both shrubs and herbaceous species) also have a soil seedbank of dormant seed that are stimulated to germinate following fire. Following fire, sprouts and seedlings rapidly restore the shrub layer, which after reforming changes in structure and species composition much more slowly than during the first decade following a fire.

Agricultural Lands Much of the land within the Sacramento River Valley has been converted to agricultural uses. A variety of crops are cultivated in the fertile floodplain soils between Redding and Red Bluff, including irrigated row and field crops (e.g., rice, beans, melons, and alfalfa) and orchards and vineyards (e.g., grapes, walnuts, almonds, and grapes). Vegetation on the edges of agricultural fields is typically dominated by invasive annual grasses and forbs such as ripgut brome (*Bromus diandrus*), wild oats, Italian ryegrass, wild radish (*Raphanus sativus*), and field bindweed (*Convolvulus arvensis*). MSCS habitats include a "seasonally flooded agricultural land" category that includes any agricultural land that requires at least 1 week of flooding as a management practice. The MSCS does not include any habitat types for other agricultural lands.

These lands go through frequent, often seasonal cycles of tillage, seedbed preparation, seeding, crop growth, and harvesting, with applications of irrigation water, fertilizers, pesticides, and herbicides. Consequently, they progress from exposed soil to formation of a uniform, low, layer of herbaceous plants (dominated by a single species), to disturbance of the herbaceous layer and the underlying soil. The vegetation is low (1 foot to several feet high), uniform in structure, and except for irrigated pastures, generally of a single crop species and associated weeds.

Sensitive Plant Communities Sensitive plant communities include those that are of special concern to resource agencies or are afforded specific consideration through the California Environmental Quality Act (CEQA), Section 1602 of the California Fish and Game Code, Section 404 of the Federal Clean Water Act (CWA), and the State's Porter-Cologne Water Quality Control Act (Porter-Cologne Act), as discussed under "Regulatory Framework" below. Sensitive natural communities may be of special concern to these agencies and conservation organizations for a variety of reasons, including their locally or regionally declining status, or because they provide important habitat to

common and special-status species. Many of these communities are tracked in the California Department of Fish and Wildlife's (CDFW, formerly known as California Department of Fish and Game [CDFG]) CNDDB, a statewide inventory of the locations and conditions of the state's rarest plant and animal taxa and vegetation types. Many riparian and wetland plant communities occurring in the primary study area are considered sensitive by regulatory agencies. In addition, valley oak woodland is identified as a sensitive natural community by CDFW, and CEQA requires counties to consider treat all oak woodlands as sensitive communities. (Oak trees present in the study area also may be eligible for protection under local ordinances.) In the primary study area, in addition to the oak woodland, riparian, and wetland communities described above, sensitive natural communities include waters of the United States, including wetlands and navigable waters, which are subject to U.S. Army Corps of Engineers (USACE) jurisdiction. Potential waters of the United States in the primary study area include wetland communities and several named sloughs, canals, and irrigation ditches.

Figures 1-3a through 1-3j map the potential locations of sensitive plant communities along the Sacramento River from Shasta Dam to RBPP.

Oak Woodlands Oak woodlands present in the primary study area include blue oak woodland, blue oak savanna, foothill pine—oak woodland, and valley oak woodland.

Blue Oak Woodland Blue oak woodland is a broadleaved deciduous woodland plant community. The understory varies from grassy to shrubby. This plant community is dominated by blue oak (Quercus douglasii), but other oaks, including canyon live oak (Q. chrysolepis) and interior live oak (Q. wislizeni), are also typically present, as well as foothill pine (Pinus sabiniana). Common understory shrubs include common manzanita (Arctostaphylos manzanita ssp. manzanita), buckbrush (Ceanothus cuneatus), toyon (Heteromeles arbutifolia), redberry buckthorn (Rhamnus crocea), and poison oak (Toxicodendron diversilobum). Blue oak woodland occurs in valley uplands and on gentle to steep slopes with shallow, rocky, infertile soils that are moderately to excessively drained. Blue oak woodland is a community within the MSCS habitat type "valley/foothill woodland and forest."

Blue Oak Savanna Blue oak savanna is a broadleaved deciduous plant community characterized by an open tree canopy (typically less than 10 percent cover) and an understory of nonnative annual grasses and forbs interspersed with native wildflowers. The tree canopy is dominated by blue oak. Individual foothill pine trees occur occasionally in this community and patches of shrubs such as buckbrush, common manzanita, or toyon may also be present. Blue oak savanna typically occurs on south-facing slopes with thinner soils. Blue oak savanna is a community in the MSCS habitat type "valley/foothill woodland and forest."

## Shasta Lake Water Resources Investigation Biological Resources Appendix – Botanical Resources and Wetlands Technical Report

1 Foothill Pine-Oak Woodland Foothill pine-oak woodland is an evergreen 2 plant community characterized by a foothill pine-dominated tree canopy with 3 oaks including blue oak and interior live oak as subdominants. This is a moderately open woodland community with an annual grassland understory. 4 5 Shrub species including toyon, buckbrush, mountain mahogany (Cercocarpus 6 betuloides), and common manzanita are often present. Foothill pine-oak 7 woodland is widespread on east and northeast aspects. Foothill pine-oak 8 woodland is a community in the MSCS habitat type "valley/foothill woodland 9 and forest."

10

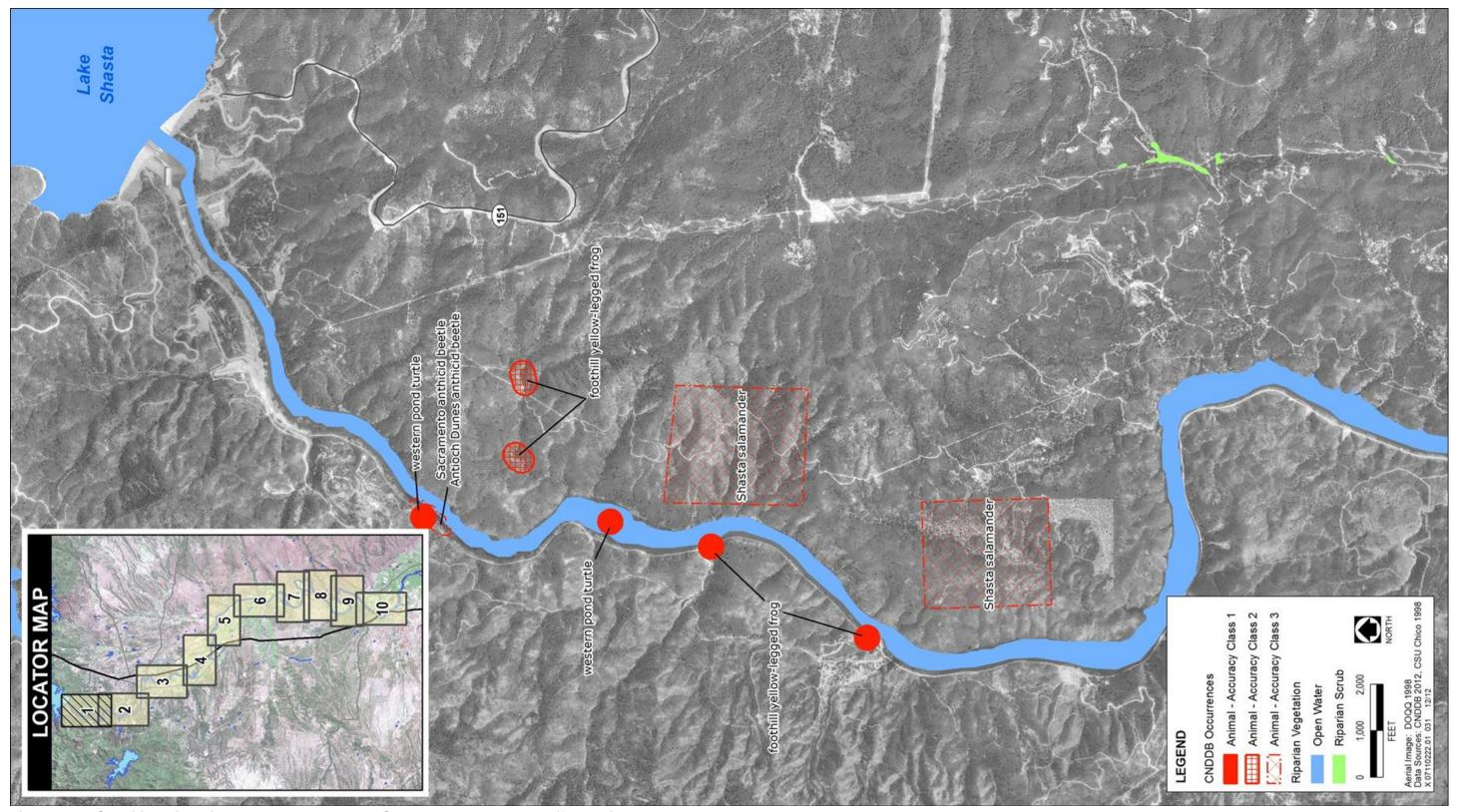


Figure 1-3a. Sensitive Biological Resources Between Shasta Dam and Red Bluff Pumping Plant

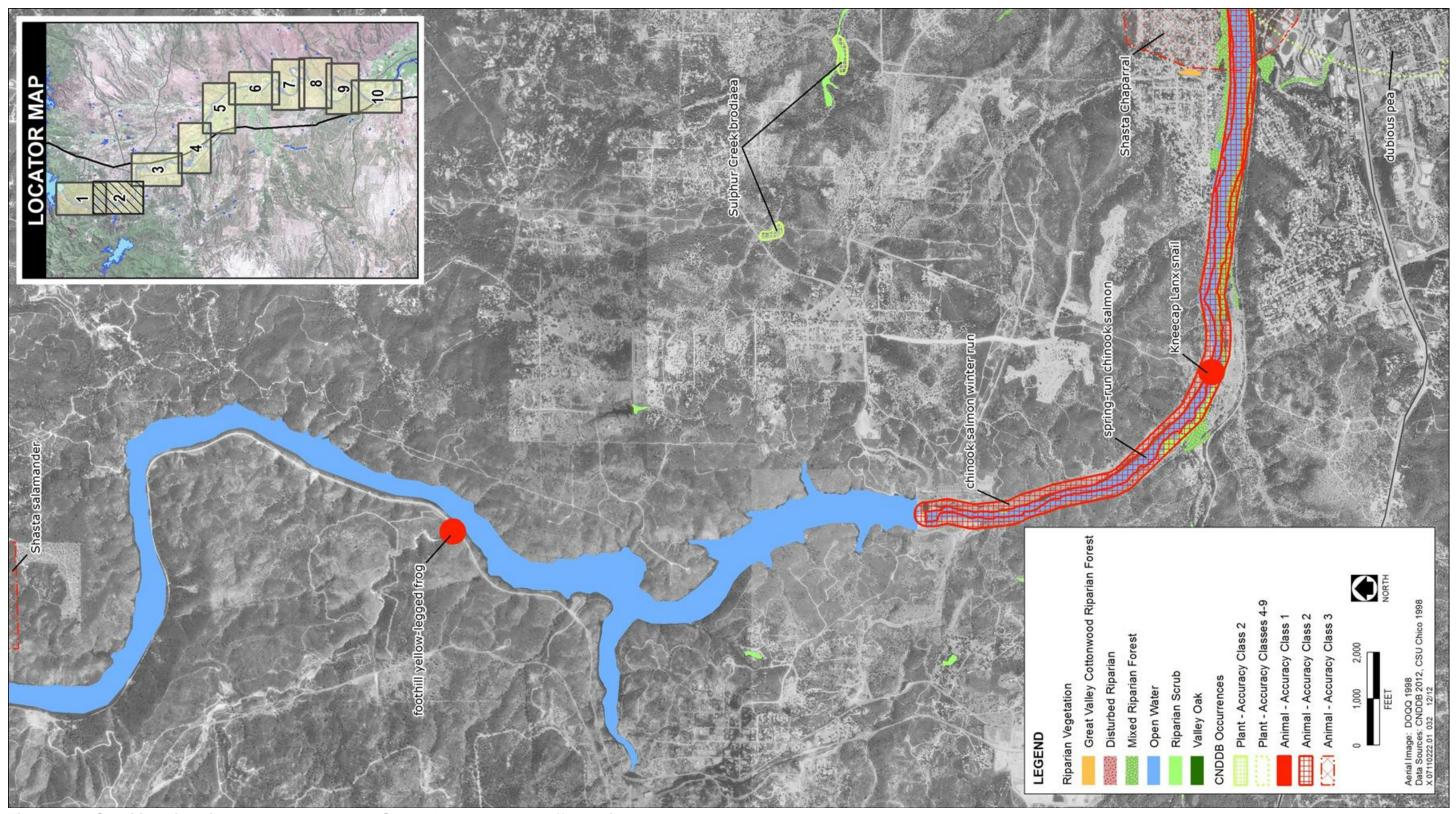


Figure 1-3b. Sensitive Biological Resources Between Shasta Dam and Red Bluff Pumping Plant

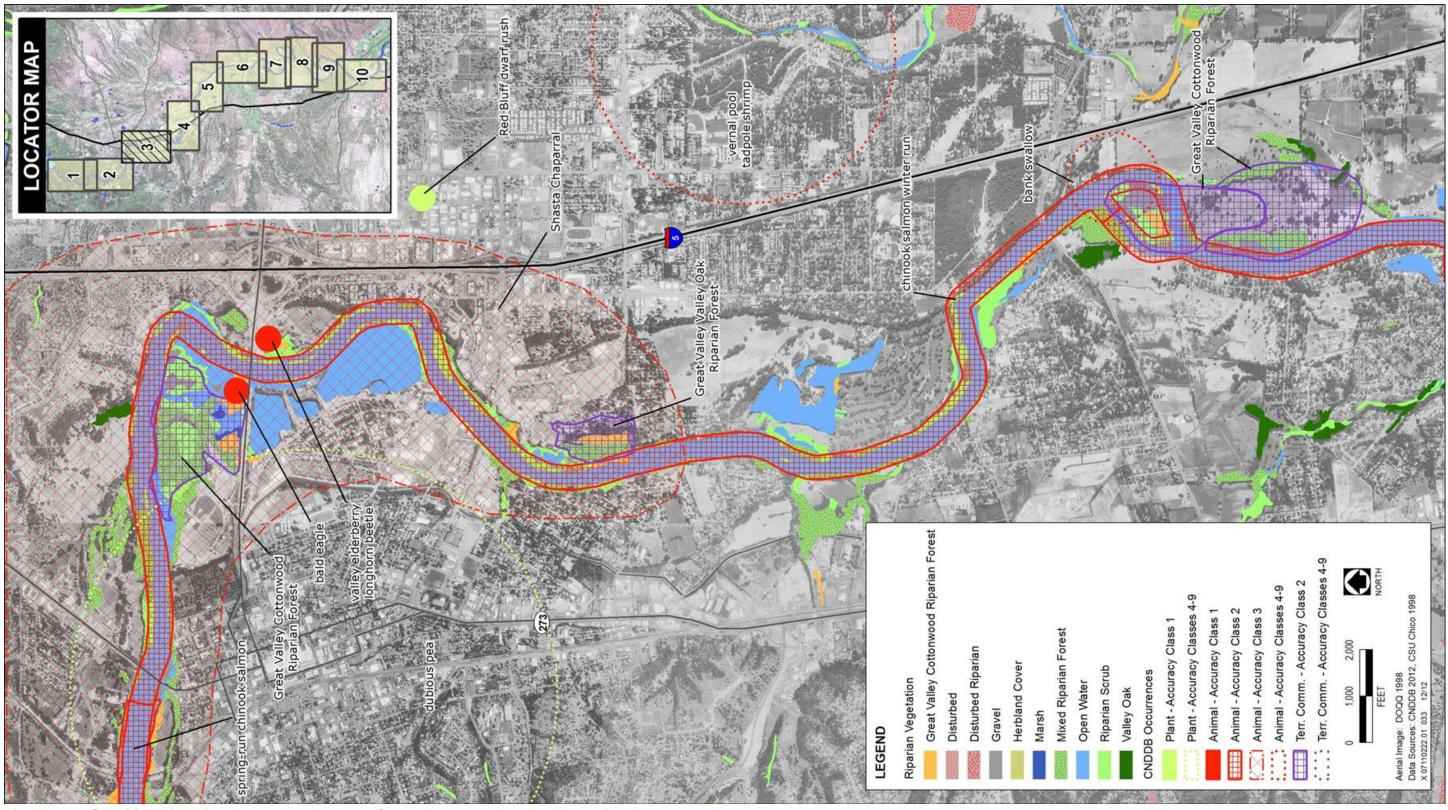


Figure 1-3c. Sensitive Biological Resources Between Shasta Dam and Red Bluff Pumping Plant

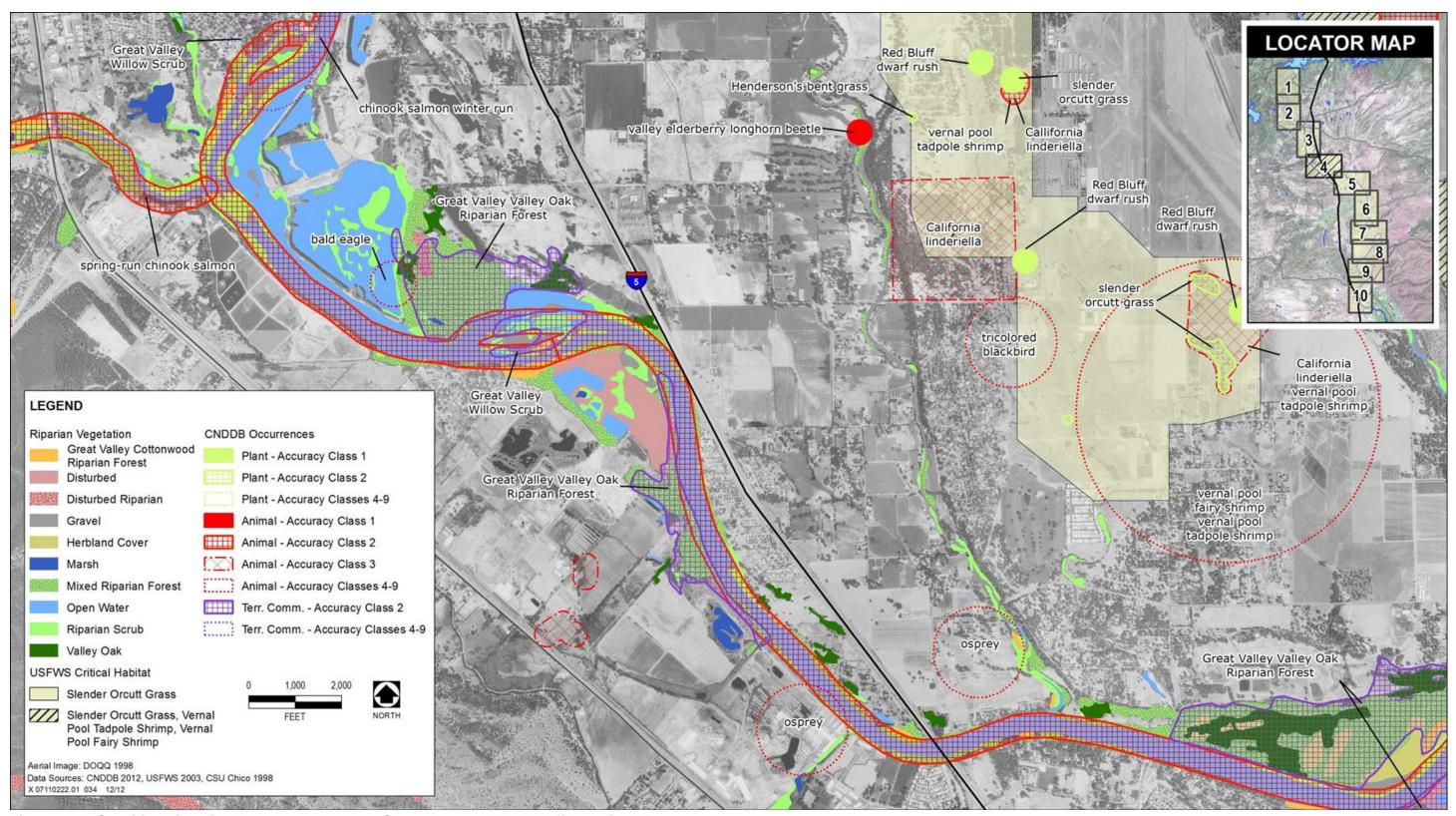


Figure 1-3d. Sensitive Biological Resources Between Shasta Dam and Red Bluff Pumping Plant

1-40 Draft – June 2013

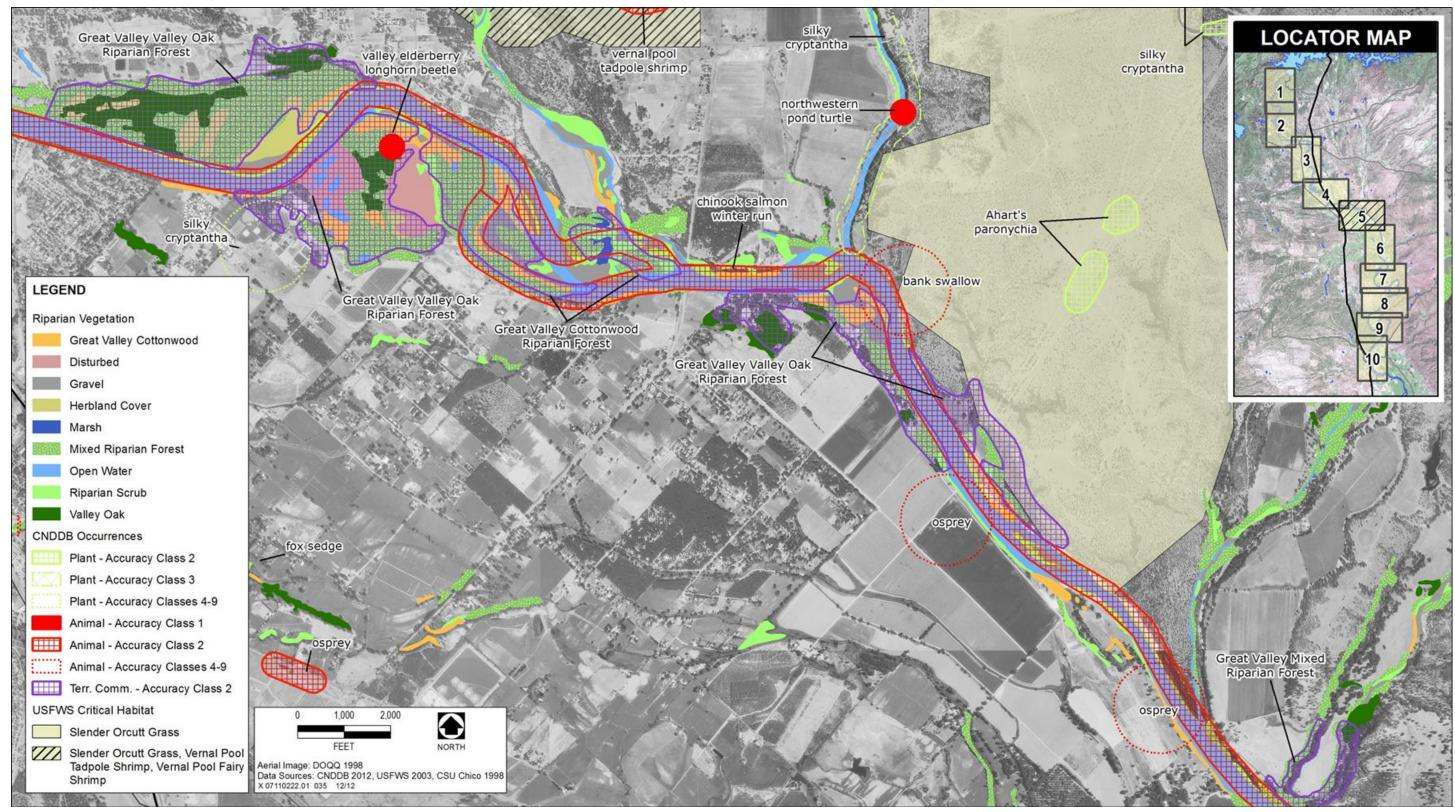


Figure 1-3e. Sensitive Biological Resources Between Shasta Dam and Red Bluff Pumping Plant

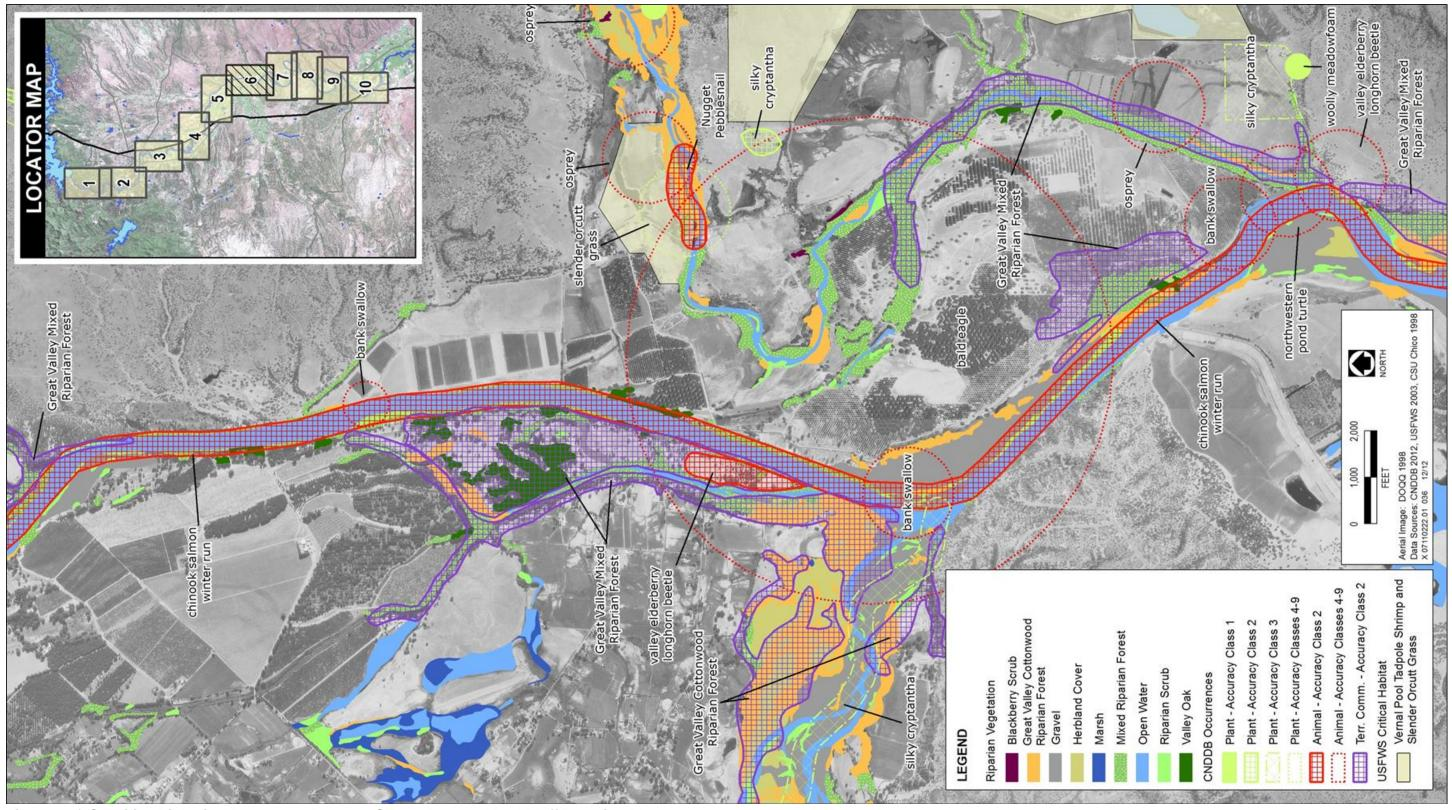


Figure 1-3f. Sensitive Biological Resources Between Shasta Dam and Red Bluff Pumping Plant

1-44 Draft – June 2013