

Plate 17. Reservoir Debris Boom – Boomstick Plan, Sections, and Details

## Shasta Lake Water Resources Investigation Engineering Summary Appendix

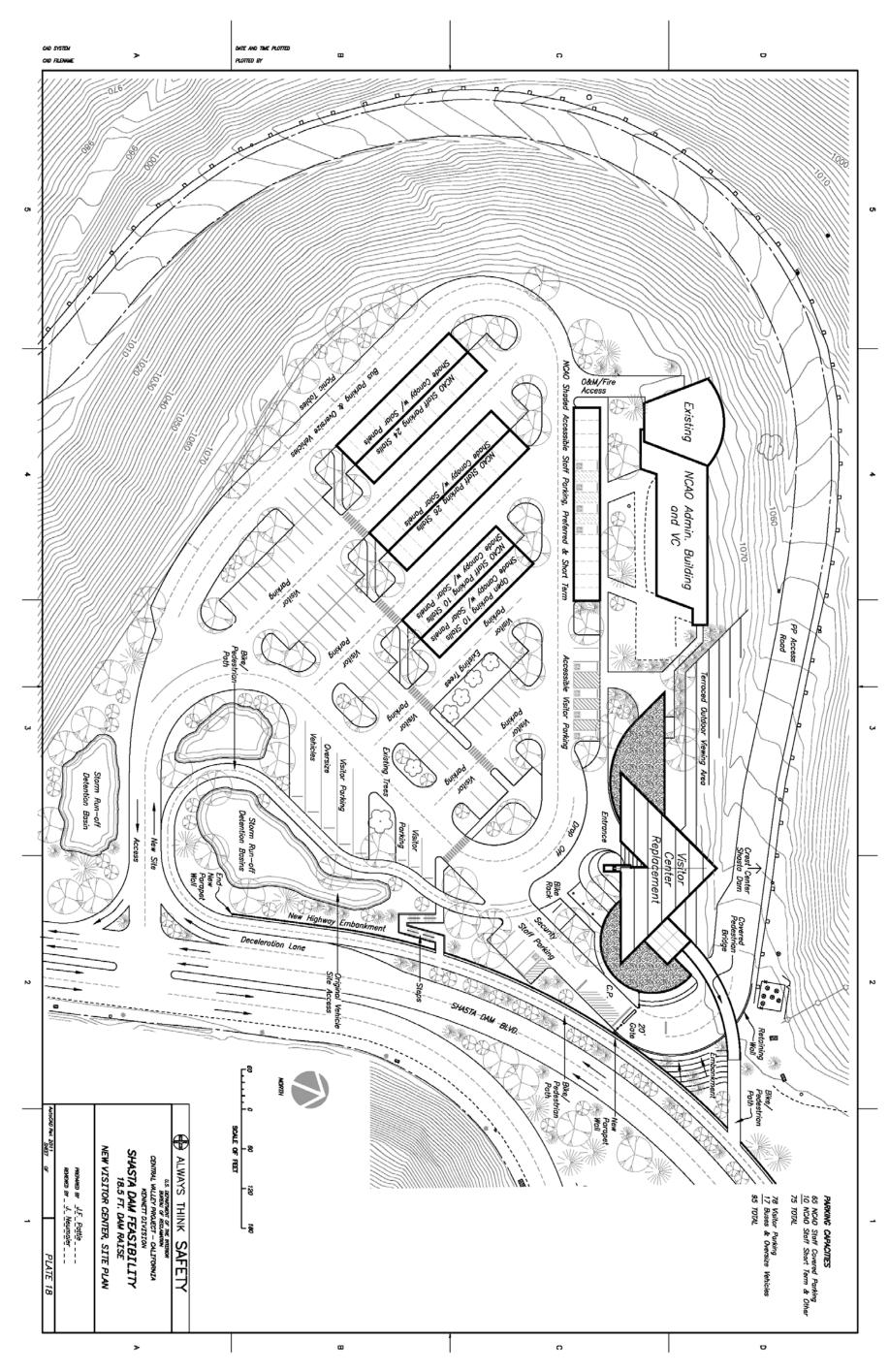


Plate 18. New Visitor Center – Site Master Plan

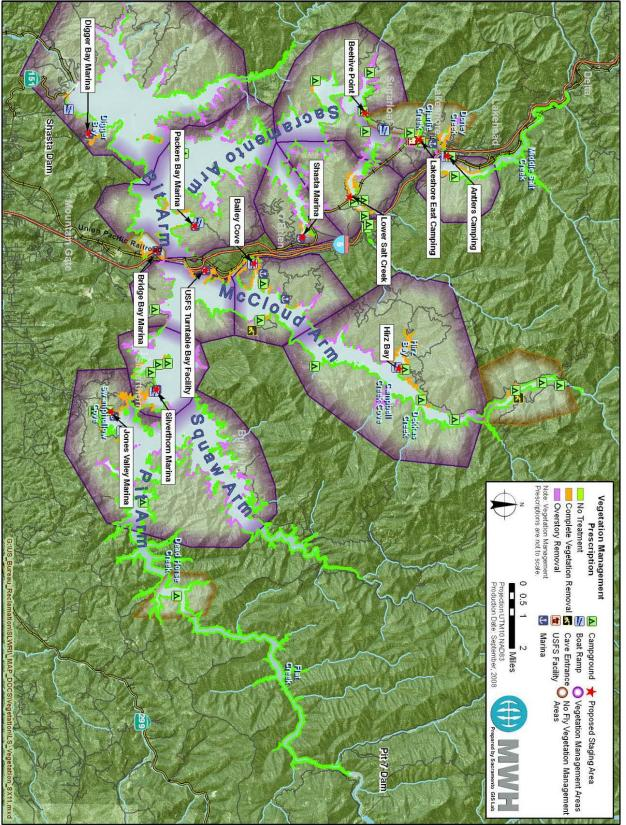


Plate 19. Vegetation Management Prescription

Shasta Lake Water Resources Investigation Engineering Summary Appendix

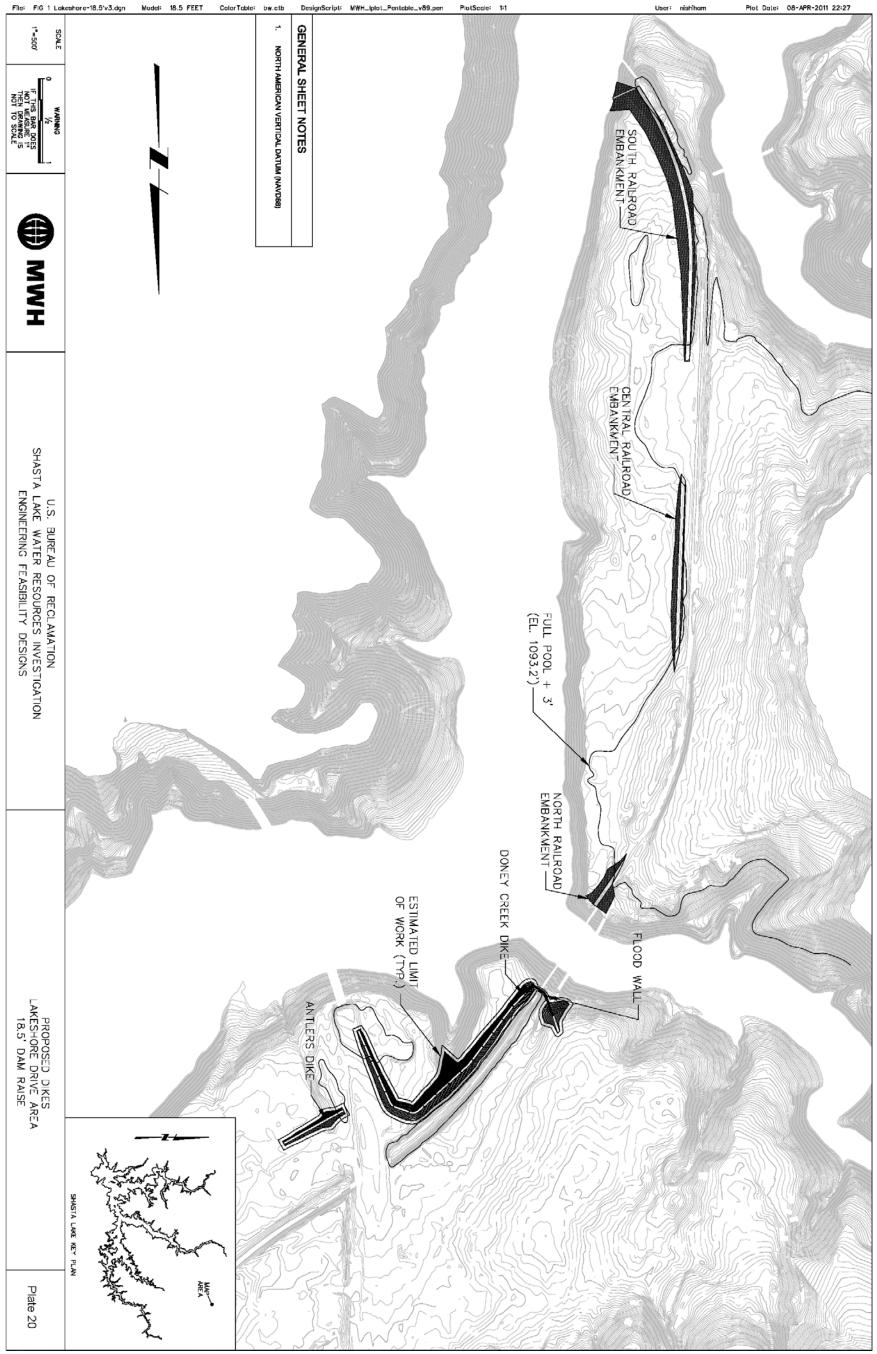


Plate 20. Proposed Dikes Lakeshore Drive Area

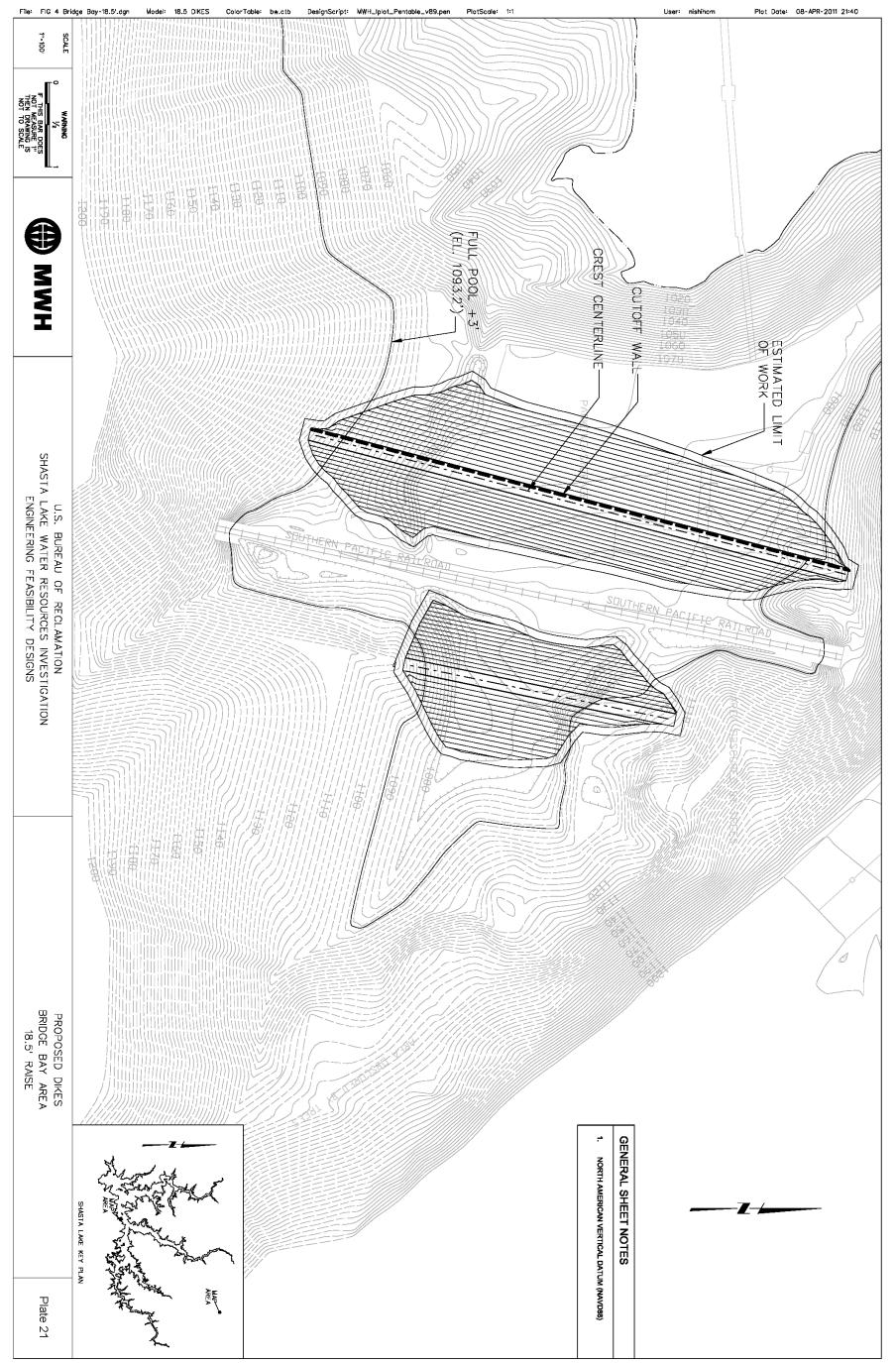
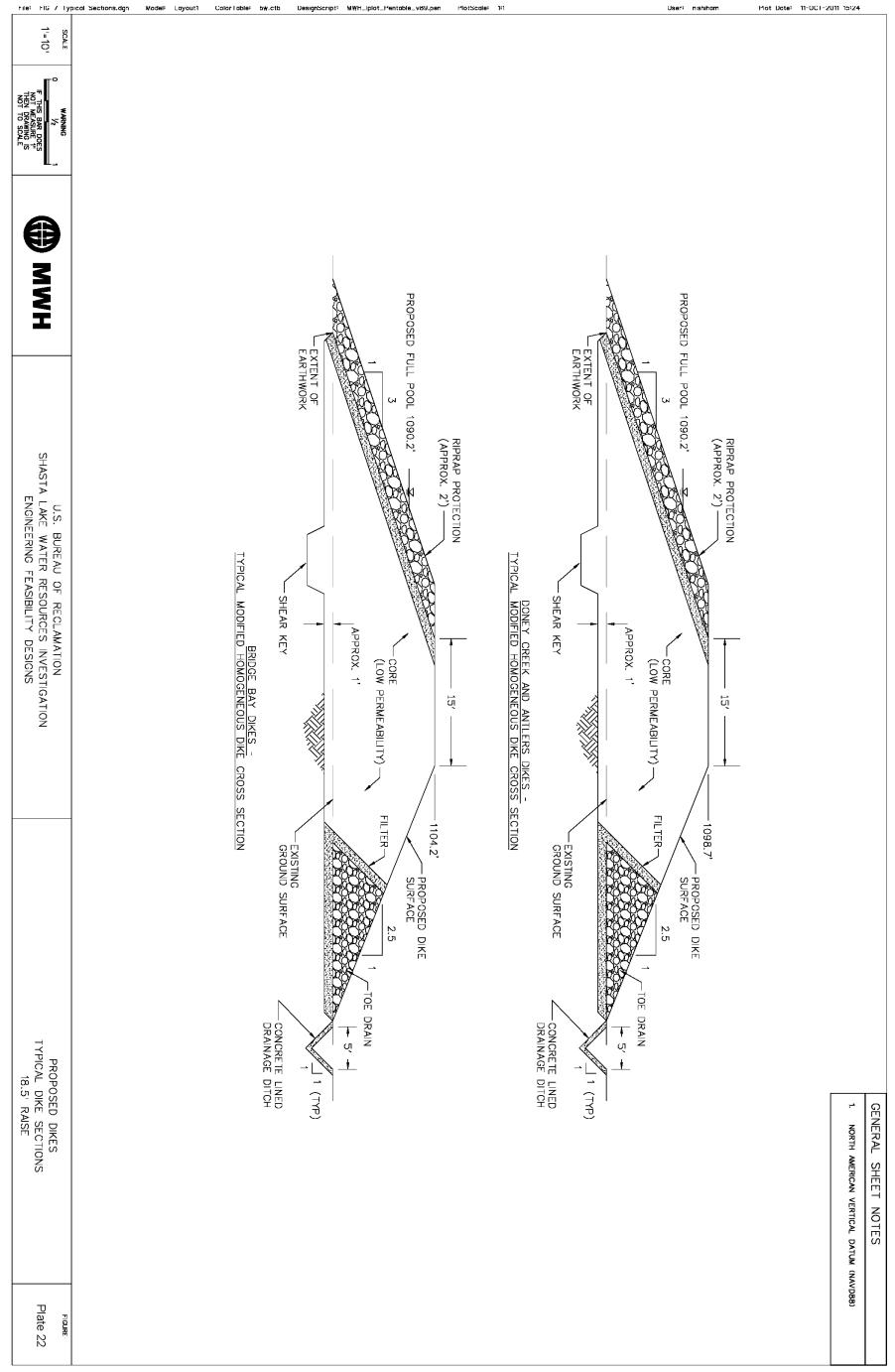


Plate 21. Proposed Dikes Bridge Bay Area

Shasta Lake Water Resources Investigation Engineering Summary Appendix



## Plate 22. Proposed Dikes Typical Cross Sections

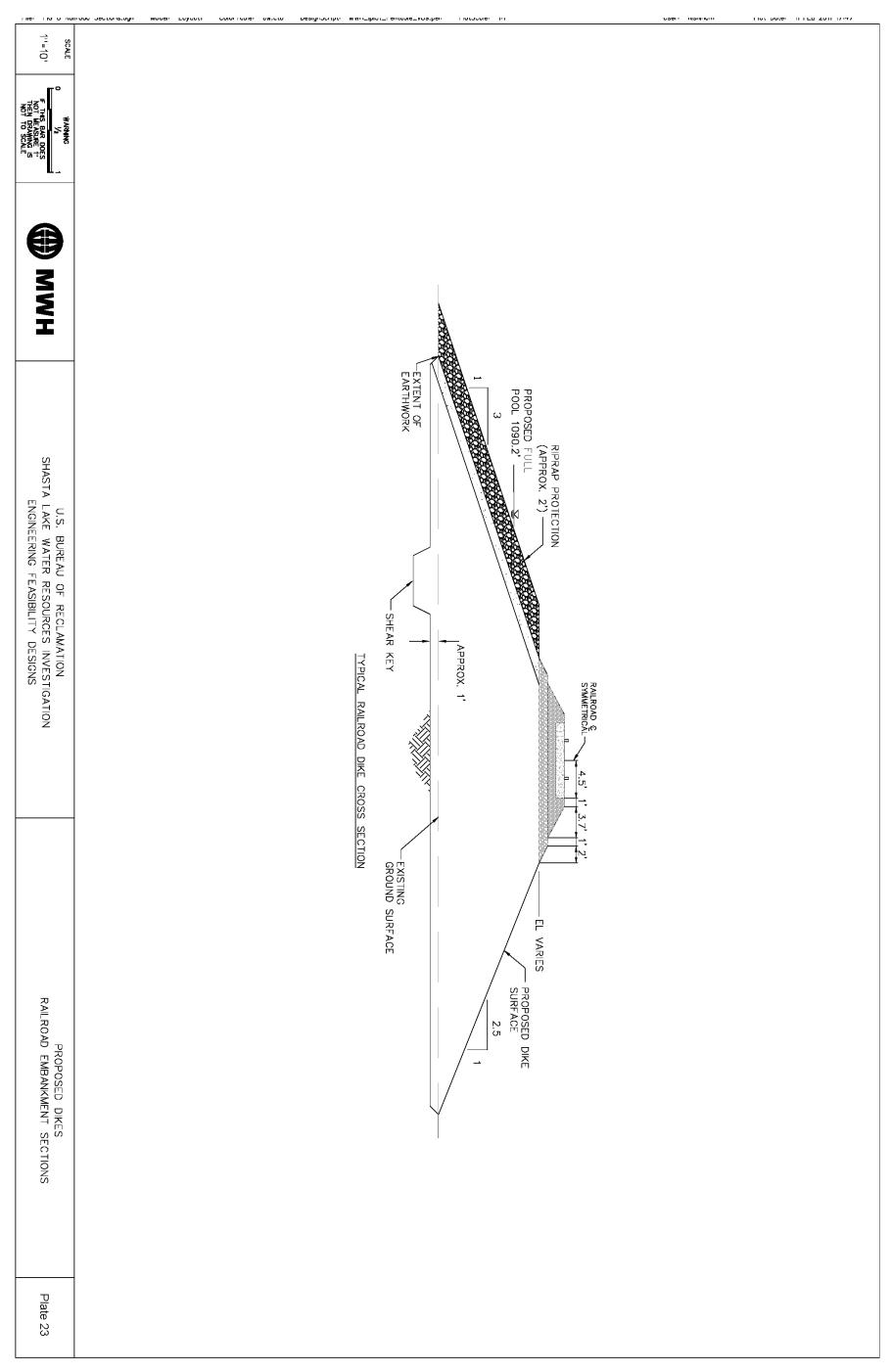


Plate 23. Proposed Dikes Railroad Embankment Sections

23 Draft – June 2013

Plates

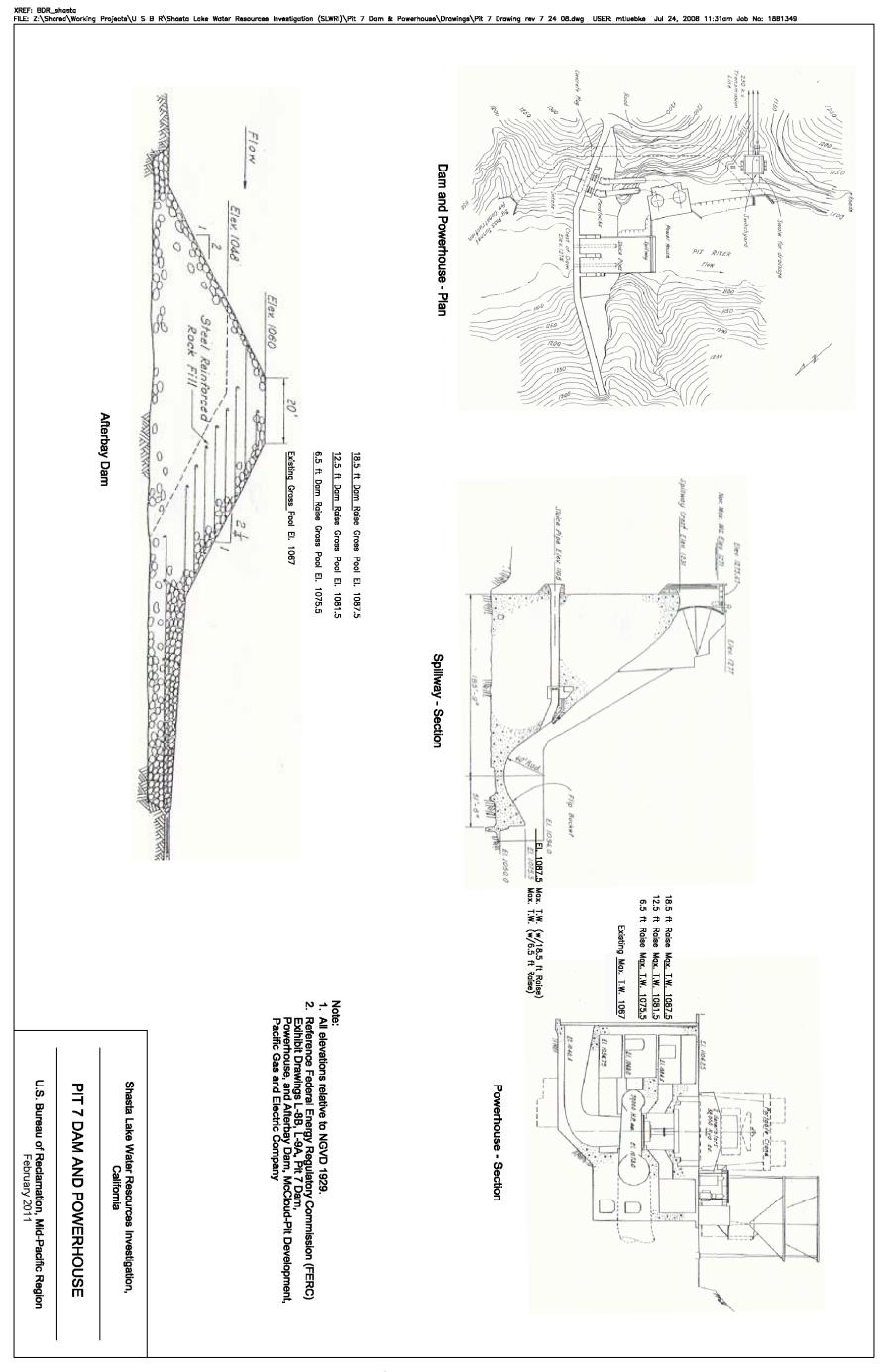


Plate 24. Pit 7 Dam and Powerhouse

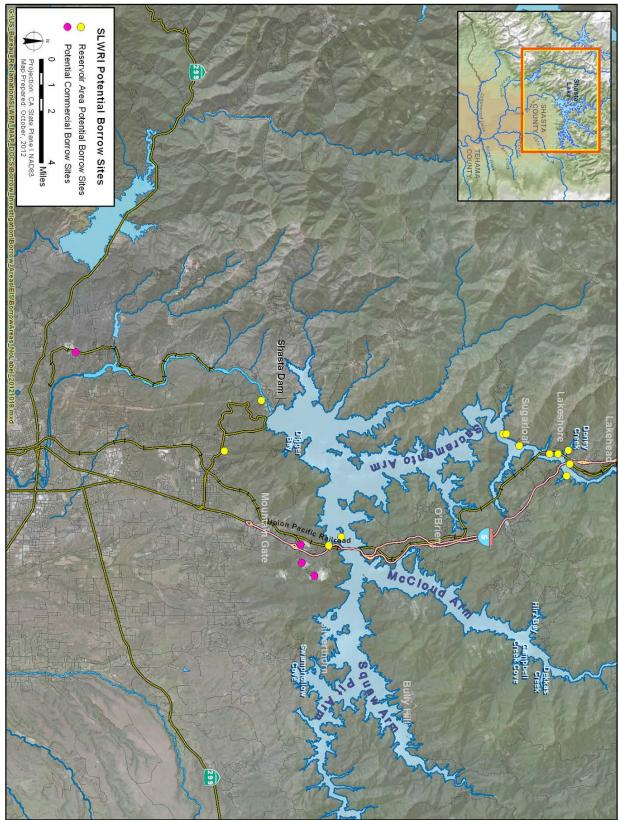


Plate 25. Potential Borrow Sites

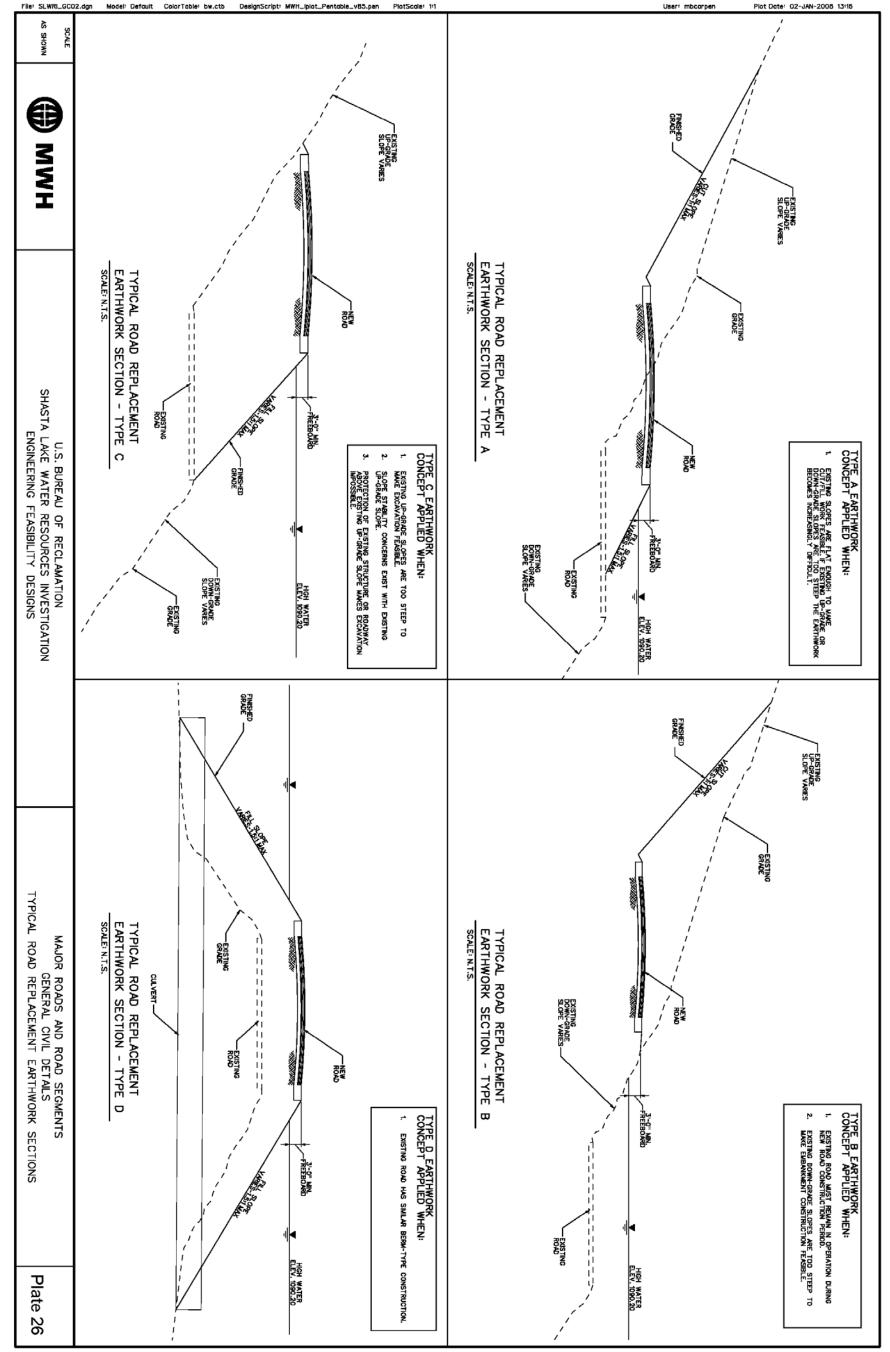
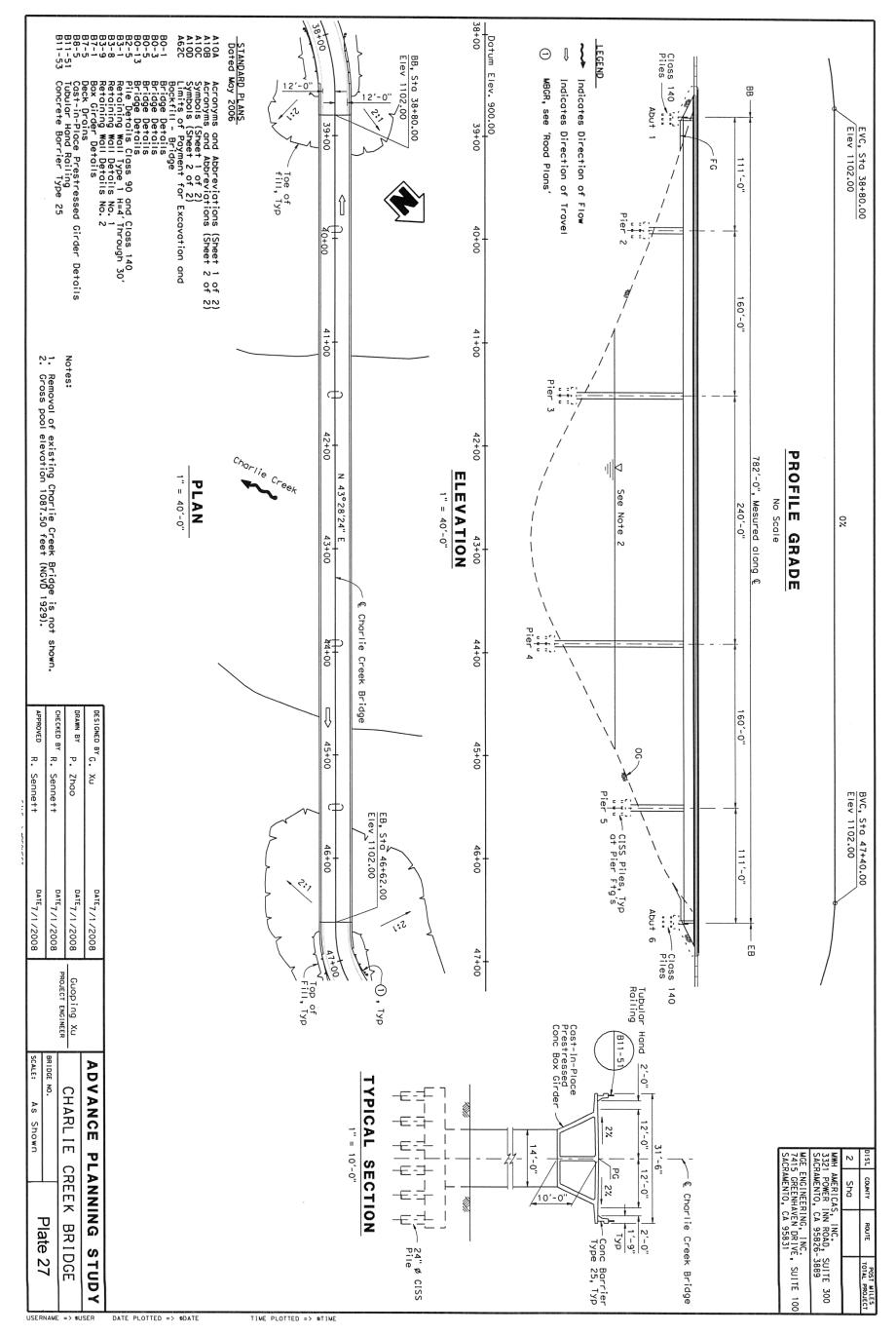



Plate 26. Typical Road Replacement Earthwork Section



## Plate 27. Charlie Creek Bridge – Elevation, Plan, and Section



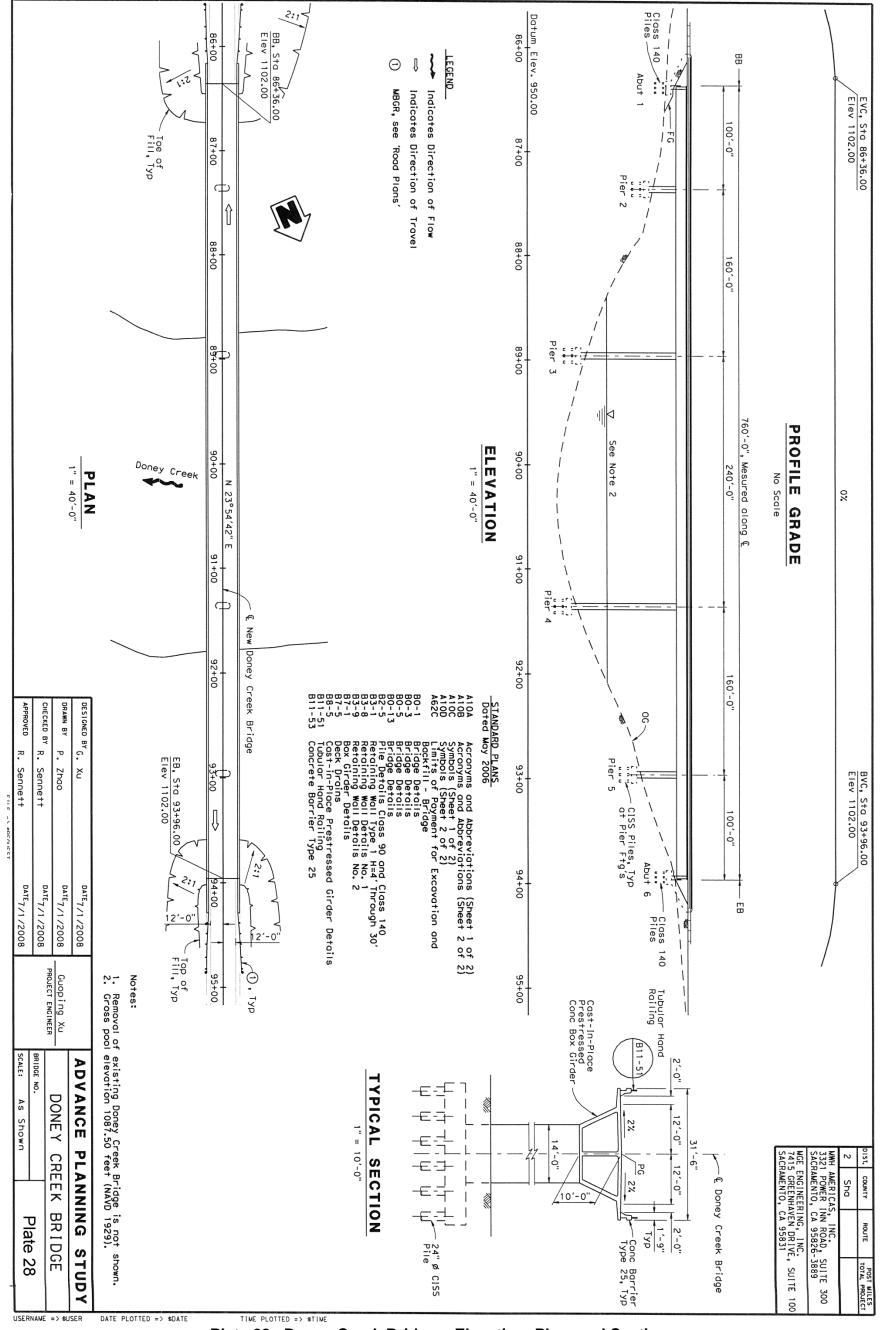


Plate 28. Doney Creek Bridge – Elevation, Plan, and Section