

Figures 1 – 4: Maps and Design Drawings of West Fork Black River Fish Barrier

Figure 1. Map depicting location of the West Fork Black River fish barrier.

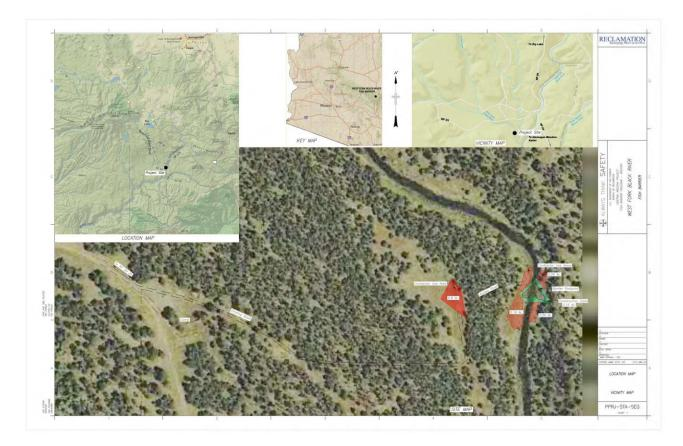


Figure 2. West Fork Black River fish barrier location and vicinity map.

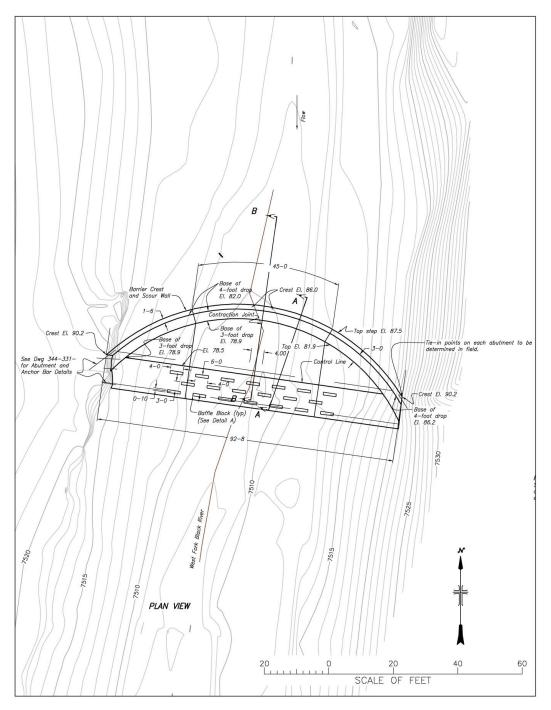


Figure 3. Plan view of West Fork Black River fish barrier.

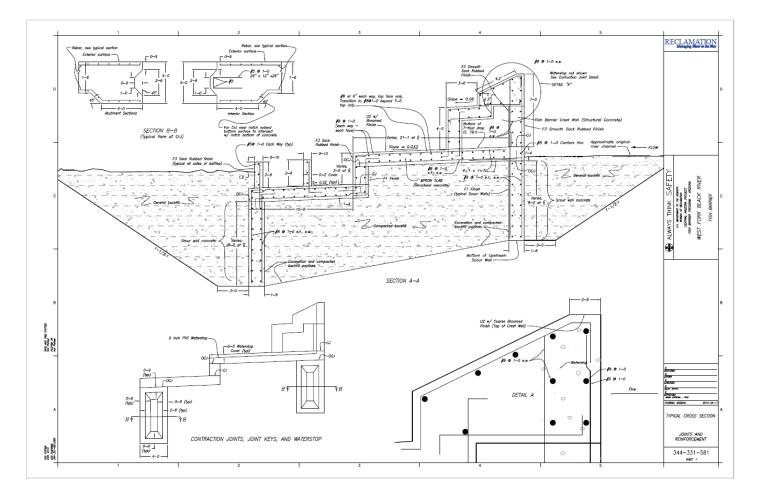


Figure 4. Cross-section view of West Fork Black River fish barrier.

Figures 5 – 6: Photos of West Fork Black River Fisher Barrier



Figure 5. West Fork Black River fish barrier.



Figure 6. West Fork Black River fish barrier.