Figures 1 – 7: Maps and Design Drawings of Bonita Creek Fish Barrier

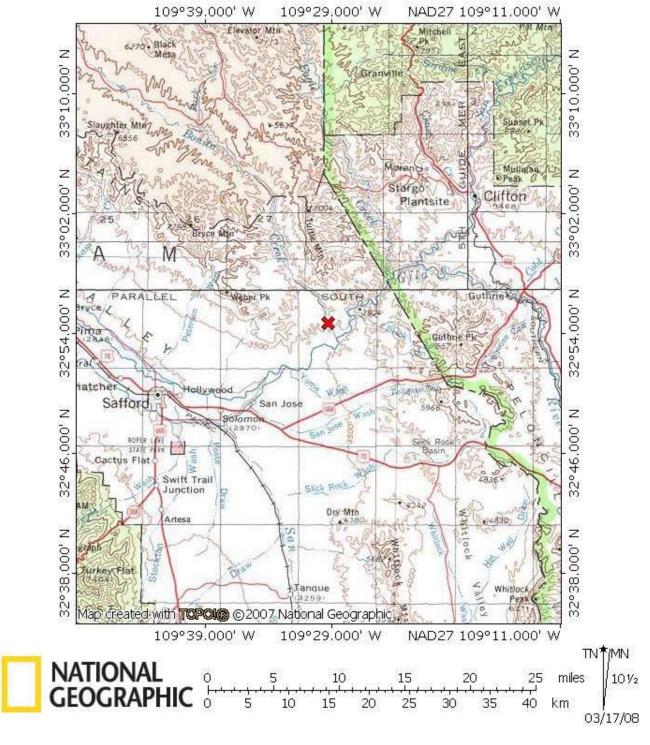


Figure 1. Map depicting location of the Bonita Creek fish barrier.

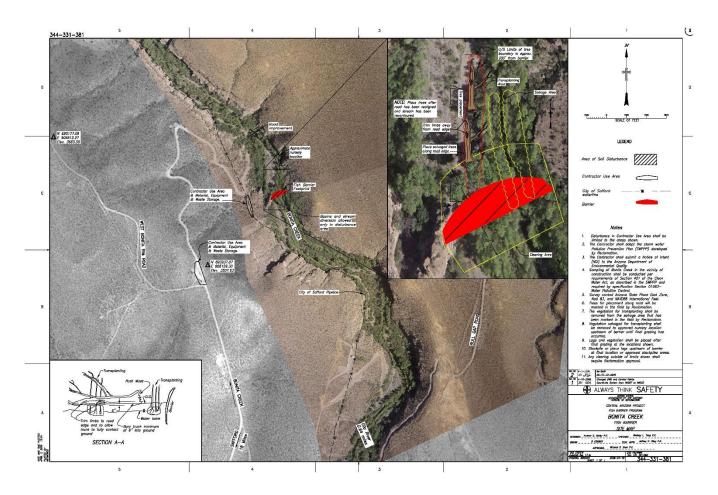


Figure 2. Site map of Bonita Creek fish barrier.

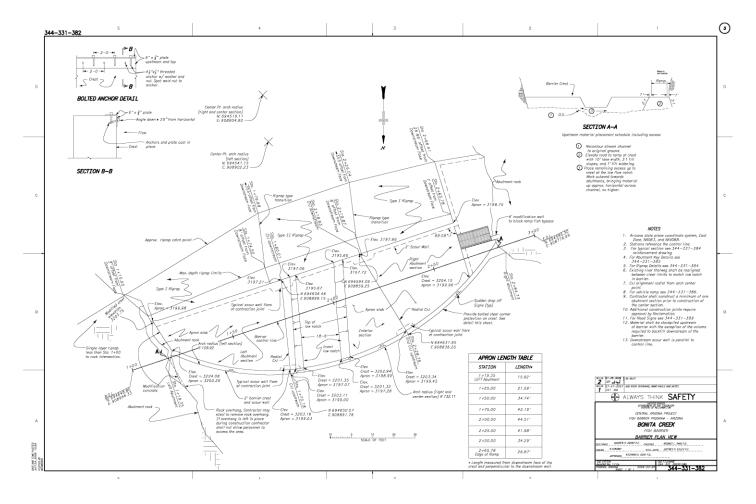


Figure 3. Bonita Creek fish barrier plan view.

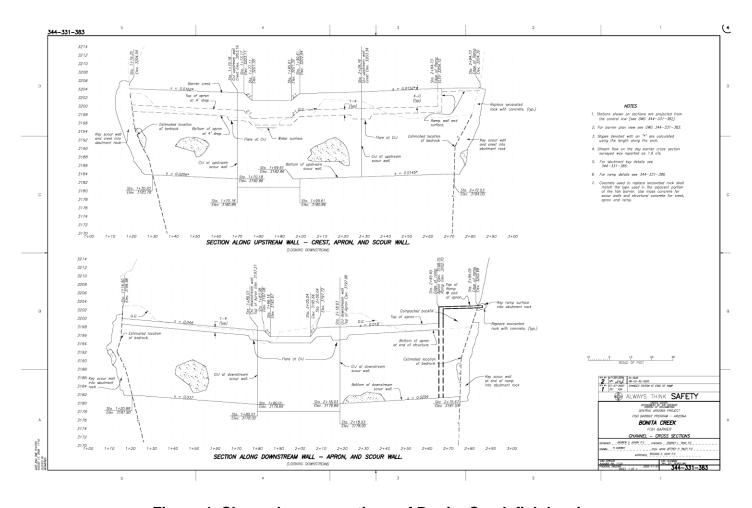


Figure 4. Channel cross-sections of Bonita Creek fish barrier.

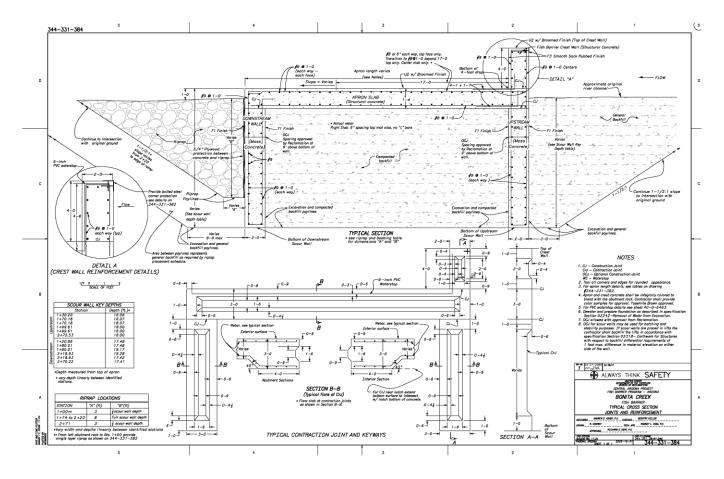


Figure 5. Typical cross-section joints and reinforcements on Bonita Creek fish barrier.

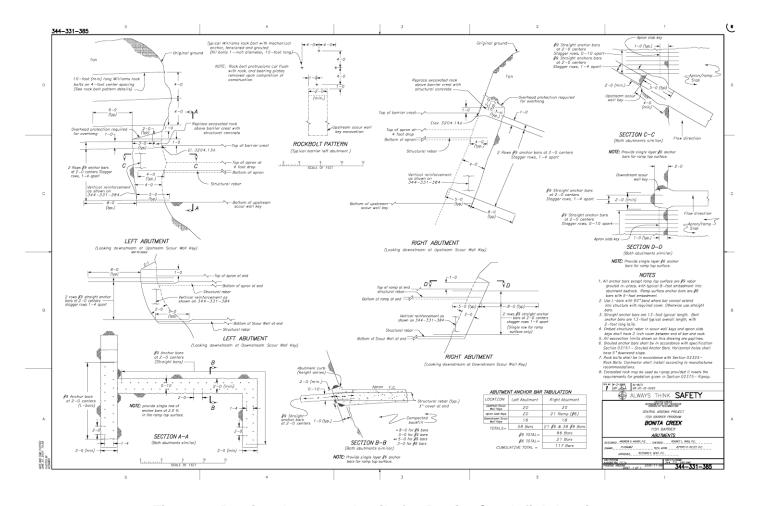


Figure 6. Barrier abutment details for Bonita Creek fish barrier.

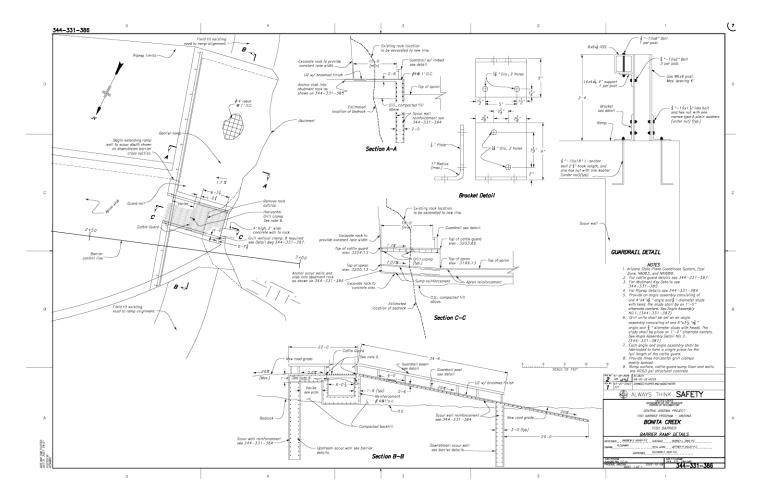


Figure 7. Bonita Creek fish barrier vehicle ramp details.

Figure 8 – 9: Photos of Bonita Creek Fish Barrier



Figure 8. Bonita Creek fish barrier shortly after completion in 2008.



Figure 9. Bonita Creek fish barrier circa 2013.